RICHLAND COUNTY

ADMINISTRATION AND FINANCE COMMITTEE

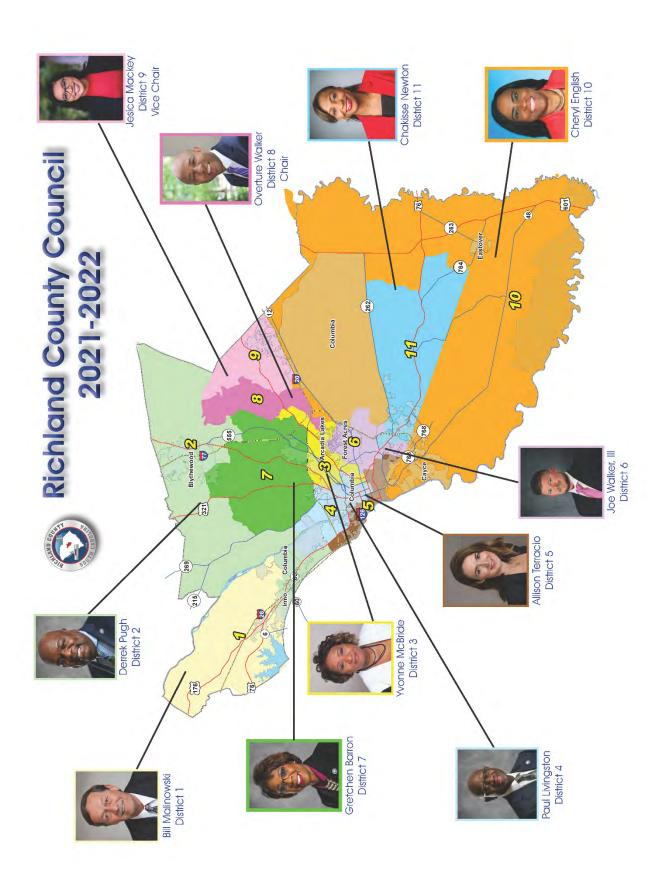
AGENDA



THURSDAY DECEMBER 15, 2022

6:00 PM

COUNCIL CHAMBERS





Richland County Administration and Finance Committee

AGENDA

December 15, 2022 - 6:00 PM 2020 Hampton Street, Columbia, SC 29204

| The Honorable |
|---------------------------|---------------------------|---------------------------|---------------------------|---------------------------|
| Bill Malinowski, Chair | Yvonne McBride | Paul Livingston | Joe Walker | Jesica Mackey |
| County Council District 1 | County Council District 3 | County Council District 4 | County Council District 6 | County Council District 9 |

1. CALL TO ORDER

The Honorable Bill Malinowski

2. APPROVAL OF MINUTES

The Honorable Bill Malinowski

a. November 17, 2022 [PAGES 6-15]

3. APPROVAL OF AGENDA

The Honorable Bill Malinowski

4. ITEMS FOR ACTION

The Honorable Bill Malinowski

- **a.** Conservation Commission Mill Creek Bridge Replacement [PAGES 16-184]
- **b.** Department of Public Works Road Maintenance Fund Revenue [PAGES 185-187]
- **c.** Animal Services Intergovernmental Agreement City of Forest Acres [PAGES 188-197]
- **d.** Animal Services Intergovernmental Agreement Town of Irmo [PAGES 198-204]
- e. Animal Services Intergovernmental Agreement Town of Eastover [PAGES 205-211]

5. <u>ITEMS PENDING ANALYSIS: NO ACTION REQUIRED</u>

The Honorable Bill Malinowski

a. Direct staff and legal to create a new IGA regarding the Alvin S. Glenn Detention Center Inmate Per Diem rate. Richland County is operating on fees that were implemented effective July 1, 2018 and but did not go

into effect until July 1, 2019 due to the 90 day notice requirement pursuant to the agreement. The agreement in effect at that time was to have the fee only increase \$10 per year until it reached 95% of the actual cost to the County. We are currently losing thousands of dollars per year the way this is being handled.

Richland County should not have taxpayers pay for outside entities who placed individuals in the County Detention Center, as that is the responsibility of the placing entity. Every entity who places an individual in the Alvin S. Glenn Detention Center should have an IGA with Richland County that reflects the current rate they will be paying as well as the fact rates are subject to change upward or downward on an annual basis. Those IGA's should also be worded as an annual agreement with up to so many extension years and the 90 day notice needs to be either reduced or more closely followed by staff. [MALINOWSKI - May 3, 2022]

**Staff continues its review and revision efforts of existing intergovernmental agreements and will provide recommendations to the Committee following their edits thereto.

b. Any agency receiving funds from Richland County must provide an accounting for those funds prior to a request for funds in the next fiscal year budget. REASON: Accountability is a must for taxpayer dollars [MALINOWSKI - June 7, 2022] [PAGES 212-226]

**Staff recognizes there is a wide range of reporting requirements based on the numerous programs the County offers. Additionally, the Community Impact Grant Committee will be considering new methodology and processes for awarding what has historically composed the discretionary grant and lump sum awards to organizations. As modifications as considered, the Committee may consider reporting processes and compliance as a part of their recommendations.

Staff recommends that this item be deferred and revisited for changes to the reports to become more consistent, streamlined, and standardized following recommendations from the Community Impact Grant Committee to the full Council in the spring of 2023.

6. ADJOURN

The Honorable Bill Malinowski



Special Accommodations and Interpreter Services Citizens may be present during any of the County's meetings. If requested, the agenda and backup materials will be made available in alternative formats to persons with a disability, as required by Section 202 of the Americans with Disabilities Act of 1990 (42 U.S.C. Sec. 12132), as amended and the federal rules and regulations adopted in implementation thereof. Any person who requires a disability-related modification or accommodation, including auxiliary aids or services, in order to participate in the public meeting may request such modification, accommodation, aid or service by contacting the Clerk of Council's office either in person at 2020 Hampton Street, Columbia, SC, by telephone at (803) 576-2061, or TDD at 803-576-2045 no later than 24 hours prior to the scheduled meeting.



Richland County Council Administration and Finance Committee Meeting MINUTES

November 17, 2022 – 6:00 PM Council Chambers 2020 Hampton Street, Columbia, SC 29204

COUNCIL MEMBERS PRESENT: Bill Malinowski, Chair; Yvonne McBride (via Zoom), Paul Livingston, Joe Walker (via zoom)

OTHERS PRESENT: Overture Walker, Allison Terracio, Anette Kirylo, Leonardo Brown, Tamar Black, Michelle Onley, Angela Weathersby, Jennifer Wladischkin, Kyle Holsclaw, Justin Landy, Michael Maloney, Chelsea Bennett, Patrick Wright, Dale Welch, Michael Byrd, Stacey Hamm, Bill Davis, Ashiya Myers, and Lori Thomas

1. <u>CALL TO ORDER</u> – Chairman Bill Malinowski called the meeting to order at approximately 6:00 PM and stated Councilwoman Mackey will not be in attendance due to family matters.

2. APPROVAL OF MINUTES

a. October 25, 2022 – Mr. Livingston moved to approve the minutes as distributed, seconded by Mr. J. Walker.

In Favor: Malinowski, McBride, Livingston, and J. Walker

Not Present: Mackey

The vote in favor was unanimous.

- 3. <u>ADOPTION OF AGENDA</u> Mr. Brown stated with the recent information related to the opioid grant opportunities, which would normally run through this committee, we are requesting Council's consideration due to the time constraints of the application process. He noted he wanted to notify the committee out of respect for the process and this committee.
 - Mr. J. Walker moved to adopt the agenda as published, seconded by Mr. Livingston.

In Favor: Malinowski, McBride, Livingston, and J. Walker

Not Present: Mackey

The vote in favor was unanimous.

4. ITEMS FOR ACTION

a. <u>Information Technology – Cybersecurity Modernization</u> – Mr. Brown stated staff requested approval to move forward with the process of acquiring the necessary services. The

funding was approved as part of the COVID-19 funding. In order to engage in the agreements associated with the expenditures of those funds, staff is requesting approval in the amount of \$4,190,000.

Mr. Livingston moved to forward this item to Council with a recommendation to approve spending \$4,190,000 of American Rescue Plan (ARPA) funds and to proceed with the below listed recommended items to increase cybersecurity protection at all Richland County facilities, seconded by Ms. McBride.

In Favor: Malinowski, McBride, Livingston, and J. Walker

Opposed: Mackey

Recommendation	ARP Funding	Recurring Cost	Goal
RCSD server hardware, software and switching equipment.	\$410,000 Purchase And Maintenance (5 years) Utilizing South Carolina State Contracts 4400027254 & 4400026926 with the company AHEAD	\$32,500 /year Added to budget in FY 2026	By implementing new email server hardware and software and new switching equipment RCSD will be addressing existing security vulnerabilities in their systems.
Replacement of older unsupported desktop phones	\$550,000 Utilizing South Carolina State Contract 4400030155 with the company NWN Carousel For 1420 new VOIP phones	N/A	Existing desktop phones are unsupported and present a security risk on the County network.
County wide replacement of unsupported and unsecure data switches and routers	\$1.1 Million Utilizing South Carolina State Contracts 4400030155 & 4400027869 with the companies CDWG and NWN Carousel	\$206,000/year Added to budget in FY 2026	A large number of data switches and routers County wide are obsolete and present a cyber- security vulnerability and must be replaced. These switches and routers provide the connections between all County computers and telephones in all County buildings.

	-		
Mobile wireless microphone and speaker system for the capability to host remote hybrid meetings during times of restricted travel or quarantine.	\$15,000 Working with PIO staff to determine ideal make and model of various equipment for this solution using South Carolina State Contract 4400026098 with the company Solutionz	N/A	This mobile wireless microphone and PA system would allow large groups like county council to effectively communicate in a collaborative manner safely and remotely.
Mobile multi camera conference system for the capability to host remote hybrid meetings during times of restricted travel or quarantine.	\$15,000 Working with PIO staff to determine ideal make and model of various equipment for this solution using South Carolina State Contract 4400026098 With the company Solutionz	N/A	This mobile multiple camera conference system would leverage the mobile wireless microphone system to add video collaboration for larger groups to effectively collaborate and communicate safely and remotely.
Secondary web application firewall, WAF, appliance to alleviate external access to County hosted websites	\$90,000 Hardware and software support for 5 years Utilizing South Carolina State Contract 4400027095 With the company Data Network Solutions	\$8000 /year Added to the budget in FY 2028	County websites are protected from denial of service attacks and other advanced malicious attacks by a single web application firewall. Installing a second unit to provide fail over fault tolerance would remedy this single point of failure.

Internet load balancing	\$30,000	\$5000/year	The County uses
appliance to provide	hardware and	Added to the	two Internet
seamless failover for	support for 3	budget in FY	Service Providers.
County websites and	years Utilizing	2026	One for citizens to
remote VPN connection for	South Carolina		access external
remote workers	State Contract		County websites
	4400026444 with		and for remote
	the company SHI		County users to
	International		gain secure access
			into the County network for work.
			The second
			Internet
			connection is for
			County employees
			to gain access to
			external Internet
			resources. There is
			currently no way
			to share or fail
			resources over
			between these two
			connections. A load balancer
			would provide
			failover between
			these two
			connections.
Increase computing power	\$330,000	\$60,000 /year	The County currently
and storage of the County's	hardware and	Added to the	uses two hyper
hyper converged server	support for 5 years	budget in FY 2028	converged server clusters to host
infrastructure to	Utilizing South		application servers,
accommodate new	Carolina State		database servers and
applications and improve	Contracts		file servers.
the effectiveness of County staff and citizens	4400027254 & 4400026926 with		Increasing the
Stail and Citizens	the company		processing power and availability of
	AHEAD		these clusters would
	ППЕПЬ		directly impact the
			speed, efficiency and
			fault tolerance of all of the County's
			computer
			applications.
New database server	\$100,000	N/A	The current
software for the County	software and	,	County financial
financial system to address	support for 5		system is using
security and encryption	years Utilizing		application and
issues due to aging	South Carolina		database software
equipment	State Contract		that is scheduled
	4400017751 with		for end of support
	the company SHI International		in October 2023. The current
	michilational		database software
			does not support
			encryption of
			critical and
			sensitive financial
			and personal data.
			This new database
			software would
			allow real time encryption of all

			data stored in the County financial system.
New fault tolerant virtual private network, VPN appliances to allow secure connectivity for remote County employees.	\$120,000 hardware and software support for 3 years Utilizing South Carolina State Contract 4400027869 with the company CDWG	\$36,000 /year Added to budget in FY 2026	The County current uses a single Cisco VPN appliance to allow remote County staff to securely connect to all County resources and complete their jobs over a standard Internet connection from afar. By implementing a fault tolerate pair of VPN devices the County would ensure continuous remote access connectivity for these staff members in the event of a software or hardware failure on the primary unit.
Upgrade virtualization hardware and software in the detention center and public works locations to enhance security and performance	\$130,000 hardware and software support 5 years Utilizing South Carolina State Contract 4400011358 With the company Dell Marketing	N/A	The virtualize hardware and software used in detention center and public works locations to host database servers, email servers, application and file services has been in place over 5 years. New hardware would provide enhanced security and resiliency at this locations.

	T		
Replace storage area network, SAN, equipment that was installed in 2014 and has reached the end of software and hardware support. Security updates are no longer being released for this obsolete equipment	\$800,000 hardware and software support 7 years Utilizing South Carolina State Contracts 4400027254 & 4400026926 with the company AHEAD	N/A	The County database servers, application servers, and file servers that provide County departments and staff storage access to critical files and information rely on SAN equipment that is vulnerable to security exploits and attacks. This equipment also presents a performance bottle neck when newer equipment accesses this network storage. The new equipment would provide faster, more secure storage of all County information stored there. This new equipment would also provide
			of data and real- time failover in a
			disaster recover
County website redesign and enhancement to allow citizens to securely access more County services remotely.	\$350,000 design, implementation and licensing	\$15,000/ year Added to FY 2026 for continued licensing and support	situation. The website redesign and enhancement would allow for increased citizen interaction and collaboration with County staff. Efficiency of staff communication with citizens would also be improved as well as security. This project was originally budgeted and funded as a CIP project for FY 2021- 2022 before funding was withdrawn.

The vote in favor was unanimous.

b. <u>Utilities Department – Shady Grove Pump Station Project Bid Award</u> – Mr. Brown stated staff recommends approval of awarding Republic Contracting for the Shady Grove Pump Station Project. He noted there was only one bid in the process. The South Carolina Rural Infrastructure Authority has approved it in this situation. This furthers our initiative to provide water in an area where it is needed. The total bid came in at \$800,000. The department will make up the difference between the \$500,000 grant.

Mr. Livingston moved to forward this item to Council with a recommendation to award the Shady Grove Pump Station Project to Republic Contracting, seconded by Ms. McBride.

Mr. Malinowski inquired if the completion of the contract is up to the contractor's expense after bidding on the project and if so why do we have a contingency of \$80,000?

Bill Davis, Utilities Director, responded a 10% contingency is standard language but is currently 25% with the volatile market. The 10% was what was allowed to be put in with the RIA grant. They estimate \$900,000 for the job and do have excess funds. In response to the contractor's responsibility, all contractors once they sign the contract would have to pay additional funds if they failed to do the job. The County would not pay them and would pay someone else to do the job.

In Favor: Malinowski, McBride, Livingston, and J. Walker

Not Present: Mackey

The vote in favor was unanimous.

c. <u>Finance Department – Travel Policy Updates</u> – Mr. Brown stated staff has reviewed the policy and recommends the changes to the new travel policy.

Mr. Livingston moved to forward to Council with a recommendation to update the Travel and Expense Reimbursement guidelines to a financial policy and update applicable procedures and financial amounts, seconded by Mr. J. Walker.

Mr. Malinowski inquired why the document references employees and department heads since department heads are also employees. Should it not just state employees?

Mr. Brown responded, for example, the Solicitor would not be addressed in the same way you would address an employee of the County Administrator. He would address him as an agency department head within Richland County.

Mr. Malinowski inquired about an employee being punished and not allowed to receive reimbursement of funds if a department head failed to submit the paperwork.

Mr. Brown responded the wording is "may" and not more definitive like "shall", so it allows for that opportunity.

Mr. Malinowski noted in one section states meals and lodging would be reimbursed and another section states it could be paid in advance. He inquired why they are not consistent.

Mr. Brown responded sometimes employees are unable to front the costs which would preclude them from attending. There are individuals who may have the means and do not mind booking their trips and paying their registration to expedite the process.

Mr. Malinowski requested adding resort areas to the chart for the meal allowance.

Mr. Brown responded resort areas would be paid at the out-of-state rate, but staff could certainly add it to the chart.

Mr. Malinowski inquired about getting Council's approval while on recess, noting that Council no longer recesses as it would be against state statute. He noted he did not know why they would have to come to Council for approval as the Administrator knows the budget and should be able to make that determination.

Mr. Brown responded they could change the language about recess. He noted, if an organization in the County is trying to utilize travel, but does not have funding, they would come to Council and request an expenditure increase.

Mr. Malinowski inquired about the 30-day window to turn in expenditures, which is in conflict with the 15 days previously discussed.

Ms. Lori Thomas, Assistant County Administrator, responded it was in reference to mileage accumulated during the month. Instead of submitting mileage on a daily basis, they accept mileage reimbursement forms once a month. The forms have to be turned in 5 days before the end of the month. After returning from business travel, the employee/department head has 30 days to submit their expenses.

Ms. McBride inquired if employees being reimbursed in a timely manner is addressed.

Ms. Thomas responded there is an Accounts Payable policy that addresses this. If the expense report is turned in by Friday morning, they are reimbursed the following Wednesday. The exceptions would be some holidays.

Mr. Malinowski inquired if the days are referring to the calendar or working days.

Ms. Thomas responded that 30 days are calendar days, but we can update the policy to specify calendar and/or working.

Ms. McBride inquired if we are following the Federal guidelines.

Ms. Thomas responded the County's policy is patterned after the GSA Schedule.

In Favor: Malinowski, McBride, Livingston and J. Walker

Not Present: Mackey

The vote in favor was unanimous.

- d. Richland County Sheriff's Department Accreditation Manager Mr. Livingston moved to forward to Council with a recommendation to approve the Richland County Sheriff's Department Accreditation grant, seconded by Mr. J. Walker. The grant will provide salary and fringe benefits for an Accreditation Manager. The person will initiate and oversee the law enforcement agency accreditation process for the Richland County Sheriff's Department. Funds will also be provided for the initial and continuing accreditation fees for the South Carolina Law Enforcement Accreditation agency.
 - Ms. McBride stated, for clarification, we cannot budget for two years out.

Mr. Malinowski stated the Sheriff is trying to let us know the particular position they are trying to fill would be based on a two-year grant. After those two years, the Sheriff will request to continue the position through the normal budget process. He noted this is a State mandate.

Deputy Chief Polis stated recently the State passed a law that stated all South Carolina law enforcement agencies are required to be accredited. Failure to comply risks the Sheriff's Department losing their state certification and they would be unable to enforce the laws.

In Favor: Malinowski, McBride, Livingston, and J. Walker

Not Present: Mackey

The vote in favor was unanimous.

e. County Partnership with Gateway to the Army Association Centennial Park Project – Mr.

Brown noted the Gateway to the Army Association is requesting approval for Richland
County to serve as the primary applicant and fiscal agent for a \$650,000 grant request to
the South Carolina Department of Veteran Affairs to complete the Centennial Park Project at
Fort Jackson. The entity is required to have a fiscal agent in order to receive the funds.

Mr. Livingston moved to forward to Council with a recommendation to approve the Gateway to the Army Association's request to serve as the primary applicant and fiscal agent for its \$650,000 grant request to the SC Department of Veterans Affairs to complete the Centennial Park Project located at Fort Jackson Seconded by Ms. McBride.

Mr. Malinowski inquired if there will be an IGA.

Mr. Brown responded there will have to be some form of agreement, but he would have to come back with the particular form.

Ms. Malinowski inquired if the County has the capacity to do this without having a negative impact on the County.

Mr. Brown responded he did not foresee the County having to put staff on this project other than in a de minimis way, which is relative to the funding we will potentially receive as a pass-through.

Ms. McBride inquired if there is any liability to the County.

Mr. Wright responded there are not any liabilities as it is a pass-through to the County. He not it would be appropriate to have an IGA to outline everyone's responsibilities.

Mr. Malinowski inquired if we could amend the staff's recommendation and request an IGA.

Mr. Brown responded in the affirmative.

In Favor: Malinowski, McBride, Livingston and J. Walker

Not Present: Mackey

The vote in favor was unanimous.

5. ITEMS PENDING ANALYSIS: NO ACTION REQUIRED

a. Direct the County Administrator to create a new IGA regarding the Alvin S. Glenn Detention Center Inmate Per Diem rate. Richland County is operating on fees that were implemented effective July 1, 2018 and but did not go into effect until July 1, 2019 due to the 90 day notice requirement pursuant to the agreement. The agreement in effect at that time was to have the fee only increase \$10 per year until it reached 95% of the actual cost to the County. We are currently losing thousands of dollars per year the way this is being handled.

Richland County should not have taxpayers pay for outside entities who placed individuals in the County Detention Center, as that is the responsibility of the placing entity. Every entity who places an individual in the Alvin S. Glenn Detention Center should have an IGA with Richland County that reflects the current rate they will be paying as well as the fact rates are subject to change upward or downward on an annual basis. Those IGA's should also be worded as an annual agreement with up to so many extension years and the 90-day notice needs to be either reduced or more closely followed by staff. [MALINOWSKI - May 3, 2022] – No action was taken.

- b. Any agency receiving funds from Richland County must provide an accounting for those funds prior to a request for funds in the next fiscal year budget. REASON: Accountability is a must for taxpayer dollars [MALINOWSKI June 7, 2022] No action was taken.
- 6. **ADJOURNMENT** Mr. Livingston moved to adjourn the meeting, seconded by Mr. J. Walker.

In Favor: Malinowski, McBride, Livingston, and J. Walker

Not Present: Mackey

The vote in favor was unanimous.

The meeting adjourned at approximately 6:36 PM.

Administration and Finance Committee November 17, 2022

RICHLAND COUNTY ADMINISTRATION

2020 Hampton Street, Suite 4069 Columbia, SC 29204 803-576-2050



Agenda Briefing

Prepared by:	Quinton Ep	ps	Title	: 1	Divisior	Manager
Department:	Community	/ Planning & Development	Divis	sion:	Cons	ervation
Date Prepared:	November	10, 2022	Mee	ting	Date:	November 17, 2022
Legal Review	Patrick Wri	ght via email		Da	ate:	November 15, 2022
Budget Review	Abhijit Des	hpande via email		Da	ate:	November 28, 2022
Finance Review	Stacey Ham	nm via email		Da	ate:	November 28, 2022
Approved for consider	ration:	Assistant County Administr	ator	Aric	A Jense	en, AICP
Meeting/Committee	Administ	tration & Finance			•	_
Subject	Mill Cree	ek Property Bridge Replacem	ent Pr	oject	Fundin	g

RECOMMENDED/REQUESTED ACTION:

The Richland County Conservation Commission (RCCC) and staff request the Committee approve a budget amendment to move \$700,000 from the RCCC Special Reserve Fund Balance to the Conservation Division FY22-23 Operating Budget for the replacement of a damaged bridge on the Mill Creek property.

Request for Council	Reconsideration: X Yes
---------------------	------------------------

FIDUCIARY:

Are funds allocated in the department's current fiscal year budget?		Yes	No
If not, is a budget amendment necessary?	\boxtimes	Yes	No

ADDITIONAL FISCAL/BUDGETARY MATTERS TO CONSIDER:

The \$700,000 available in the RCCC Special Reserve Fund Balance was approved by the RCCC at its October 17, 2022 meeting, but it may not be needed in its entirety pending the outcome of grant applications. The FY22-23 Council approved budget will need to be amended to transfer these funds from the RCCC Special Reserve Fund to the FY22-23 Conservation Division Operating Budget.

Applicable department/grant key and object codes: 1209000000-498000 (Special Reserve Fund) 1209451000-526500 (Professional Services)

OFFICE OF PROCUREMENT & CONTRACTING FEEDBACK:

Not applicable.

COUNTY ATTORNEY'S OFFICE FEEDBACK/POSSIBLE AREA(S) OF LEGAL EXPOSURE:

There are no legal concerns regarding this matter.

REGULATORY COMPLIANCE:

None applicable.

MOTION OF ORIGIN:

There is no associated Council motion of origin.

Council Member	
Meeting	
Date	

STRATEGIC & GENERATIVE DISCUSSION:

The RCCC was created in 1998 by the Richland County Council and is charged with promoting the protection of the County's natural, historical, and cultural resources and promoting nature-based recreation and eco- and heritage tourism. One of the county-owned conservation properties RCCC manages is an approximately 2,500-acre tract of land along the Congaree River known as Mill Creek, which is accessed from Old Bluff Road. Flooding in early February 2020 damaged a wooden bridge on the Mill Creek property, and RCCC seeks to replace it. The existing damaged bridge is approximately 70 ft. long by 15 ft. wide and provides access between the upper and lower tracts of the Mill Creek property. Currently, the property is not open to the public due in part to the failed bridge.

Staff and the RCCC request approval for a budget amendment to move \$700,000 from the RCCC Special Reserve Fund Balance to the Conservation Division FY22-23 Operating Budget to replace the bridge. The request comes mid-year because the design and approval process required only half of the estimated time to complete. County Council approved the project design bid at its June 8, 2021 Special Called Meeting with the understanding that it would take approximately 24 months for the work to be completed and approved; however, the design was completed and approved in August 2022.

Due to the expedited design phase, the RCCC approved moving forward with the project using the Special Reserve Fund at its October 17, 2022 meeting. Conservation staff and the RCCC were informed that one of the CDBG grant programs administered by the County could potentially fund up to 75% of the project cost. However, the funds must be expended by September 30, 2023 which necessitates a mid-year budget amendment.

ADDITIONAL COMMENTS FOR CONSIDERATION:

Due to the size and scope of the project, selection of the construction vendor must be accomplished through the County's procurement process. If this item is deferred or otherwise not approved at this meeting, it will likely result in the project not being eligible for the CDBG funding due to the reduced meeting schedules in December and January.


ATTACHMENTS:

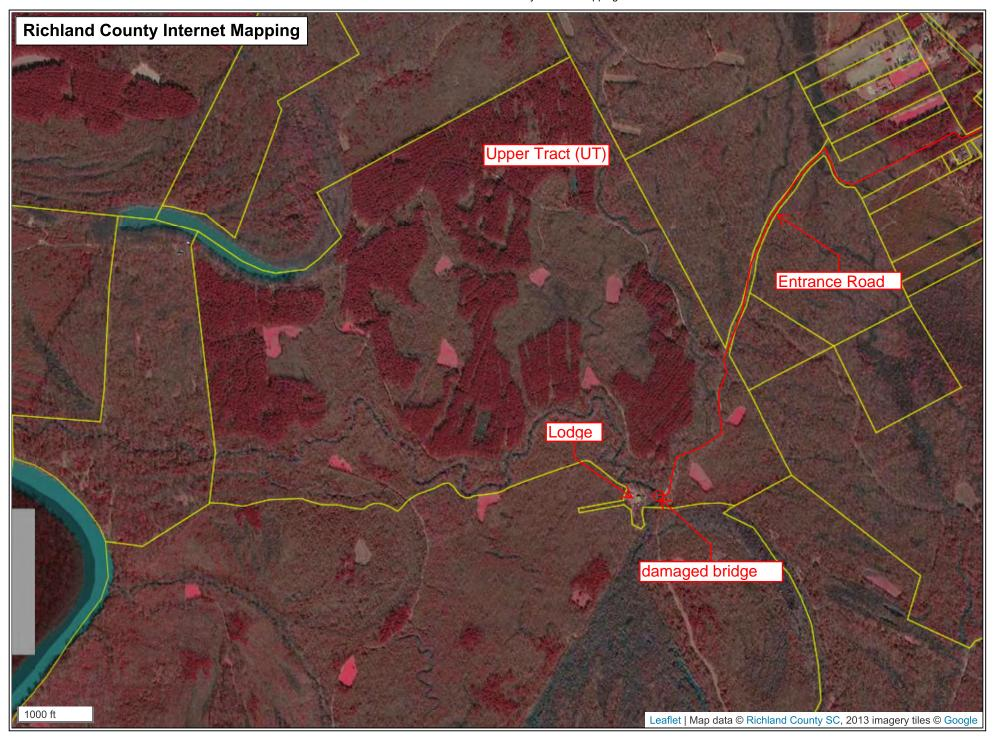
- 1. Parcel Location Map
- 2. Bridge replacement location map
- 3. Project Budget and Estimates
- 4. Design Plans Bridge Replacement
- 5. Environmental Permitting information

Attachment 1



June 12, 2020





Friday, September 9, 2022 10:45 AM Kevin Gantt <kevin.gantt@carolina-tea.com>

Quinton Epps Cost Estimate

CAUTION: This email originated from outside of the organization. Do not click links or open attachments unless you recognize the sender and know the content is safe.

Good morning Quinton,

in line with what we had previously discussed I got a contractor to review the plans and give us an estimate considering the location and the current market. I was very surprised to receive numbers that were

figure of \$30,000 for grading the roadway, that will push you close to \$700,000 as a budget for the project. The estimate that we provided this spring was \$528,000. His estimate (not including the grading for the approaches) was \$650,000. If you add in a conservative

can do and are challenged to find the labor they need to do it. Please give me a call when you get this email to discuss in more detail. Our concern is the variability in the market now, as contractors have more work than they

20 of 226

hearing from you at you earliest convenience I also wanted to ask about the last invoice we submitted in late May. If you need anything additional to process that please let me know. I look forward to

Thanks,

Kevin L. Gantt, PE, CPM



Columbia, SC 29201 (864) 376-6397 1201 Main Street, Suite 1850

kevin.gantt@Carolina-TEA.com

	Assoc., PC	Engineers &	Leansportation	CAROLINA
			Subject:	Project:
Checked by:	S. Kounbandith	Prepared By:	Bridge Estimated (Dirt Road Over Mill Creek
	3/7/2022	Date:	Bridge Estimated Quantities and Construction Cost Estimate	ll Creek
	CPS21075	Project ID:	ction Cost Estimate	
	1	Sheet:		

	STINIA	Project:	Dirt Road Over Mill Creek	Creek					
	Funsportation	Subject:	Bridge Estimated Quantities and Construction Cost Estimate	uantities and Const	ruction Cost Est	imate			
H.	Engineers &		Prepared By:	Date:	Proj	Project ID:		Sheet:	rī'
1	Assoc., PC		S. Kounbandith	3/7/2022	CPS	CPS21075			1
			Checked by:						
Estimated Qua	Estimated Quantities and Construction Cost	tion Cost							
ITEM NO.	BID ITEM			UNIT	QUANTITY	_	UNIT COST	_	TOTAL COST
1031000	MOBILIZATION			2	NEC	S	40,000.00	S	40,000.00
2011000	CLEARING & GRUB	CLEARING & GRUBBING WITHIN RIGHT OF WAY	OF WAY	Ŋ	NEC	s	10,000.00	\$	10,000.00
2028100	REMOVAL & DISPO	REMOVAL & DISPOSAL OF EXISTING BRIDGE	DGE	rs	NEC	43	50,000.00	ş	50,000.00
2031200	SITE EXCAVATION			ر کا	NEC	45	10,000.00	\$	10,000.00
3050106	GRADED AGGREGA	GRADED AGGREGATE BASE COURSE (6" UNIFORM)	UNIFORM)	SY	260	\$	15.00	s	3,900.00
6510105	FLAT SHEET, TYPE I	FLAT SHEET, TYPE III, FIXED SZ. & MSG. SIGN	SIGN	SF	12	ş	40.00	÷	480.00
6531210	U-SECTION POST FO	U-SECTION POST FOR SIGN SUPPORTS-3P	SP	F	260	s	10.00	\$	2,600.00
/U11400	CONCRETE FOR STR	CONCRETE FOR STRUCTURES - CLASS 4000	100	Ω	25.2	S	2,000.00	ts.	50,400.00
7031200	REINFORCING STEE	REINFORCING STEEL FOR STRUCTURES (BRIDGE)	BRIDGE)	LBS	4596	÷	2.00	Ş	9,192.00
	3'-0" x 3'-3" BOX BEAM	AM		-	600	\$	300.00	\$	180,000.00
7054000	CONCRETE BRIDGE	CONCRETE BRIDGE BARRIER PARAPET (3'-6")	3'-6")	LF	200	Ş	100.00	s	20,000.00
7110010	PILE DRIVING SET UP	JP		EA	00	Ş	2,500.00	S	20,000.00
7111520	REINF. STEEL PILE TIPS (HP 12X53)	IPS (HP 12X53)		EA	80	\$	200.00	Ş	1,600.00
7112140	STEEL H-BEARING PILING (HP 12 x 53)	ILING (HP 12 x 53)		듀	560	Ş	45.00	÷	25,200.00
7243100	ELASTOMERIC BEARING	RING		EA	12	÷	200.00	S	2,400.00
8041020	RIP-RAP (CLASS B)			TON	31	÷	60.00	\$	1,860.00
8100100	PERMANENT COVER	æ		AC	0.1	Ş	1,500.00	÷	150.00
8131000	SODDING			MSY	0.52	s	15,000.00	S	7,800.00
8152007	SEDIMENT TUBES FOR DITCH CHECKS	OR DITCH CHECKS		Fi	100	45	10.00	\$	1,000.00
8153000	SILT FENCE			F	550	ş	5.00	s	2,750.00
8153090	REPLACE/REPAIR SILT FENCE	LT FENCE		F	55	4S	3.00	s	165.00
8154050	REMOVAL OF SILT I	REMOVAL OF SILT RETAINED BY SILT FENCE	NCE	F	138	\$	5.00	S	690.00
								r.	

Grand Total 528,224.40 20% Contingency

440,187.00 88,037.40

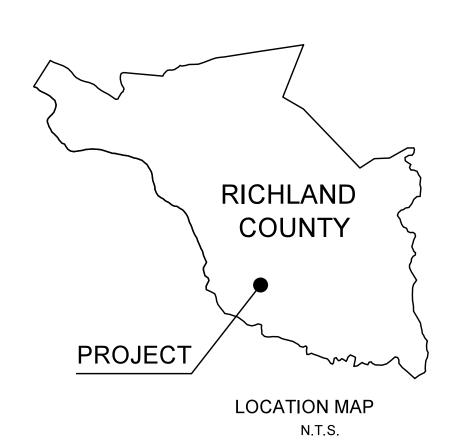
TOTAL COST

21 of 226

INDEX OF SHEETS

	1110 11 01 01 11 11	<u> </u>	
SHEET NO.	DESCRIPTION	SH	IEET
1	TITLE SHEET		1
2	QUANTITY SHEET		1
3	TYPICAL SECTION SHEET		1
5	GENERAL NOTES SHEET		1
5A	REFERENCE DATA SHEET		1
6 - 6A	PLAN AND PROFILE SHEETS		2
X1 – X3	CROSS SECTIONS		3
		TOTAL SHEETS	10





100'-0" x 18'-0" CONCRETE BRIDGE

FROM STA. 105+00.00 TO STA. 106+00.00

NPDES PERMIT INFORMATION

Approximate Location of Roadway is

33°49'59"N

Hydraulic and NPDES Design provided by:

BRIDGE REPLACEMENT OVER MILL CREEK

STA. 104+10.00 TO STA. 106+38.65 (ROAD 1)

3 DAYS BEFORE DIGGING IN SOUTH CAROLINA

CALL 811

SOUTH CAROLINA 811 (SC811) WWW.SC811.COM ALL UTILITIES MAY NOT BE A MEMBER OF SC811

> RAILROAD INVOLVEMENT? YES (NO)

LAYOUT _{N.T.S}

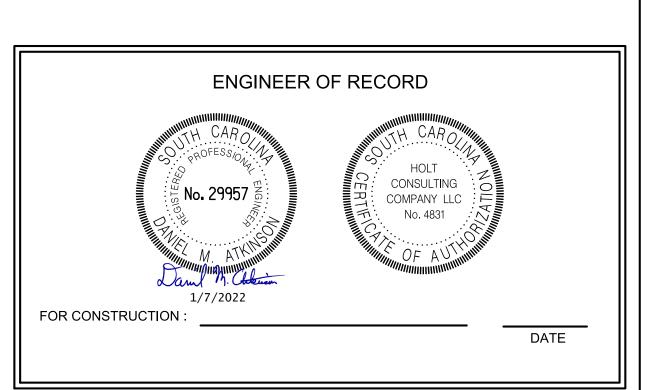
RICHLAND COUNTY MAP

	ROAD 1	ROAD 2	TOTAL (MILES)
NET LENGTH OF ROADWAY	0.024	0.013	0.037
NET LENGTH OF BRIDGES	0.019	_	0.019
NET LENGTH OF PROJECT	0.043	0.013	0.056
LENGTH OF EXCEPTIONS	_	_	_
GROSS LENGTH OF PROJECT	0.043	0.013	0.056

EQUALITIES IN STATIONING: NONE

NOTE: EXCEPT AS MAY OTHERWISE BE SPECIFIED ON THE PLANS OR IN THE SPECIAL PROVISIONS, ALL MATERIALS AND WORKMANSHIP ON THIS PROJECT SHALL CONFORM TO THE SOUTH CAROLINA DEPARTMENT OF TRANSPORTATION STANDARD SPECIFICATIONS FOR HIGHWAY CONSTRUCTION (2007 EDITION) AND THE STANDARD DRAWINGS FOR ROAD CONSTRUCTION IN EFFECT AT THE RELEASE OF THE FINAL RFP.






SCENT SUMMARY OF ESTIMATED QUANTITIES - CONSTRUCTION PLANS REVIEW | FED. RD. | STATE | COUNTY | PROJECT ID | NO. | STATE | COUNTY | PROJECT ID | NO. | STATE | COUNTY | PROJECT ID | NO. | STATE | COUNTY | PROJECT ID | NO. | STATE | COUNTY | PROJECT ID | NO. | STATE | COUNTY | PROJECT ID | NO. | STATE | COUNTY | PROJECT ID | NO. | STATE | COUNTY | PROJECT ID | NO. | STATE | COUNTY | PROJECT ID | NO. | STATE | COUNTY | PROJECT ID | NO. | STATE | COUNTY | PROJECT ID | NO. | STATE | COUNTY | PROJECT ID | NO. | STATE | COUNTY | PROJECT ID | NO. | STATE | COUNTY | PROJECT ID | NO. | STATE | COUNTY | PROJECT ID | NO. | STATE | COUNTY | PROJECT ID | NO. | STATE | COUNTY | PROJECT ID | NO. | STATE | COUNTY | PROJECT ID | NO. | STATE | COUNTY | PROJECT ID | NO. | STATE | COUNTY | PROJECT ID | NO. | STATE | COUNTY | PROJECT ID | NO. | STATE | COUNTY | PROJECT ID | NO. | STATE | COUNTY | PROJECT ID | NO. | STATE | COUNTY | PROJECT ID | NO. | STATE | COUNTY | PROJECT ID | NO. | STATE | COUNTY | PROJECT ID | NO. | STATE | COUNTY | PROJECT ID | NO. | STATE | COUNTY | PROJECT ID | NO. | STATE | COUNTY | PROJECT ID | NO. | STATE | COUNTY | PROJECT ID | NO. | STATE | COUNTY | PROJECT ID | NO. | STATE | COUNTY | PROJECT ID | NO. | STATE | COUNTY | PROJECT ID | NO. | STATE | COUNTY | PROJECT ID | NO. | STATE | COUNTY | PROJECT ID | NO. | STATE | COUNTY | PROJECT ID | NO. | STATE | COUNTY | PROJECT ID | NO. | STATE | COUNTY | PROJECT ID | NO. | STATE | COUNTY | PROJECT ID | NO. | STATE | COUNTY | PROJECT ID | NO. | STATE | COUNTY | PROJECT ID | NO. | STATE | COUNTY | PROJECT ID | NO. | STATE | COUNTY | PROJECT ID | NO. | STATE | COUNTY | PROJECT ID | NO. | STATE | COUNTY | PROJECT ID | NO. | STATE | COUNTY | PROJECT ID | NO. | STATE | COUNTY | PROJECT ID | NO. | STATE | COUNTY | PROJECT ID | NO. | STATE | COUNTY | PROJECT ID | NO. | STATE | COUNTY | PROJECT ID | NO. | STATE | COUNTY | PROJECT ID | NO. | STATE | COUNTY | PROJECT ID | NO. | STATE | COUNTY | PROJECT ID | NO. | STATE | COUNTY | PROJECT ID | NO. | STATE | COUNTY | PROJE

ITEM NO.	PAY ITEM	COMPUTED QUANTITY	INCIDENTAL QUANTITY	PAY UNIT
1031000	MOBILIZATION	1.000		LS
2011000	CLEARING & GRUBBING WITHIN RIGHT OF WAY	1.000		LS
2031200	SITE EXCAVATION	1.000		LS
3050106	GRADED AGGREGATE BASE COURSE (6" UNIFORM)	260.000		SY
6510105	FLAT SHEET, TYPE III, FIXED SZ. & MSG. SIGN	12.000		SF
6531210	U-SECTION POST FOR SIGN SUPPORTS - 3P	52.000		LF
8041020	RIP-RAP (CLASS B)	82.000		TON
8048210	GEOTEXTILE FOR EROSION CONTROL UNDER RIPRAP(CLASS 2)TYPE C	138.000		SY
8100100	PERMANENT COVER	0.100		AC
8131000	SODDING	0.520		MSY
8152007	SEDIMENT TUBES FOR DITCH CHECKS	20.000		LF
8153000	SILT FENCE	550.000		LF
8153090	REPLACE/REPAIR SILT FENCE	55.000		LF
8154050	REMOVAL OF SILT RETAINED BY SILT FENCE	138.000	+	LF
_				

ITEM NO.	PAY ITEM	COMPUTED QUANTITY	INCIDENTAL QUANTITY	PAY UNIT
				+
				+
		1	1	1
		1	1	
		1		
		1	1	





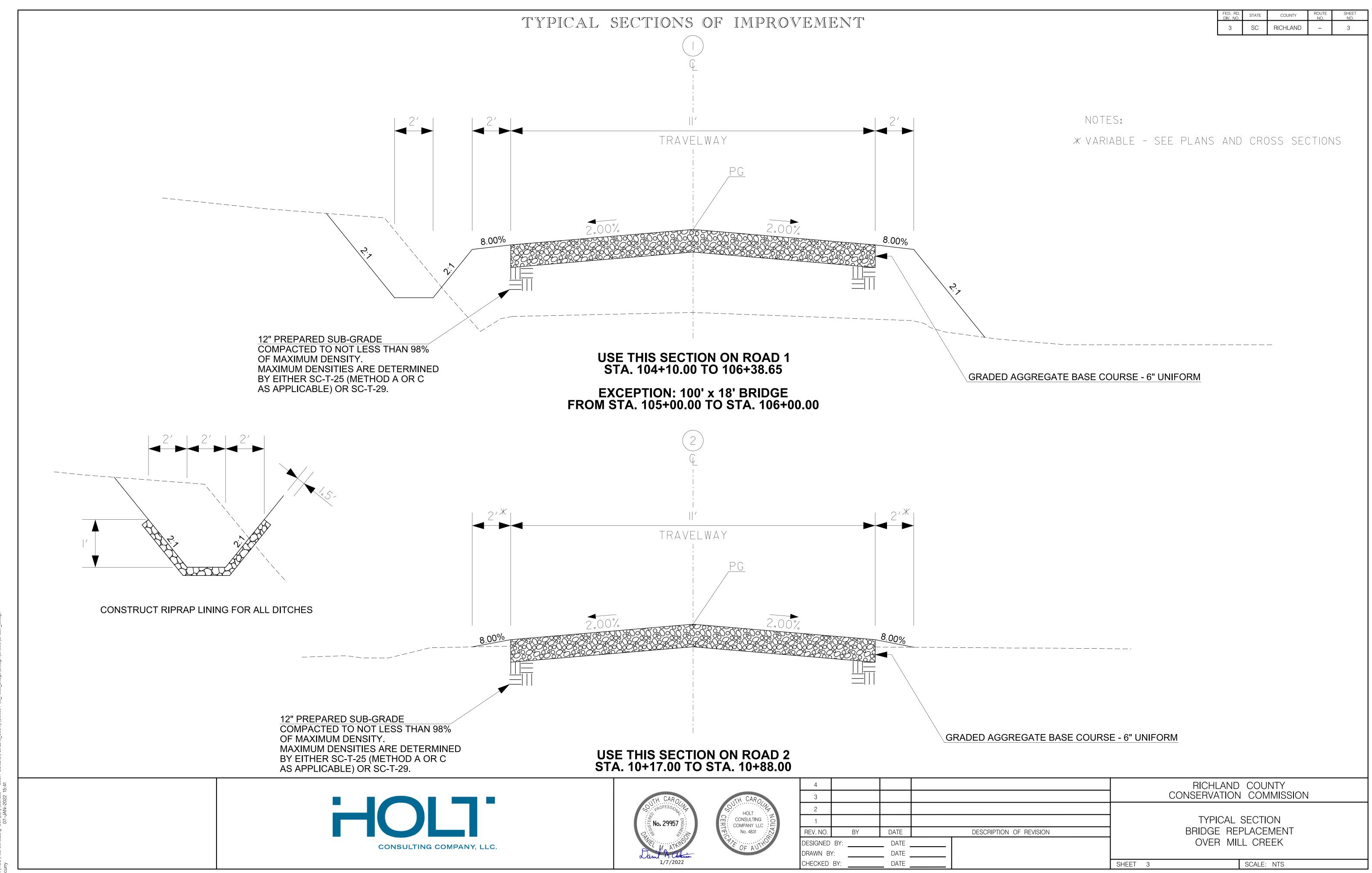


4						
3						
2						
1						
REV. NO.	B	/	DATE	DESCRIPTION OF REVISION		
DESIGNED	BY:		DATE			
DRAWN B	Y:		_ DATE _			
CHECKED	BY:		DATE		SHEET	2

RICHLAND COUNTY CONSERVATION COMMISSION

> QUANTITY SHEET BRIDGE REPLACEMENT OVER MILL CREEK

> > SCALE: NTS



GENERAL CONSTRUCTION NOTES

- THIS PROJECT WILL CONSIST OF THE GRADING, DRAINAGE AND CONSTRUCTION OF APPROXIMATELY 140 LF OF ROADWAY, LOCATED IN RICHLAND COUNTY, SOUTH CAROLINA.
- HORIZONTAL AND VERTICAL SURVEYS WERE PERFORMED BY SEPI, INC. AND ARE BASED ON NAD 83 STATE PLANE COORDINATES AND NAVD 88 ELEVATIONS SHOWN AT CONTROL POINTS AND BENCHMARKS ON THE PLANS.
- CLEARING & GRUBBING OPERATIONS WILL BE PERFORMED ONLY IN THE IMMEDIATE AREA NECESSARY FOR THE CONSTRUCTION OF THE ROADWAY AND ALL WORK ASSOCIATED WITH THE PROJECT.
- DISTURBED AREAS WILL BE RE-SEEDED AS SOON AS POSSIBLE FOLLOWING COMPLETION OF CONSTRUCTION ACTIVITIES IN THAT LOCATION. ALL SEEDED AREAS WILL BE FERTILIZED, RESEEDED, AND MULCHED AS NECESSARY OR AS DIRECTED BY THE ENGINEER TO ACHIEVE AN EROSION-RESISTANT VEGETATIVE COVER. METHOD "C" SHALL BE USED ON THIS PROJECT IN ACCORDANCE WITH THE STANDARD SPECIFICATIONS, SECTION 810.4.12.
- CLEANING OF EXISTING OUTFALLS SHALL BE PAID FOR UNDER CLEARING AND GRUBBING.
- THE COST FOR CONSTRUCTION STAKES. LINES AND GRADES SHALL BE CONSIDERED INCIDENTAL TO THE PROJECT AND INCLUDED IN THE COST FOR
- THE CONTRACTOR SHALL REMOVE ALL SEDIMENT AND DEBRIS FROM ALL PIPES WITHIN THE PROJECT LIMITS UPON COMPLETION OF THE WORK.
- ALL EXISTING ROADWAY SIGNAGE AFFECTED BY CONSTRUCTION ACTIVITIES SHALL BE RELOCATED, REUSED OR REPLACED AS INDICATED ON THE PLANS OR AS DEEMED NECESSARY TO PERFORM THE WORK. IF ROADWAY REMAINS OPEN TO TRAFFIC DURING CONSTRUCTION, ALL SIGNS THAT ARE TO BE RELOCATED SHALL BE ERECTED IN A TEMPORARY MANNER THAT DOES NOT IMPEDE TRAFFIC FLOW. ANY SIGN MESSAGE THAT CONFLICTS WITH THE CONSTRUCTION TRAFFIC CONTROL SIGNAGE SHALL BE COVERED OR TEMPORARILY REMOVED.
- THE CONTRACTOR SHALL ADHERE TO THE WEIGHT LIMITS PRESCRIBED ON SCDOT/COUNTY MAINTAINED ROADS
 FOR HAULING EQUIPMENT AND/OR MATERIALS TO AND FROM THIS SITE. THE CONTRACTOR SHALL BE HELD RESPONSIBLE FOR ANY DAMAGES TO THE ROADS AND/OR UTILITIES DUE TO NONCOMPLIANCE OF WEIGHT LIMIT REGULATIONS.
- THE RICHLAND COUNTY DEPARTMENT OF TRANSPORTATION AND/OR THEIR CONSULTANT MUST SPECIFICALLY AUTHORIZE CHANGES INVOLVING INCREASED COST OF PROJECT OR CHANGES IN ALIGNMENT
- THE CONTRACTOR SHALL GRADE FOR POSITIVE DRAINAGE IN CONFORMANCE WITH THE PROPOSED DRAINAGE PATTERNS ON THE PLANS.
- THE CONTRACTOR MUST NOT OCCUPY ANY NON-PERMITTED WETLAND AREAS.

UTILITY INFORMATION

- THE LOCATIONS OF EXISTING UTILITIES SHOWN ON THE PLANS HAVE BEEN DETERMINED FROM AVAILABLE INFORMATION AND ARE PROVIDED FOR THE CONVENIENCE OF THE CONTRACTOR. THE ENGINEER ASSUMES NO RESPONSIBILITY FOR THE ACCURACY OR COMPLETENESS OF THE UTILITIES INFORMATION SHOWN ON THE DRAWINGS. IT IS THEREFORE THE CONTRACTOR'S RESPONSIBILITY TO CONFIRM THAT THE PROPER COORDINATION WITH THE VARIOUS UTILITY OWNERS HAS BEEN PERFORMED.
- THE CONTRACTOR SHALL COOPERATE WITH THE UTILITY OWNERS DURING RELOCATION OPERATIONS. THE CONTRACTOR SHALL EXERCISE CAUTION WHEN CROSSING AN UNDERGROUND UTILITY WHETHER SHOWN ON THE DRAWINGS OR LOCATED BY THE UTILITY COMPANY. COST OF DAMAGES TO ANY UTILITIES AS A RESULT OF CONSTRUCTION SHALL BE THE RESPONSIBILITY OF THE CONTRACTOR.

DHEC STANDARD NOTES

FED. RD. DIV. NO.	STATE	COUNTY	ROUTE NO.	SHEET NO.
3	SC	RICHLAND	-	5

IF NECESSARY, SLOPES, WHICH EXCEED EIGHT (8) VERTICAL FEET SHOULD BE STABILIZED WITH SYNTHETIC OR VEGETATIVE MATS, IN ADDITION TO HYDROSEEDING. IT MAY BE NECESSARY TO INSTALL TEMPORARY SLOPE DRAINS DURING CONSTRUCTION. TEMPORARY BERMS MAY BE NECESSARY SLOPE IS BROUGHT TO GRADE.

- STABILIZATION MEASURES SHALL BE INITIATED AS SOON AS PRACTICABLE IN PORTIONS OF THE SITE WHERE CONSTRUCTION ACTIVITIES HAVE TEMPORARILY OR PERMANENTLY CEASED, BUT IN NO CASE MORE THAN FOURTEEN (14) DAYS AFTER WORK HAS CEASED, EXCEPT AS STATED BELOW. -WHERE STABILIZATION BY THE 14TH DAY IS PRECLUDED BY SNOW COVER OR FROZEN GROUND CONDITIONS STABILIZATION MEASURES MUST BE INITIATED AS SOON AS PRACTICABLE. -WHERE CONSTRUCTION ACTIVITY ON A PORTION OF THE SITE IS TEMPORARILY CEASED, AND EARTH-DISTURBING ACTIVITIES WILL BE RESUMED WITHIN 14 DAYS, TEMPORARY STABILIZATION MEASURES DO NOT HAVE TO BE INITIATED ON THAT PORTION OF THE SITE.
- ALL SEDIMENT AND EROSION CONTROL DEVICES SHALL BE INSPECTED ONCE EVERY CALENDAR WEEK. IF PERIODIC INSPECTION OR OTHER INFORMATION INDICATES THAT A BMP HAS BEEN INAPPROPRIATELY OR INCORRECTLY INSTALLED, THE PERMITTEE MUST ADDRESS THE NECESSARY REPLACEMENT OR MODIFICATION REQUIRED TO CORRECT THE BMP WITHIN 48 HOURS OF IDENTIFICATION.
- PROVIDE SILT FENCE AND/OR OTHER CONTROL DEVICES, AS MAY BE REQUIRED, TO CONTROL SOIL EROSION DURING UTILITY CONSTRUCTION. ALL DISTURBED AREAS SHALL BE CLEANED, GRADED, AND STABILIZED WITH GRASSING IMMEDIATELY AFTER THE UTILITY INSTALLATION. FILL, COVER, AND TEMPORARY SEEDING AT THE END OF EACH DAY ARE RECOMMENDED. IF WATER IS ENCOUNTERED WHILE TRENCHING, THE WATER SHOULD BE FILTERED TO REMOVE SEDIMENT BEFORE BEING PUMPED BACK INTO ANY WATERS OF THE STATE.
- ALL EROSION CONTROL DEVICES SHALL BE PROPERLY MAINTAINED DURING ALL PHASES OF CONSTRUCTION UNTIL THE COMPLETION OF ALL CONSTRUCTION ACTIVITIES AND ALL DISTURBED AREAS HAVE BEEN STABILIZED. ADDITIONAL CONTROL DEVICES MAY BE REQUIRED DURING CONSTRUCTION IN ORDER TO CONTROL EROSION AND/OR OFFSITE SEDIMENTATION. ALL TEMPORARY CONTROL DEVICES SHALL BE REMOVED ONCE CONSTRUCTION IS COMPLETE AND THE SITE IS STABILIZED.
- THE CONTRACTOR MUST TAKE NECESSARY ACTION TO MINIMIZE THE TRACKING OF MUD ONTO PAVED ROADWAY(S) FROM CONSTRUCTION AREAS AND THE GENERATION OF DUST. THE CONTRACTOR SHALL DAILY REMOVE MUD/SOIL FROM PAVEMENT, AS MAY BE REQUIRED.
- RESIDENTIAL SUBDIVISIONS REQUIRE EROSION CONTROL FEATURES FOR INFRASTRUCTURE AS WELL AS FOR INDIVIDUAL LOT CONSTRUCTION. INDIVIDUAL PROPERTY OWNERS SHALL FOLLOW THESE PLANS DURING CONSTRUCTION OR OBTAIN APPROVAL OF AN INDIVIDUAL PLAN IN ACCORDANCE WITH S.C REG. 72-300 ET SEQ. AND SCRIOOOOO.
- TEMPORARY DIVERSION BERMS AND/OR DITCHES WILL BE PROVIDED AS NEEDED DURING CONSTRUCTION TO PROTECT WORK AREAS FROM UPSLOPE RUNOFF AND/OR TO DIVERT SEDIMENT-LADEN WATER TO APPROPRIATE TRAPS OR STABLE OUTLETS.
- ALL WATERS OF THE STATE (WOS), INCLUDING WETLANDS, ARE TO BE FLAGGED OR OTHERWISE CLEARLY MARKED IN THE FIELD. A DOUBLE ROW OF SILT FENCE IS TO BE INSTALLED IN ALL AREAS WHERE A SO-FOOT BUFFER CAN'T BE MAINTAINED BETWEEN THE DISTURBED AREA AND ALL WAS. A 10-FOOT BUFFER SHOULD BE MAINTAINED BETWEEN THE LAST ROW OF SILT FENCE AND ALL WAS.
- LITTER, CONSTRUCTION DEBRIS, OILS, FUELS, AND BUILDING PRODUCTS WITH SIGNIFICANT POTENTIAL FOR IMPACT (SUCH AS STOCKPILES OF FRESHLY TREATED LUMBER) AND CONSTRUCTION CHEMICALS THAT COULD BE EXPOSED TO STORM WATER MUST BE PREVENTED FROM BECOMING A POLLUTANT SOURCE IN STORM WATER DISCHARGES.
- A COPY OF THE SWPPP, INSPECTIONS RECORDS, AND RAINFALL DATA MUST BE RETAINED AT THE CONSTRUCTION SITE OR A NEARBY LOCATION EASILY ACCESSIBLE DURING NORMAL BUSINESS HOURS, FROM THE DATE OF COMMENCEMENT OF CONSTRUCTION ACTIVITIES TO THE DATE THAT FINAL STABILIZATION IS REACHED.
- INITIATE STABILIZATION MEASURES ON ANY EXPOSED STEEP SLOPE (3H:1V OR GREATER) WHERE LAND-DISTURBING ACTIVITIES HAVE PERMANENTLY OR TEMPORARILY CEASED, AND WILL NOT RESUME FOR A PERIOD OF 7 CALENDAR DAYS.
- MINIMIZE SOIL COMPACTION AND, UNLESS INFEASIBLE, PRESERVE TOPSOIL.
- MINIMIZE THE DISCHARGE OF POLLUTANTS FROM EQUIPMENT AND VEHICLE WASHING, WHEEL WASH WATER, AND OTHER WASH WATERS. WASH WATERS MUST BE TREATED IN A SEDIMENT BASIN OR ALTERNATIVE CONTROL THAT PROVIDES EQUIVALENT OR BETTER TREATMENT PRIOR TO DISCHARGE;
- MINIMIZE THE DISCHARGE OF POLLUTANTS FROM DEWATERING OF TRENCHES AND EXCAVATED AREAS. THESE DISCHARGES ARE TO BE ROUTED THROUGH APPROPRIATE BMPS (SEDIMENT BASIN, FILTER BAG, ETC.).
- THE FOLLOWING DISCHARGES FROM SITES ARE PROHIBITED:
 -WASTEWATER FROM WASHOUT OF CONCRETE, UNLESS MANAGED BY AN APPROPRIATE CONTROL; FOR THIS PROJECT, NO CONCRETE WASHOUTS TO BE ALLOWED WITHIN PROJECT LIMITS; CONTRACTOR TO COORDINATE FOR APPROPRIATE OFFSITE LOCATION.
 -WASTEWATER FROM WASHOUT AND CLEANOUT OF STUCCO, PAINT, FORM RELEASE OILS, CURING COMPOUNDS AND OTHER CONSTRUCTION MATERIALS;
 -FUELS, OILS, OR OTHER POLLUTANTS USED IN VEHICLE AND EQUIPMENT OPERATION AND MAINTENANCE; AND
 -SOAPS OR SOLVENTS USED IN VEHICLE AND EQUIPMENT WASHING.
- AFTER CONSTRUCTION ACTIVITIES BEGIN, INSPECTIONS MUST BE CONDUCTED AT A MINIMUM OF AT LEAST ONCE EVERY CALENDAR WEEK AND MUST BE CONDUCTED UNTIL FINAL STABILIZATION IS REACHED ON ALL AREAS OF THE CONSTRUCTION SITE.
- IF EXISTING BMPS NEED TO BE MODIFIED OR IF ADDITIONAL BMPS ARE NECESSARY TO COMPLY WITH THE REQUIREMENTS OF THIS PERMIT AND/OR SC'S WATER QUALITY STANDARDS, IMPLEMENTATION MUST BE COMPLETED BEFORE THE NEXT STORM EVENT WHENEVER PRACTICABLE. IF IMPLEMENTATION BEFORE THE NEXT STORM EVENT IS IMPRACTICABLE, THE SITUATION MUST BE DOCUMENTED IN THE SWPPP AND ALTERNATIVE BMPS MUST BE IMPLEMENTED AS SOON AS REASONABLY POSSIBLE.
- A PRE-CONSTRUCTION CONFERENCE MUST BE HELD FOR EACH CONSTRUCTION SITE WITH AN APPROVED ON-SITE SWPPP PRIOR TO THE IMPLEMENTATION OF CONSTRUCTION ACTIVITES. FOR NON-LINEAR PROJECTS THAT DISTURB 10 ACRES OR MORE THIS CONFERECE MUST BE HELD ON-SITE UNLESS THE DEPARTMENT HAS APPROVED OTHERWISE. CONSTRUCTION SEQUENCE

RECEIVE NPDES COVERAGE FROM DHEC.
PRE-CONSTRUCTION MEETING (ON SITE IF MORE THAN 10 ACRES DISTURBED AND NON-LINEAR).
NOTIFY RICHLAND COUNTY PUBLIC WORKS 48 HOURS PRIOR TO BEGINNING LAND-DISTURBING ACTIVITIES. INSTALLATION OF CONSTRUCTION ENTRANCES.

CLEARING AND GRUBBING ONLY AS NECESSARY FOR INSTALLATION OF PERIMETER CONTROLS. INSTALLATION OF PERIMETER CONTROLS (E.G. SILT FENCE).
CLEARING AND GRUBBING ONLY IN AREAS OF BASINS/TRAPS/PONDS.

INSTALLATION OF BASINS/TRAPS/PONDS AND INSTALLATION OF DIVERSIONS TO THOSE STRUCTURES (OUTLET STRUCTURES MUST BE COMPLETELY INSTALLED AS SHOWN ON THE DETAILS BEFORE PROCEEDING TO NEXT STEP; AREAS DRAINING TO THESES STRUCTURES CANNOT BE DISTURBED UNTIL THE STRUCTURES AND DIVERSIONS TO THE STRUCTURES ARE COMPLETELY INSTALLED).

CLEARING AND GRUBBING OF SITE OR DEMOLITION (SEDIMENT AND EROSION CONTROL MEASURES FOR THESE AREAS MUST ALREADY BE INSTALLED). ROUGH GRADING.

FINE GRADING, PAVING, ET PERMANENT/FÍNAL STÁBILIZATION.

CLEAN-OUT OF DETENTION BASINS THAT WERE USED AS SEDIMENT CONTROL STRUCTURES AND RE-GRADING OF DETENTIONS; IF NECESSARY, MODIFICATION OF SEDIMENT BASIN RISER TO CONVERT TO DETENTION BASIN OUTLET STRUCTURE.


REMOVAL OF TEMPORARY SEDIMENT AND EROSION CONTROL MEASURES AFTER ENTIRE AREA DRAINING TO THE STRUCTURE IS FINALLY STABILIZED (THE DEPARTMENT RECOMMENDS THAT THE PROJECT OWNER/OPERATOR HAVE THE SWPPP PREPARER OR REGISTRATION EQUIVALENT APPROVE THE REMOVAL OF TEMPORARY STRUCTURES. MAINTENANCE OF ALL SEDIMENT AND EROSION CONTROL MEASURES MUST CONTINUE UNTIL THE SITE IS PERMANENTLY


STABILIZED AND THE CONTROLS ARE REMOVED).

PERFORM AS-BUILT SURVEYS OF ALL DETENTION STRUCTURES AND SUBMIT TO DHEC OR MS4 FOR ACCEPTANCE.

SUBMIT NOTICE OF TERMINATION (NOT) TO DHEC AS APPROPRIATE.







4				RICHLAND COUNTY
3				CONSERVATION COMMISSION
2				
1				GENERAL NOTES
REV. NO.	BY	DATE	DESCRIPTION OF REVISION	BRIDGE REPLACEMENT
ESIGNED	BY:	DATE		OVER MILL CREEK
RAWN BY	Y:	DATE		
HECKED	BY:	DATE		SHEET 5 SCALE NTS

Beginning chain ROAD_2 description ______ N 727,500.1328 E 2,034,691.3183 Sta 10+00.00 Course from CL20 to PC ROAD2 N 7° 07' 14.16" E Dist 30.0000 Curve Data Curve ROAD2 P.I. Station 10+45.17 N 727,544.9545 E 2,034,696.9176 Delta = $17^{\circ} 15' 07.81'' (RT)$ Degree = 57° 17' 44.81" 15.1701 Tangent = 30.1107 Length = 100.0000 Radius 1.1441 External = Long Chord = 29.9971 Mid. Ord. = 1.1312 10+30.00 N 727,529.9014 E 2,034,695.0371 P.C. Station 10+60.11 N 727,558.7727 E 2,034,703.1778 P.T. Station C.C. N 727,517.5056 E 2,034,794.2658 Back = N 7° 07' 14.16" E Ahead = N 24° 22' 21.97" E Chord Bear = N 15° 44' 48.07" E Course from PT ROAD2 to CL21 N 24° 22' 21.97" E Dist 59.8893 N 727,613.3247 E 2,034,727.8925 Sta 11+20.00 ______ Ending chain ROAD_2 description

CURVE ROAD1 3 PI = 106 + 11.41 $\Delta = 9^{50'} 05'' (RT)$ $D = 43^{11'} 18''$ T = 11.41'L = 22.77'E = 0.49'105 + 00R = 132.67'104 + 00*106+00* ROAD_2 CURVE ROADI_3 S 89°55' N 81° 26′ 39" E N 71° 09′ 26" E N 71° 09′ 26" E ROADI_2

34.40 ft. CURVE ROADI_I 36.48 ft. CURVE ROADI_2 N 80° 14′ 40" E CURVE ROAD2 PI = 10 + 45.17 $\Delta = 17^{\land} 15' 08'' (RT)$ $D = 57^{\land} 17' 45''$ CURVE ROAD1 1 T = 15.17' $PI = 104 + 43.40^{-1}$ L = 30.11' $\Delta = 10^{\circ} 17' 13'' (LT)$ E = 1.14' $D = 57^{17'} 45''$ R = 100.00'00 T = 9.00'L = 17.95'E = 0.40'R = 100.00'CURVE ROAD1_2 $PI = 104 + 94.43^{-1}$ $\Delta = 9^{\circ} 05' 14'' (RT)$ $D = 81^{\circ} 21' 31'''$ T = 5.60'L = 11.17'E = 0.22'R = 70.42'

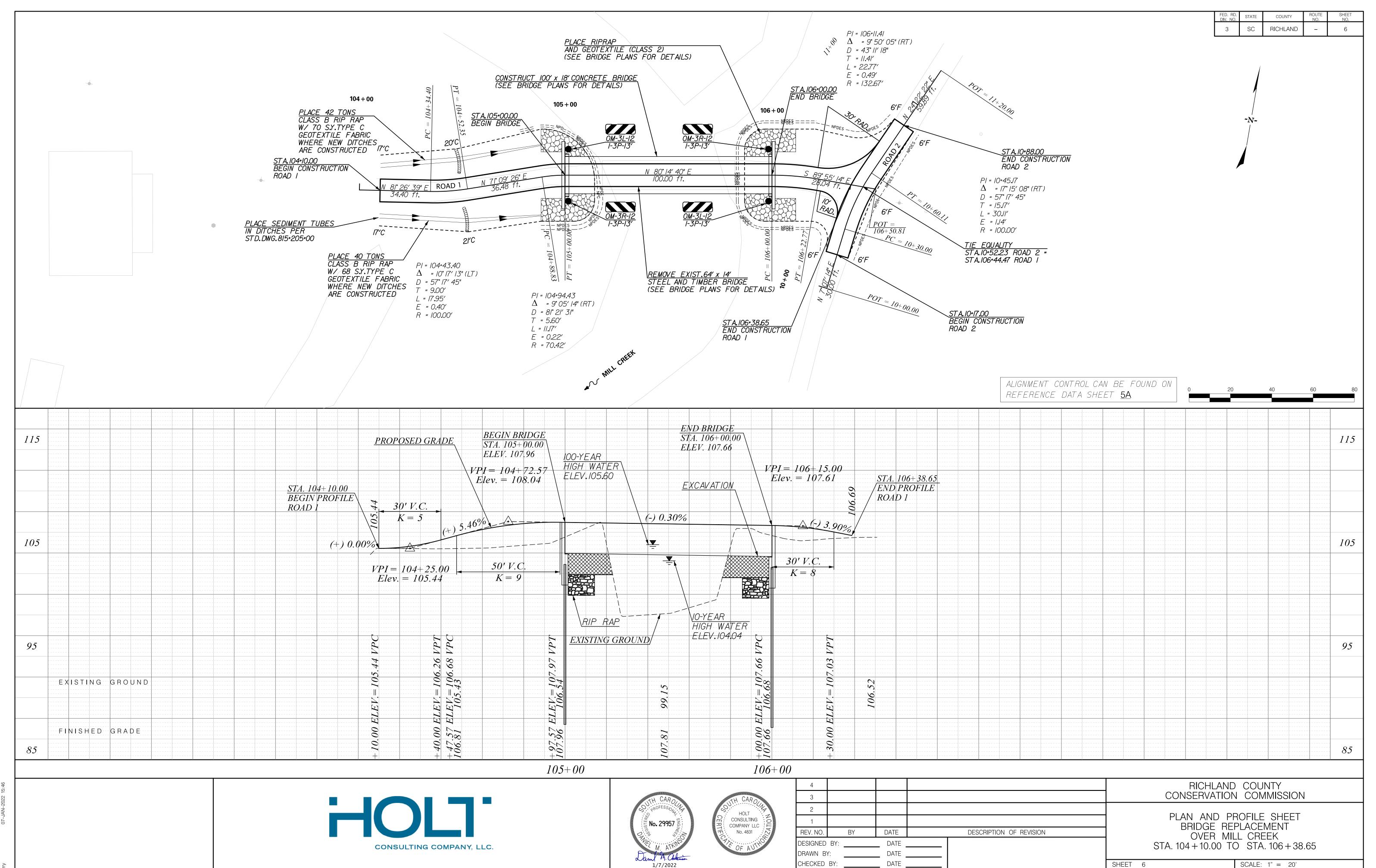


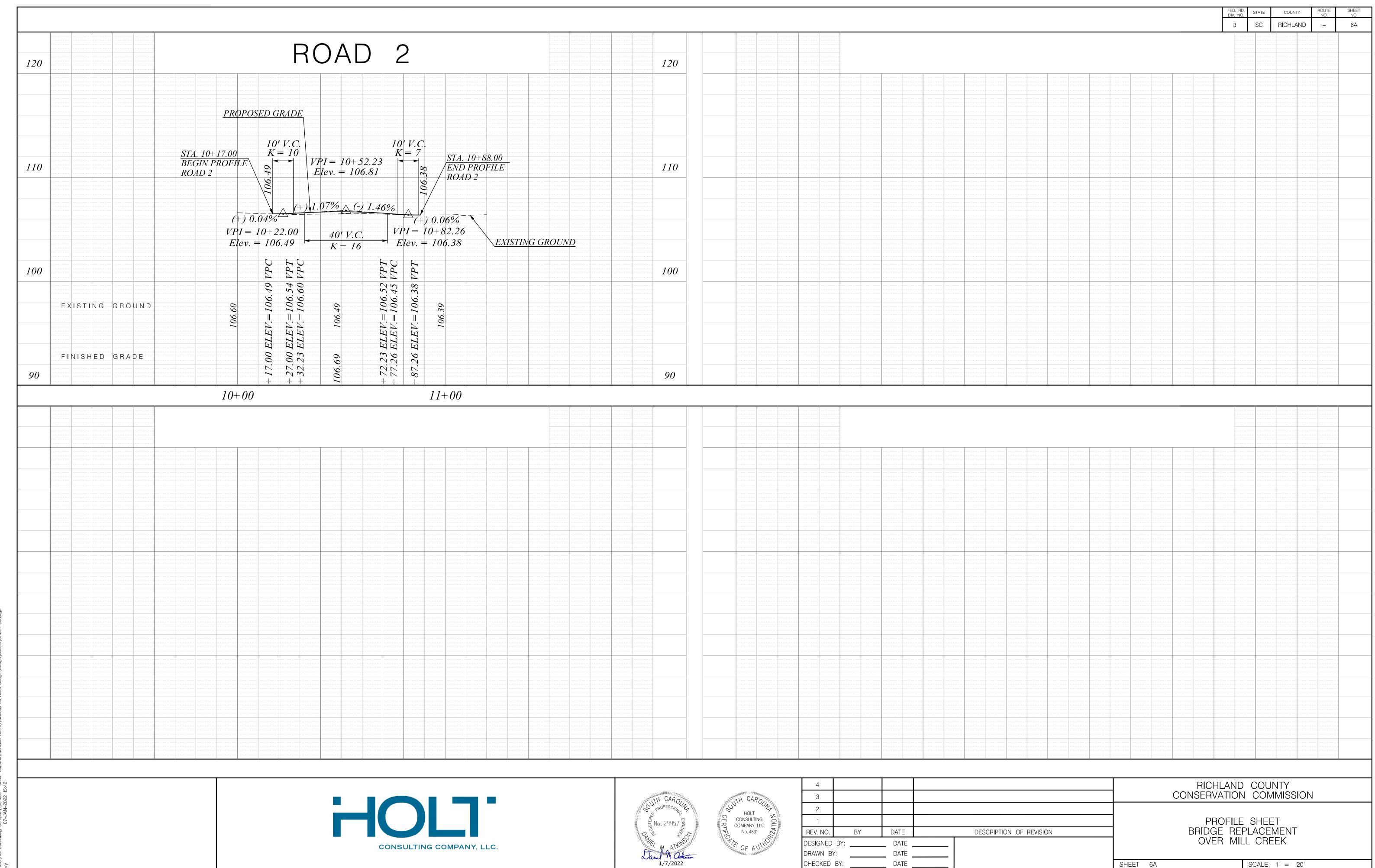




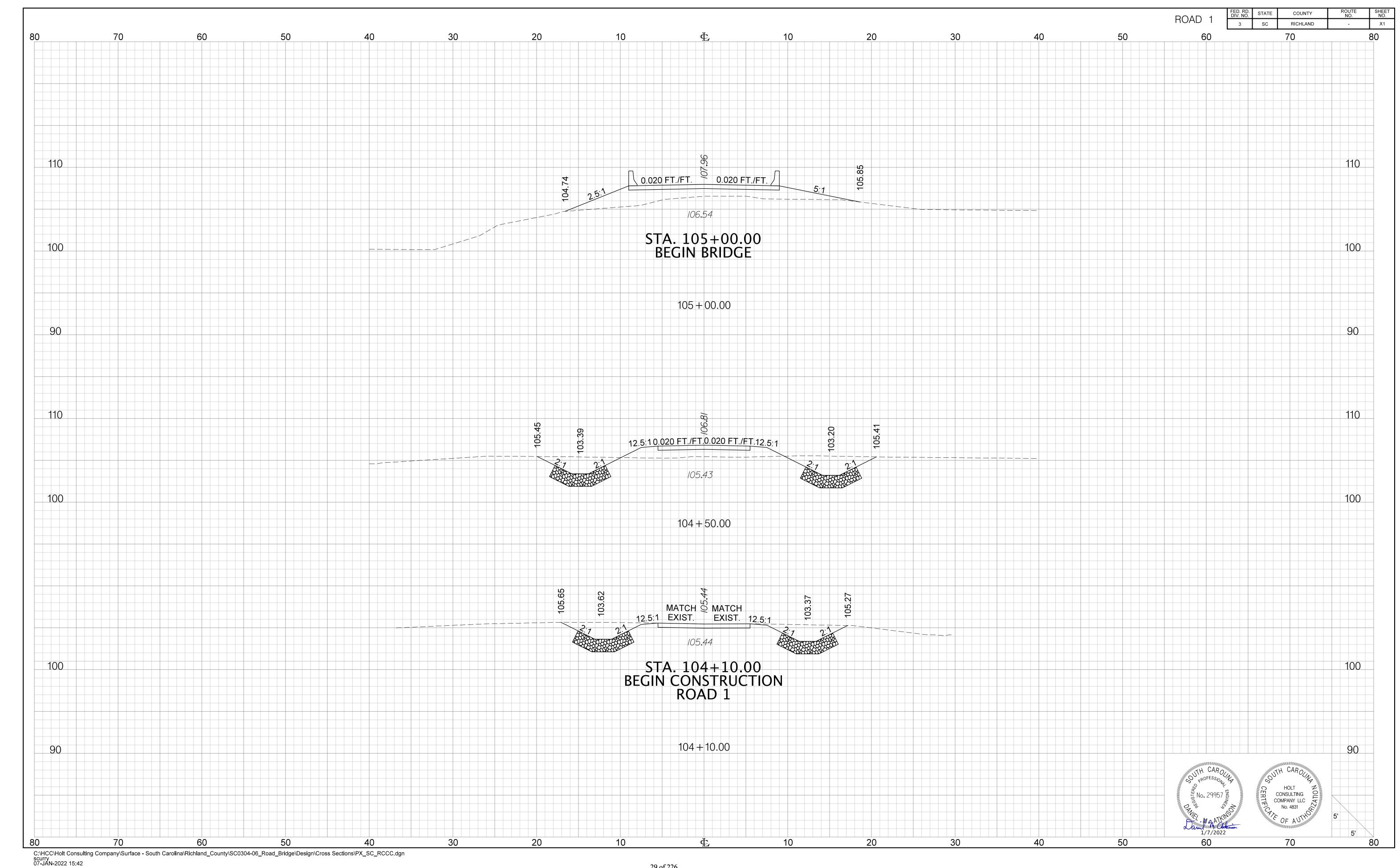
4							RICHLAND	COUNTY	
3							CONSERVATION	N COMMISSIC	NC
2									
1							REFERENCE	DATA SHEET	-
EV. NO.	BY	DATE	DESCRIPTION	OF REVISION			BRIDGE RE	PLACEMENT	
ESIGNED	BY:	DATE					OVER MI	LL CREEK	
RAWN BY	<u> </u>	DATE							
HECKED	BY:	_ DATE			SHEET	5A		SCALE: 1" = 20	1

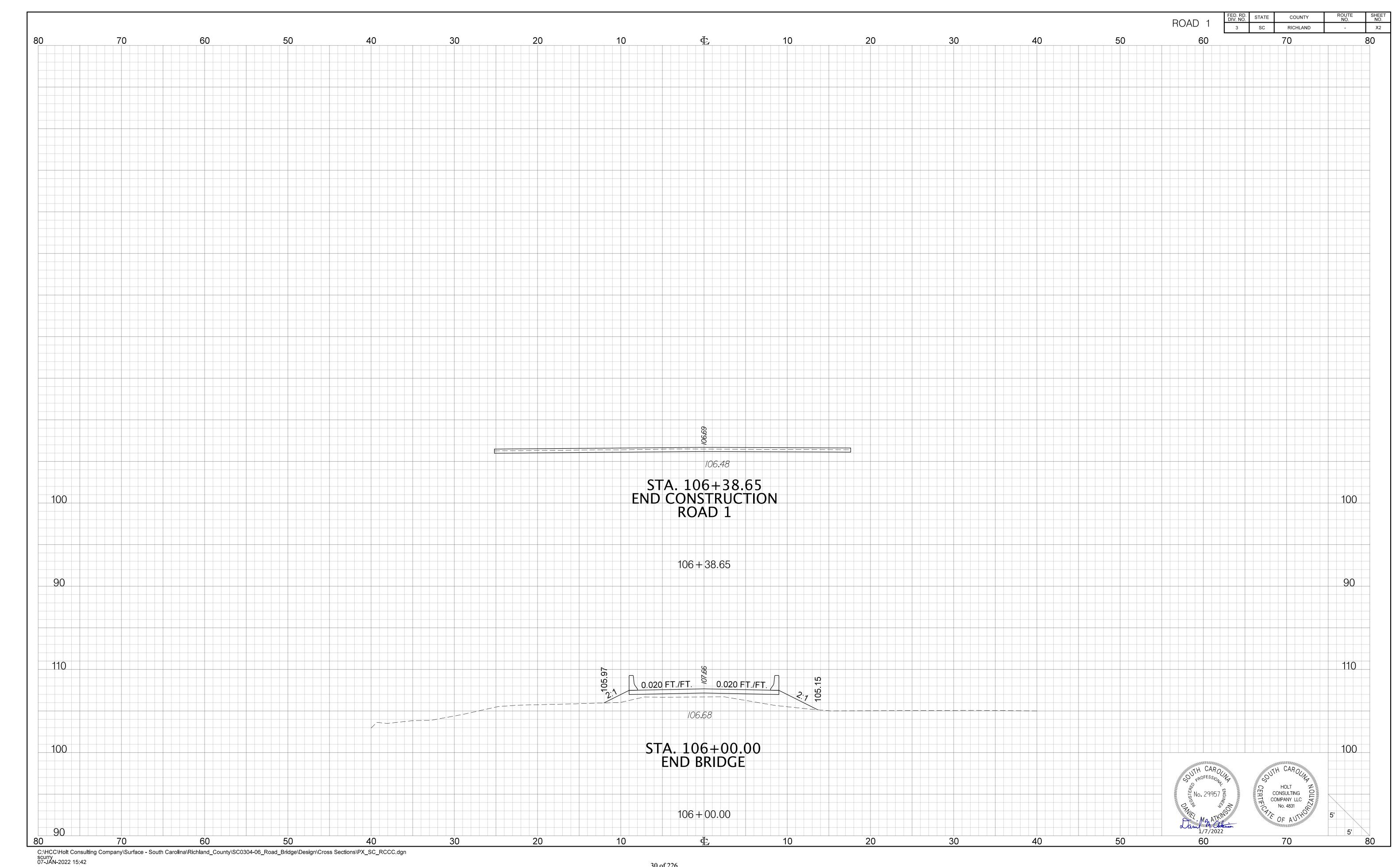
RICHLAND

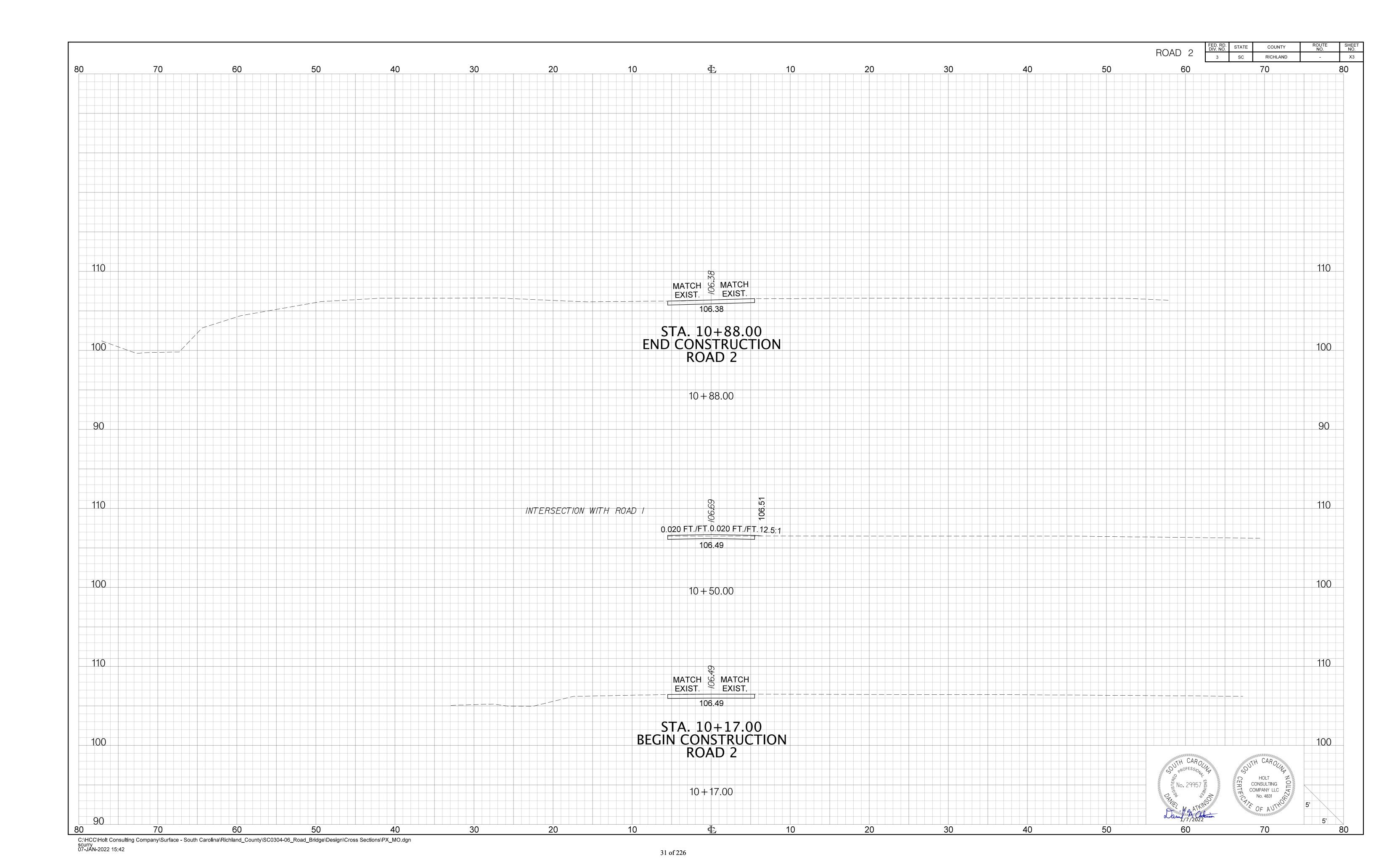




SHEET 6A









U.S. ARMY CORPS OF ENGINEERS, CHARLESTON DISTRICT 150 EXECUTIVE CENTER DRIVE, SUITE 205 GREENVILLE, SOUTH CAROLINA 29615

AUGUST 10, 2022

Regulatory Division

Mr. Wade Biltoft
Three Oaks Engineering
1022 State Street
Cayce, SC 29033
Wade.biltoft@threeoaksengineering.com

Dear Mr. Biltoft:

This is in response to your request for a preliminary jurisdictional determination (PJD) that is part of an overall project known as Mill Creek RCCC Bridge Replacement. Based on information submitted to the U.S. Army Corps of Engineers (Corps) we have determined there may be waters of the United States, including wetlands on your parcel located at the following:

Project Number: SAC-2022-00410 **County**: Richland County

Project/Site Size: 1.6 acres
Latitude: 33.8329°
Longitude: -80.8861°

Project/Site Location: The bridge site is located immediately west of

Mosley Oaks Road in Hopkins, SC.

Waters (Acreage/Linear Feet): 0.05 acres of wetlands and 232.39 linear feet of

tributaries.

A copy of the PJD form and the map dated February 03, 2022 and titled "Mill Creek RCCC Bridge Replacement – Aquatic Resources Map", is enclosed. Please carefully read this form, then sign and return a copy to the project manager at the following Travis.F.Scott@usace.army.mil within 30 days from the date of this notification.

Please be advised a Department of the Army permit will be required for regulated work in all areas which may be waters of the United States, as indicated in this PJD. For purposes of computation of impacts, compensatory mitigation requirements, and other resource protection measures, a permit decision made on the basis of a PJD will treat all waters and wetlands, which would be affected in any way by the permitted activity on the site, as if they are jurisdictional waters of the United States. Should you desire an approved Corps determination, one will be issued upon request.

You are cautioned that work performed in areas which may be waters of the United States, as indicated in the PJD, without a Department of the Army permit could subject you to enforcement action.

The delineation included herein has been conducted to identify the location and extent of the aquatic resource boundaries and/or the jurisdictional status of aquatic resources for purposes of the Clean Water Act for the particular site identified in this request. This delineation and/or jurisdictional determination may not be valid for the Wetland Conservation Provisions of the Food Security Act of 1985, as amended. If you or your tenant are USDA program participants, or anticipate participation in USDA programs, you should discuss the applicability of a certified wetland determination with the local USDA service center, prior to starting work.

If you submit a permit application as a result of this PJD, include a copy of this letter and the depiction as part of the application. Not submitting the letter and depiction will cause a delay while we confirm a PJD was performed for the proposed permit project area. Note that some or all of these areas may be regulated by other state or local government entities, and you should contact the South Carolina Department of Health and Environmental Control, Bureau of Water to determine the limits of their jurisdiction.

In all future correspondence, please refer to file number SAC-2022-00410. A copy of this letter is forwarded to State and/or Federal agencies for their information. If you have any questions, please contact Travis Scott, Project Manager, at 864-609-4325, or by email at Travis.F.Scott@usace.army.mil.

Sincerely,

Bto adole 06:59:54 -04'00'

Kristin Andrade Team Leader

Enclosures:

Preliminary Jurisdictional Determination Form Notification of Appeal Options "Mill Creek RCCC Bridge Replacement – Aquatic Resources Map".

Copies Furnished:

Mr. Quinton Epps
Richland County Conservation Division
2020 Hampton Street, Room 3063A
Columbia, SC 29204
epps.quinton@richalndcountysc.gov

SC DHEC - Bureau of Water 2600 Bull Street Columbia, South Carolina 29201 WQCWetlands@dhec.sc.gov

BACKGROUND INFORMATION

A. REPORT COMPLETION DATE FOR PJD: 10-AUG-2022

B. NAME AND ADDRESS OF PERSON REQUESTING PJD:

Applicant:
Quinton Epps
Richland County Conservation Division
2020 Hampton Street, Room 3063A
Columbia, SC 29204
epps.quinton@richlandcountysc.gov

Agent:
Wade Biltoft
Three Oaks Engineering
1022 State Street
Cayce, SC 29033
Wade.biltoft@threeoaksengineering.com

C. DISTRICT OFFICE, FILE NAME, AND NUMBER:

SAC, Mill Creek RCCC Bridge Replacement, SAC-2022-00410

D. PROJECT LOCATION(S) AND BACKGROUND INFORMATION: (USE THE TABLE BELOW TO DOCUMENT MULTIPLE AQUATIC RESOURCES AND/OR AQUATIC RESOURCES AT DIFFERENT SITES)

State: SC County: Richland County City: Saylors Lake Center coordinates of site (lat/long in degree decimal format):

Lat.: 33.8329° Long.: -80.8861° Universal Transverse Mercator: 17 Name of nearest waterbody: Congaree River

E. REVIEW PERFORMED FOR SITE EVALUATION (CHECK ALL THAT APPLY):

Į	\times	Office (Desk) Determination. Date: July 11, 2022
		Field Determination. Date(s):

TABLE OF AQUATIC RESOURCES IN REVIEW AREA WHICH "MAY BE" SUBJECT TO REGULATORY JURISDICTION.

Site Number	Latitude (decimal degrees)	Longitude (decimal degrees)	Estimated amount of aquatic resource in review area (acreage and linear feet, if applicable)	Type of aquatic resource (i.e., wetland vs. non- wetland waters)	Geographic authority to which the aquatic resource "may be" subject (i.e., Section 404 or Section 10/404)
Non-wetlands Waters 1 (SA)	33.832975	-80.886016	175.56 feet	Non-wetland waters	Section 404
Non-wetlands Waters 2 (SB)	33.833069	-80.885916	56.83 feet	Non-wetland waters	Section 404

¹ Districts may establish timeframes for requester to return signed PJD forms. If the requester does not respond within the established time frame, the district may presume concurrence and no additional follow up is necessary prior to finalizing an action.

Wetland A (WA)	33.832778	-80.886528	0.05 acres	Non-wetland waters	Section 404

- 1) The Corps of Engineers believes that there may be jurisdictional aquatic resources in the review area, and the requestor of this PJD is hereby advised of his or her option to request and obtain an approved JD (AJD) for that review area based on an informed decision after having discussed the various types of JDs and their characteristics and circumstances when they may be appropriate.
- 2) In any circumstance where a permit applicant obtains an individual permit, or a Nationwide General Permit (NWP) or other general permit verification requiring "pre-construction notification" (PCN), or requests verification for a non-reporting NWP or other general permit, and the permit applicant has not requested an AJD for the activity, the permit applicant is hereby made aware that: (1) the permit applicant has elected to seek a permit authorization based on a PJD, which does not make an official determination of jurisdictional aquatic resources; (2) the applicant has the option to request an AJD before accepting the terms and conditions of the permit authorization, and that basing a permit authorization on an AJD could possibly result in less compensatory mitigation being required or different special conditions; (3) the applicant has the right to request an individual permit rather than accepting the terms and conditions of the NWP or other general permit authorization; (4) the applicant can accept a permit authorization and thereby agree to comply with all the terms and conditions of that permit, including whatever mitigation requirements the Corps has determined to be necessary; (5) undertaking any activity in reliance upon the subject permit authorization without requesting an AJD constitutes the applicant's acceptance of the use of the PJD; (6) accepting a permit authorization (e.g., signing a proffered individual permit) or undertaking any activity in reliance on any form of Corps permit authorization based on a PJD constitutes agreement that all aquatic resources in the review area affected in any way by that activity will be treated as jurisdictional, and waives any challenge to such jurisdiction in any administrative or judicial compliance or enforcement action, or in any administrative appeal or in any Federal court; and (7) whether the applicant elects to use either an AJD or a PJD, the JD will be processed as soon as practicable. Further, an AJD, a proffered individual permit (and all terms and conditions contained therein), or individual permit denial can be administratively appealed pursuant to 33 C.F.R. Part 331. If, during an administrative appeal, it becomes appropriate to make an official determination whether geographic jurisdiction exists over aquatic resources in the review area, or to provide an official delineation of jurisdictional aquatic resources in the review area, the Corps will provide an AJD to accomplish that result, as soon as is practicable. This PJD finds that there "may be" waters of the U.S. and/or that there "may be" navigable waters of the U.S. on the subject review area, and identifies all aquatic features in the review area that could be affected by the proposed activity, based on the following information:

SUPPORTING DATA. Data reviewed for PJD (check all that apply)

Checked items should be included in subject file. Appropriately reference sources below where indicated for all checked items:

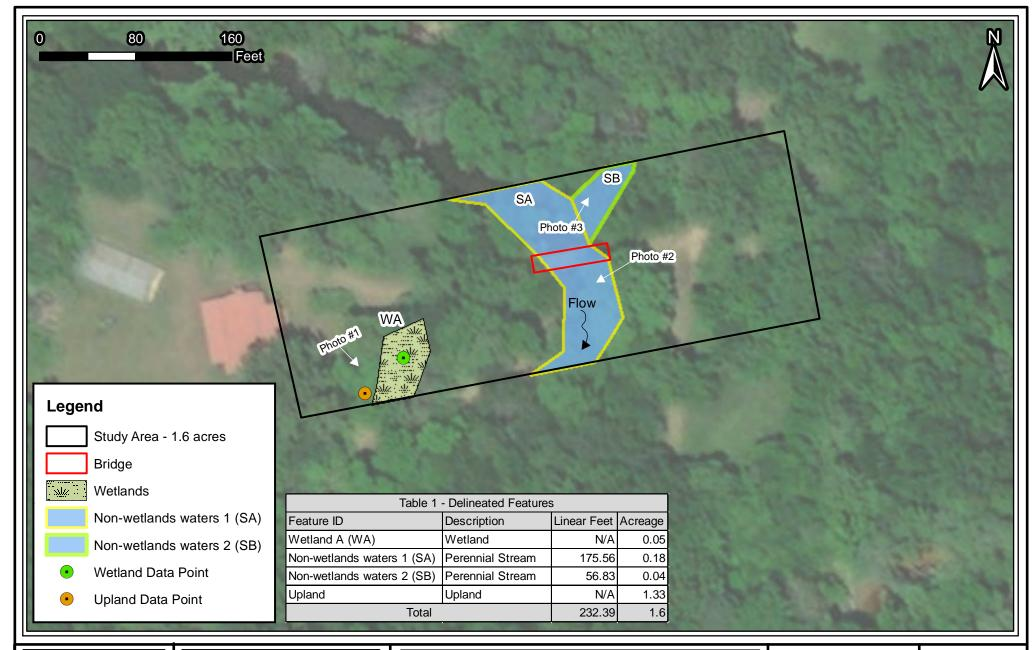
- _X_ Maps, plans, plots or plat submitted by or on behalf of the PJD requestor: Three Oaks Engineering Map: "Mill Creek RCCC Bridge Replacement Aquatic Resources Map"__.
- X Data sheets prepared/submitted by or on behalf of the PJD requestor.
 - _X_ Office concurs with data sheets/delineation report. <u>The Corps agrees with the conclusions of the</u> submitted report and data sheets.


¹ Districts may establish timeframes for requester to return signed PJD forms. If the requester does not respond within the established time frame, the district may presume concurrence and no additional follow up is necessary prior to finalizing an action.

Appendix 2 - PRELIMINARY JURISDICTIONAL DETERMINATION (PJD) FORM

Office does not concur with data sh	neets/delineation report. Rationale:
Data sheets prepared by the Corps: _N/A	
X Corps navigable waters' study: 1977Navi	gability Study
X Corps navigable waters' study: 1977NavigableX U.S. Geological Survey Hydrologic Atlas:	
USGS NHD data.	
X USGS 8 and 12 digit HUC maps. 0	3050110 and 030501100310.
	e & quad name: <u>1:24,000 Saylors Lake, SC 2020</u> .
	Soil Survey. Citation: "Mill Creek RCCC Bridge
	ed by Three Oaks Engineering and dated January 30,
2021.	,
	name: "Mill Creek RCCC Bridge Replacement - NIW &
NHD Map" submitted by Three Oaks Eng	
State/local wetland inventory map(s):	
FEMA/FIRM maps:	
100-year Floodplain Elevation is:	. (National Geodetic Vertical Datum of 1929)
X Photographs: X Aerial (Name	* & Date): "Mill Creek RCCC Bridge Replacement - Aquatic
<u> </u>	lap" submitted by Three Oaks Engineering and dated
February 03,	2022.
or X Other (Name	& Date): Photos 1-3 of 3 provided by Three Oaks
Engineering.	,
Previous determination(s). File no. and da	ate of response letter:
Other information (please specify):	
IMPORTANT NOTE: The information recorded	on this form has not necessarily been verified by
the Corps and should not be relied upon for lat	er jurisdictional determinations.
	<u> </u>
Travis F. Scott August 10, 2022	
Signature and date of Regulatory staff	Signature and date of person requesting
member completing PJD	PJD (REQUIRED, unless obtaining the
	signature is impracticable) ¹

¹ Districts may establish timeframes for requester to return signed PJD forms. If the requester does not respond within the established time frame, the district may presume concurrence and no additional follow up is necessary prior to finalizing an action.







Mill Creek RCCC Bridge Replacement

Aquatic Resources Map

Richland County, South Carolina 38 of 226

П	Date:
	July 28, 2022
П	Scale:

1 in = 80 feet

Job No.:

21-117

Drawn By: Checked By: WCB

Figure



DEPARTMENT OF THE ARMY U.S. ARMY CORPS OF ENGINEERS, CHARLESTON DISTRICT 150 EXECUTIVE CENTER DRIVE, SUITE 205 GREENVILLE, SOUTH CAROLINA 29615

AUGUST 10, 2022

Regulatory Division

Mr. Quinton Epps Richland County Conservation Division 2020 Hampton Street, Room 3063A Columbia, SC 29204 epps.quinton@richlandcountysc.gov

Dear Mr. Epps:

This is in response to your February 07, 2022 letter inquiring if it is necessary to obtain a Department of the Army Permit for replacement of a structurally deficient bridge over an unnamed tributary of the Dead River (SAC-2022-00410). The work affecting waters of the United States is part of an overall project known as Mill Creek RCCC Bridge Replacement. The proposed project is located immediately west of Mosley Oaks Road in Saylors Lake, SC., Richland County, South Carolina (Latitude: 33.8329°, Longitude: -80.8861°). The site is depicted on the map you submitted, prepared by Three Oaks Engineering, dated February 03, 2022, and entitled "Mill Creek RCCC Bridge Replacement – Aquatic Resources Map".

We have reviewed the project drawings and description of work you provided (attached) titled "Richland County – Replace Bridge Over Mill Creek" sheets 1-13 of 13 and dated May 10, 2022. Based on a review of the information, your work as proposed is not a regulated activity pursuant to Section 404 of the Clean Water Act, and therefore, does not require a Department of the Army permit.

Be advised this letter does not make any determination regarding the presence or absence of wetlands and/or other Waters of the U.S. A jurisdictional determination may be requested by submitting a Request for Jurisdictional Determination (JD) / Delineation which can be found on our website at:

http://www.sac.usace.army.mil/Missions/Regulatory/PermittingProcess

It is your responsibility to ensure no unauthorized work in Navigable Waters of the United States or discharges of dredged or fill material into wetlands and/or other waters of the United States occurs as part of the proposed work. Note that performing such an action without the requisite permit could be a violation of the Clean Water Act and/or the Rivers and Harbors Act and may result in enforcement action.

This "No Permit Required" determination remains valid unless new information, (including changes to project plans), warrants revision. You may need state or local assent. Prior to performing any work, you should contact the South Carolina

Department of Health and Environmental Control Bureau of Water. A copy of this letter is forwarded for their information.

In all future correspondence, please refer to file number SAC-2022-00410. If you have any questions, please contact Travis Scott, Project Manager, at 864-609-4325, or by email at Travis.F.Scott@usace.army.mil.

Sincerely,

Bto adole 07:02:37 -04'00'

Kristin Andrade Team Leader

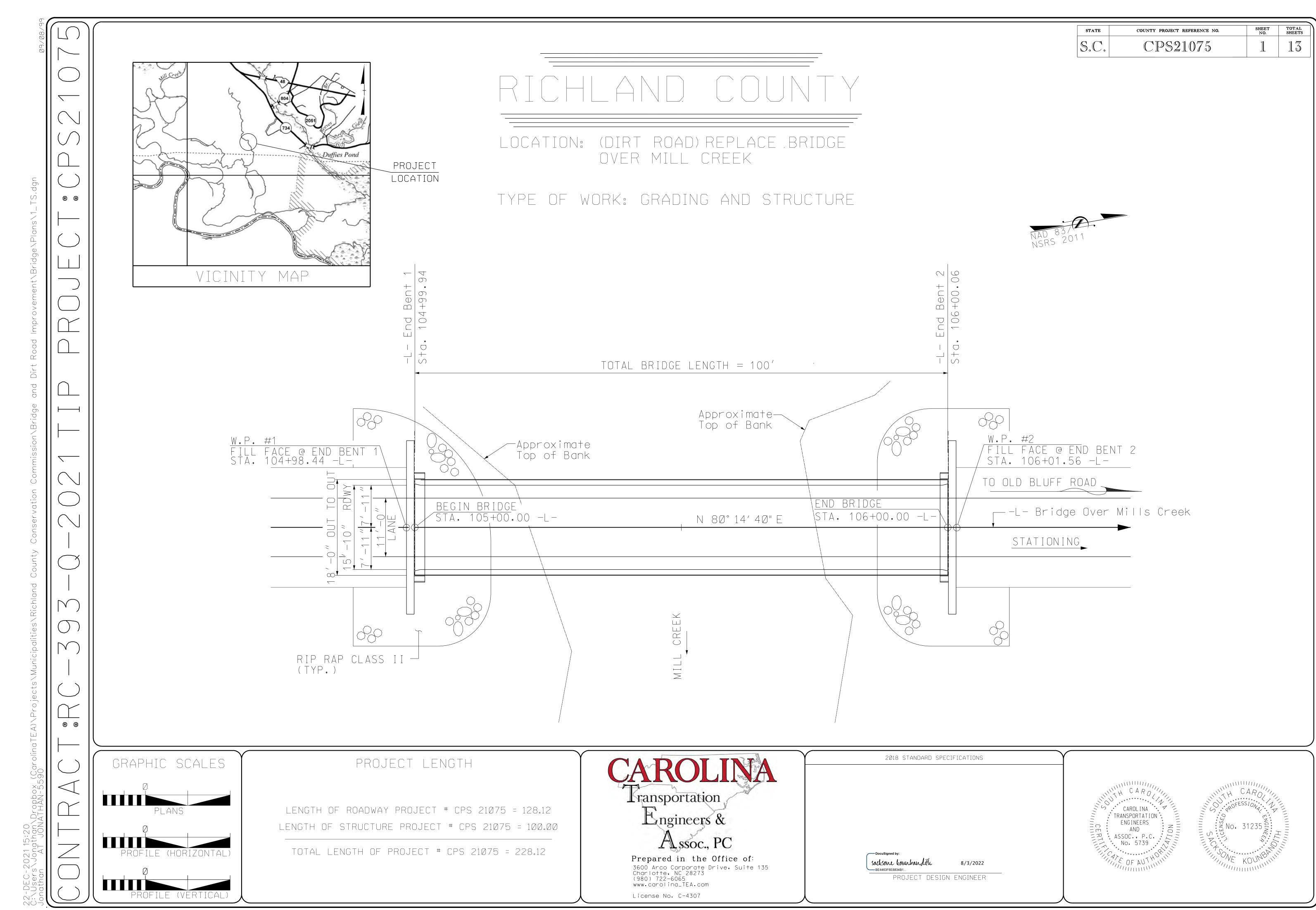
Attachments:

"Richland County – Replace Bridge Over Mill Creek"

Copies Furnished:

Mr. Wade Biltoft
Three Oaks Engineering
1022 State Street
Cayce, SC 29033
Wade.biltoft@threeoaksengineering.com

SC DHEC - Bureau of Water 2600 Bull Street Columbia, South Carolina 29201 WQCWetlands@dhec.sc.gov



DocuSign Envelope ID: 6A264734-8271-4570-AA73-7AF9FA05430C

GENERAL NOTES

FOR OTHER DESIGN DATA AND GENERAL AND STANDARD NOTES, SEE SHEET 2 AND 13.

FOR EROSION CONTROL MEASURES, SEE ROADWAY PLANS. FOR SUBMITAL OF WORKING DRAWINGS, SEE SPECIAL PROVISIONS.

FOR FALSEWORK AND FORMWORK, SEE SPECIAL PROVISIONS.

FOR CRANE SAFETY, SEE SPECIAL PROVISIONS.

FOR GROUT FOR STRUCURES, SEE SPECIAL PROVISIONS.

FOUNDATION NOTES

STANDARD SPECIFICATIONS REFERENCED BELOW ARE USDOT FHA STANDARD SPECIFICATIONS FP-14.

FOR PILES, SEE SECTION 711 OF THE STANDARD SPECIFICATIONS.

PILES AT END BENT NO. 1 AND END BENT NO. 2 ARE DESIGNED FOR A FACTORED DRIVING RESISTANCE OF 79 TONS PER PILE.

DRIVE PILES AT END BENT NO. 1 AND END BENT NO. 2 TO A REQUIRED DRIVING RESISTANCE OF 122 TONS PER PILE.

STEEL H-PILE POINTS ARE REQUIRED FOR STEEL H-PILES AT END BENT NO. 1. AND END BENT NO. 2 FOR STEEL PILE POINTS, SEE SECTION 771 OF THE STANDARD SPECIFICATIONS.

IT HAS BEEN ESTIMATED THAT A HAMMER WITH AN EQUIVALENT RATED ENERGY IN THE RANGE OF 30 TO 50 FT-KIPS PER BLOW WILL BE REQUIRED TO DRIVE PILES AT END BENT NO. 1 AND END BENT NO. 2. THIS ESTIMATED ENERGY DOES NOT RELEASE THE CONTRACTOR FROM PROVIDING DRIVING EQUIPMENT IN ACCORDANCE WITH SECTION 711 OF THE STANDARD SPECIFICATIONS.


TESTING THE FIRST PRODUCTION PILE ON EITHER END BENT 1 OR END BENT 2 WITH THE PDA DURING DRIVING, RESTRIKING, OR REDRIVING IS REQUIRED. FOR PDA TESTING, SEE SECTION 711 OF THE STANDARD SPECIFICATIONS.

DRIVE PILES OF END BENTS 1 AND 2 TO A FINAL EMBEDMENT OF NO LESS THAN 15 FEET BELOW BOTTOM OF PILE CAP.

					TOT	AL BILL	_ OF MA	TERIAL				
	PRES COM	X 3'-3" TRESSED NCRETE BEAMS	ELASTOMERIC BEARINGS	CONCRETE PARAPET		12 X 53 EL PILES		REINFORCING STEEL	RIP RAP (CLASS II)	PILE DRIVING EQUIPMENT SETUP FOR HP 12×53 STEEL PILES	PILE POINTS	PDA
	NO.	LIN. FT.	EACH	LIN. FT.	NO.	LIN. FT	CU. YARDS	LBS.	TON	EACH	EACH	
SUPERSTRUCTURE	6	600		200								
END BENT 1			6		4	280	12.6	2298	1 4	4	4	1
END BENT 2			6		4	280	12.6	2298	17	4	4	
TOTAL	6	600	12	200	8	560	25.2	4596	31	8	8	1

PROJECT NO. CPS21075 RICHLAND STATION: 104+10.00

RICHLAND COUNTY



8/3/2022 DOCUMENT NOT CONSIDERE FINAL UNLESS ALL Signatures completed

GENERAL NOTES

REVISIONS SHEET NO. DATE: DATE: NO. BY:

_ DATE : ____

_ DATE : ___

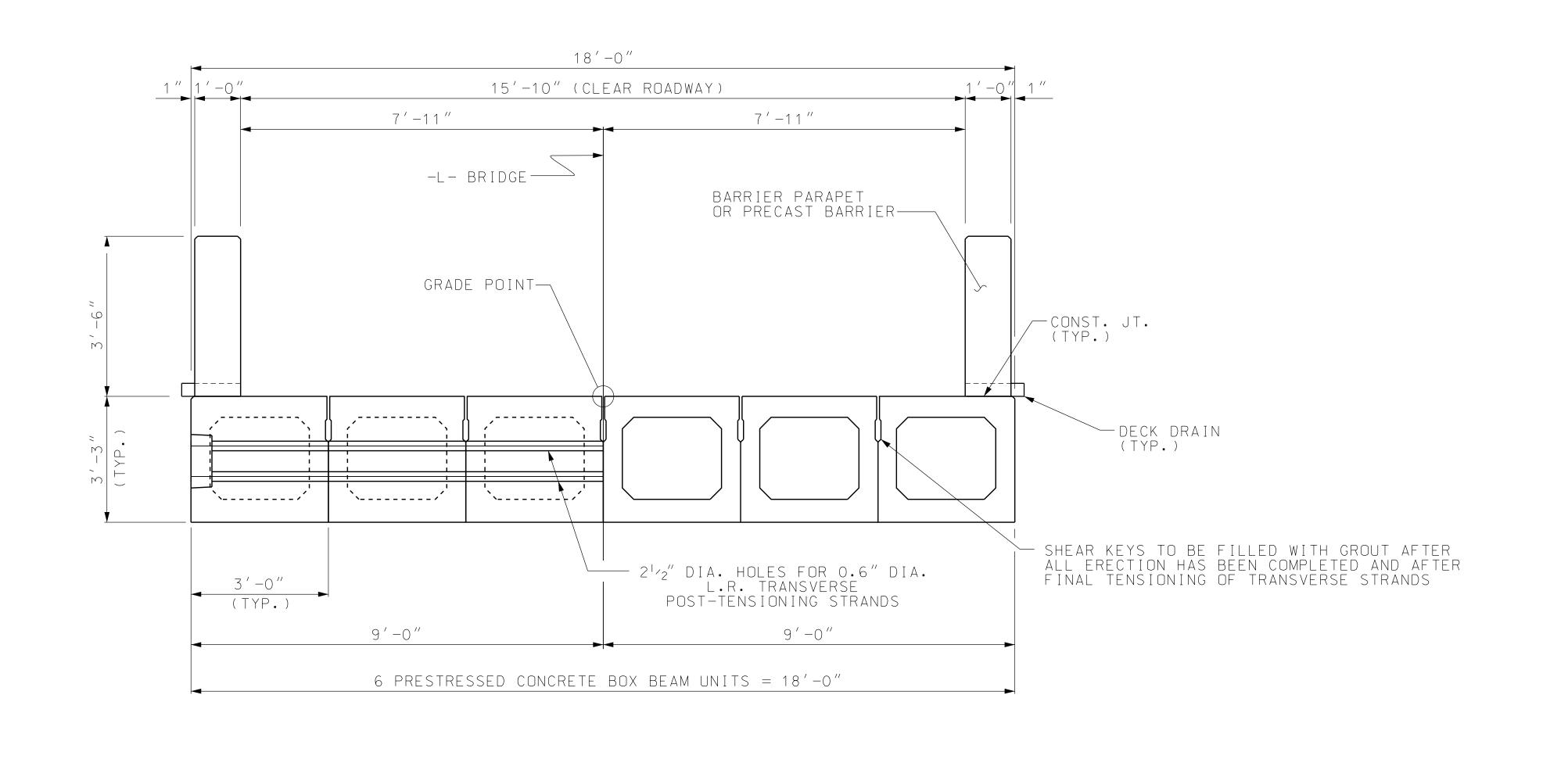
J. Baker

D. Staton

CHECKED BY :____

DESIGN ENGINEER OF RECORD: ____

Jonathan AT JONATHAN-5590

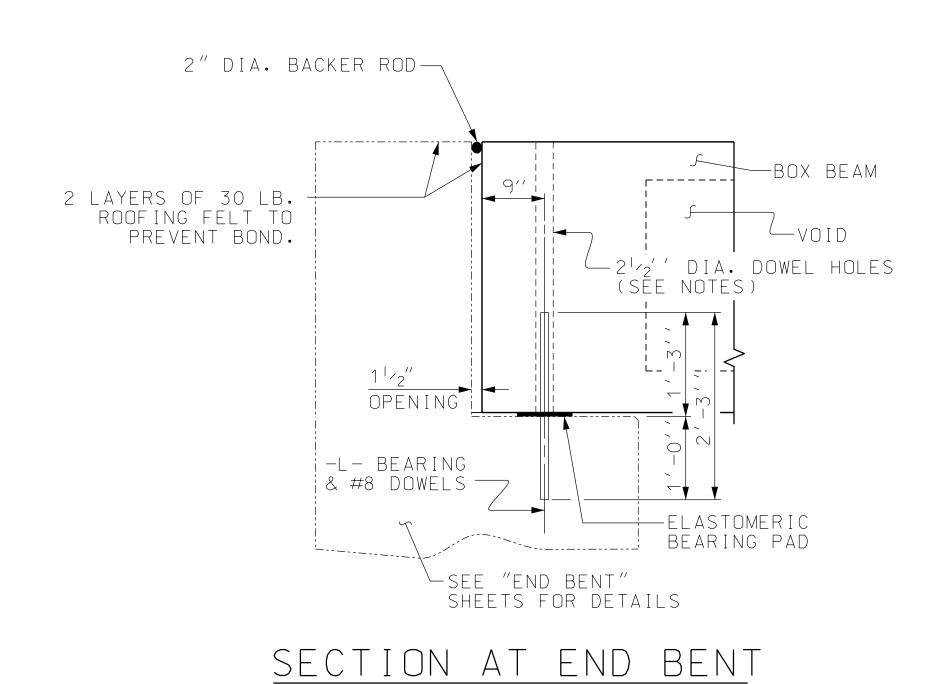


HALF SECTION

THROUGH VOIDS

TYPICAL SECTION

FIXED END



PERMITTED THREADED INSERT CAST IN OUTSIDE FACE OF EXTERIOR UNIT AND RECESSED 3/8". SIZE TO BE DETERMINED BY CONTRACTOR.

THREADED INSERT DETAIL

NOTES

ALL PRESTRESSING STRANDS SHALL BE 7-WIRE LOW RELAXATION GRADE 270 STRANDS AND SHALL CONFORM TO AASHTO M203 EXCEPT FOR SAMPLING REQUIREMENTS WHICH SHALL BE IN ACCORDANCE WITH THE STANDARD SPECIFICATIONS.

ALL REINFORCING STEEL CAST WITH THE BOX BEAM SECTIONS SHALL BE GRADE 60 AND SHALL BE INCLUDED IN THE UNIT PRICE BID FOR PRESTRESSED CONCRETE BOX BEAMS.

FLAME CUTTING OF THE TRANSVERSE POST-TENSIONING STRAND IS NOT ALLOWED.

RECESSES FOR TRANSVERSE STRANDS SHALL BE GROUTED AFTER THE TENSIONING OF THE STRANDS.

THE 21/2" ~ DOWEL HOLES AT FIXED ENDS OF BOX BEAM SECTIONS SHALL BE FILLED WITH NON-SHRINK GROUT,

THE BACKER RODS SHALL CONFORM TO THE REQUIREMENTS OF TYPE M BOND BREAKER. SEE STANDARD SPECIFICATIONS.

THE TRANSFER OF LOAD FROM THE ANCHORAGES TO THE BOX BEAM UNIT SHALL BE DONE WHEN THE CONCRETE HAS REACHED A COMPRESSIVE STRENGTH OF NOT LESS THAN 6000 PSI.

PRESTRESSING STRANDS SHALL BE CUT FLUSH WITH THE BOX BEAM UNIT ENDS.

APPLY EPOXY PROTECTIVE COATING TO BOX BEAM UNIT ENDS.

VERTICAL GROOVED CONTRACTION JOINTS, 1/2' IN DEPTH, SHALL BE TOOLED IN ALL EXPOSED FACES OF THE BARRIER RAIL.
A VERTICAL CONTRACTION JOINT SHALL BE
LOCATED AT EACH THIRD POINT BETWEEN BARRIER RAIL EXPANSION JOINTS, ONLY ONE CONTRACTION JOINT IS REQUIRED

AT MIDPOINT OF BARRIER RAIL SEGMENTS LESS THAN 20 FEET IN LENGTH AND NO CONTRACTION JOINTS ARE REQUIRED FOR THOSE SEGMENTS LESS THAN 10 FEET IN LENGTH.

THE LOCATION OF THE VOID DRAINS MAY BE SHIFTED SLIGHTLY WHERE NECESSARY TO CLEAR PRESTRESSING STRANDS OR TRANSVERSE REINFORCING STEEL.

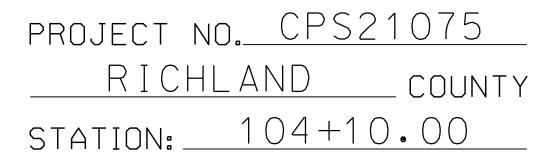
FOR GROUT FOR STRUCTURES, SEE SPECIAL PROVISIONS.

THE PERMITTED THREADED INSERTS ARE DETAILED AS AN OPTION FOR THE CONTRACTOR TO ATTACH FALSEWORK AND FORMWORK DURING CONSTRUCTION.

THE PERMITTED THREADED INSERTS IN THE EXTERIOR UNITS SHALL BE SIZED BY THE CONTRACTOR, SPACED AT 4'-0" CENTERS AND GALVANIZED. STAINLESS STEEL THREADED INSERTS MAY BE USED AS AN ALTERNATE.

THE PERMITTED THREADED INSERTS SHALL BE GROUTED BY THE CONTRACTOR IMMEDIATELY FOLLOWING REMOVAL OF THE FALSEWORK.

THE COST OF THE PERMITTED THREADED INSERTS SHALL BE INCLUDED IN THE PRICE BID FOR THE PRECAST UNITS.





License No. C-4307

SHEET 1 OF 5

RICHLAND COUNTY STANDARD

3'-0" X 3'-3" BOX BEAM UNIT

REVISIONS SHEET NO. S-4 DATE: DATE: NO. BY: DOCUMENT NOT CONSIDERE TOTAL SHEETS FINAL UNLESS ALL Signatures completed

Jonathan AT JONATHAN-5590

_ DATE : ____

_ DATE : _____

J. Baker

D. Staton

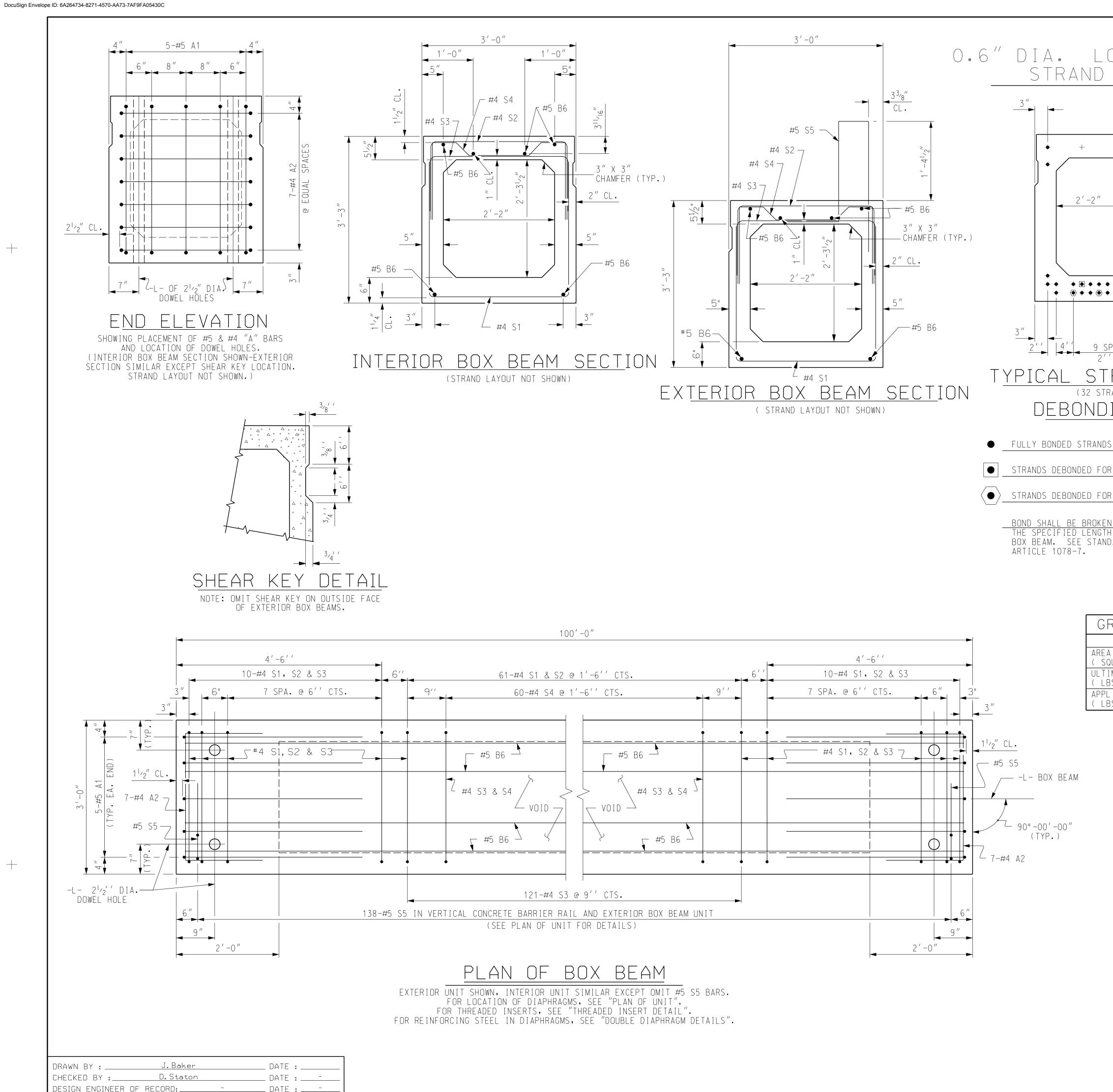
DRAWN BY :

CHECKED BY :_

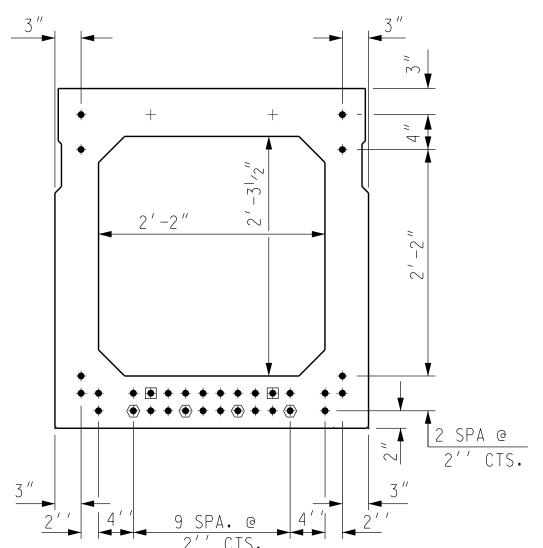
DESIGN ENGINEER OF RECORD: ___

HALF SECTION

AT INTERMEDIATE DIAPHRAGMS





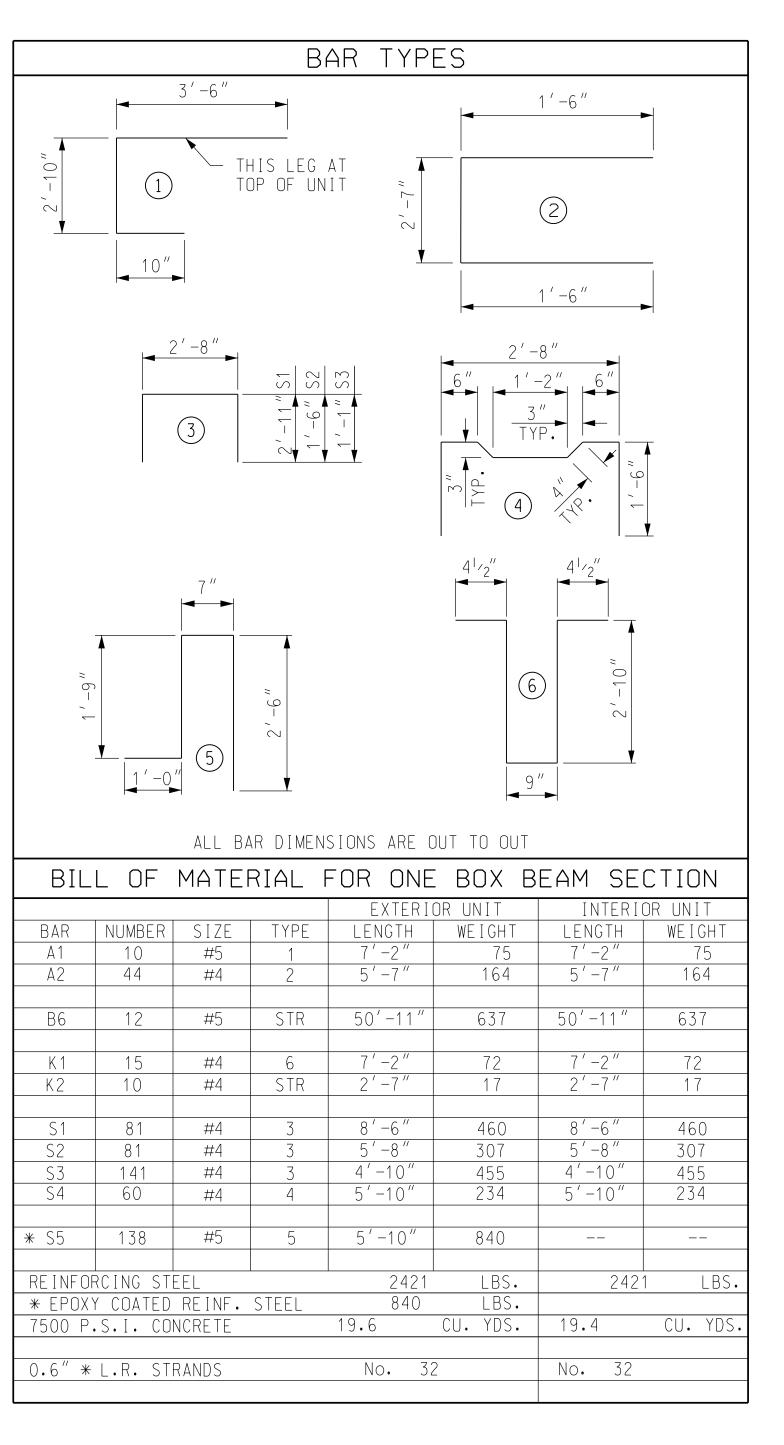


STRAND LOCATION (32 STRANDS REQUIRED) DEBONDING LEGEND


- STRANDS DEBONDED FOR 4'-0" FROM END OF GIRDER
- STRANDS DEBONDED FOR 12'-0" FROM END OF GIRDER

BOND SHALL BE BROKEN ON STRANDS AS SHOWN FOR THE SPECIFIED LENGTH FROM EACH END OF THE BOX BEAM. SEE STANDARD SPECIFICATIONS

GRADE 270 S	STRANDS
	0.6" * L.R.
AREA (SQUARE INCHES)	0.217
ULTIMATE STRENGTH (LBS, PER STRAND)	58,600
APPLIED PRESTRESS (LBS. PER STRAND)	43,950



PROJECT NO. CPS21075 RICHLAND COUNTY 104+10.00 STATION: _

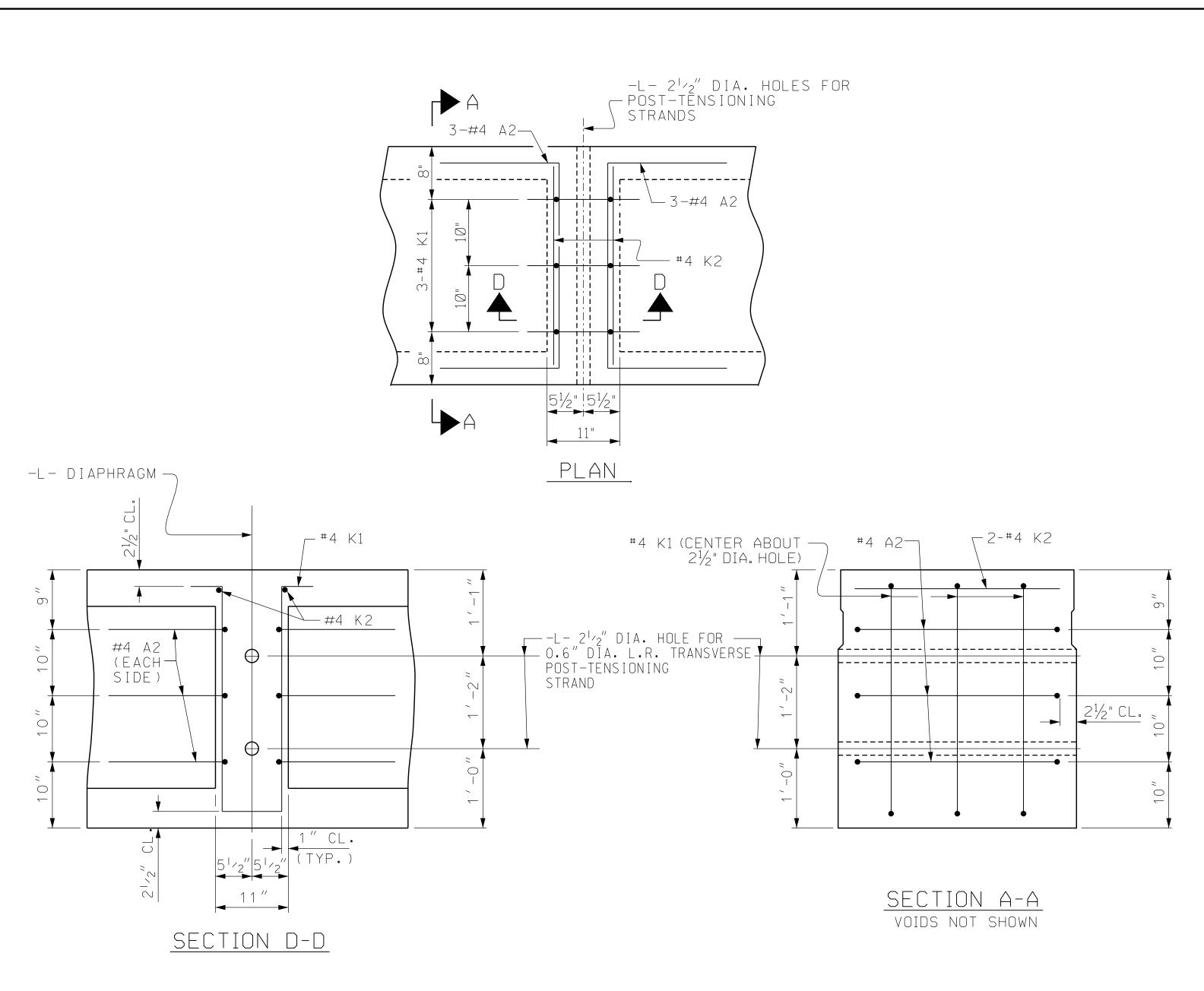


License No. C-4307

RICHLAND COUNTY

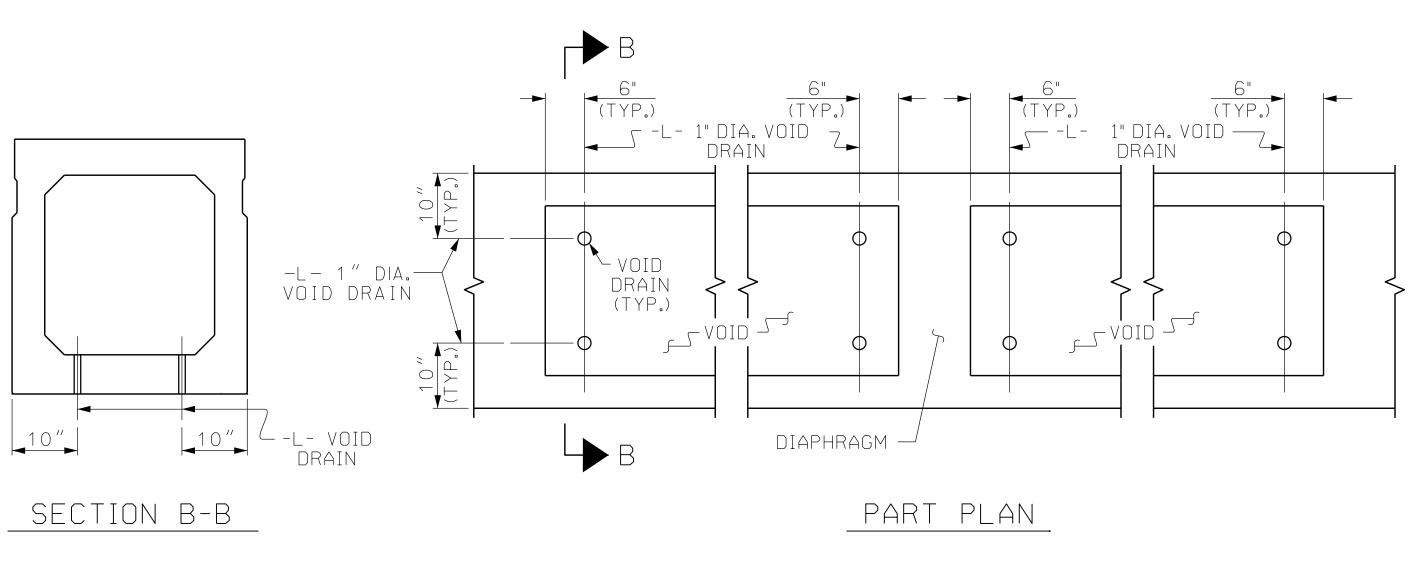
REVISIONS SHEET NO. S-6 DATE: DATE: NO. BY: DOCUMENT NOT CONSIDERE TOTAL SHEETS FINAL UNLESS ALL Signatures completed

Jonathan AT JONATHAN-5590



DOUBLE DIAPHRAGM DETAILS

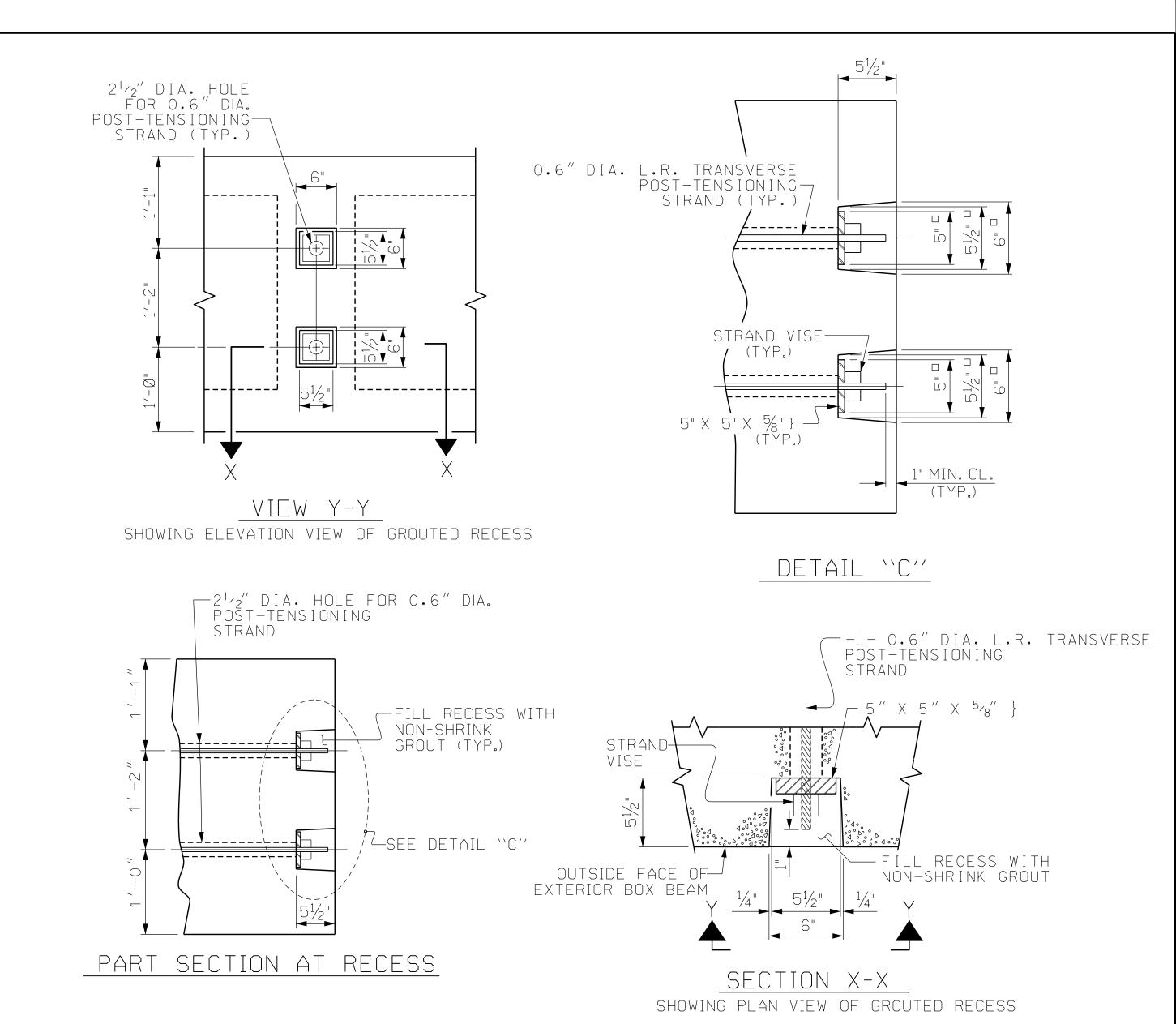
#4 ''S'' BARS NOT SHOWN. #4 ''S'' BARS MAY BE SHIFTED SLIGHTLY TO CLEAR $2\frac{1}{2}$ " DIA. HOLE.



VOID DRAIN DETAILS

(DIMENSIONS SHOWN ARE TYPICAL FOR EACH VOID)

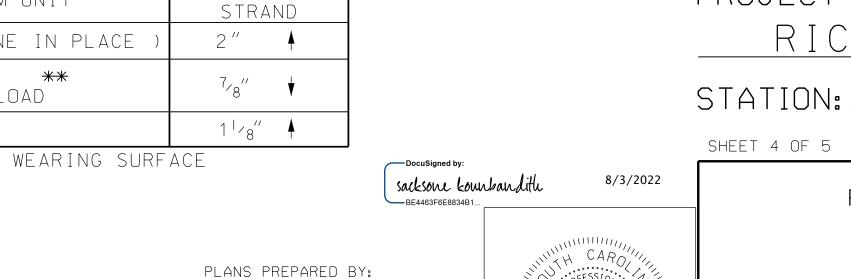
J.Baker _ DATE : ___ D. Staton CHECKED BY :_ _ DATE : _____ DESIGN ENGINEER OF RECORD:___



GROUTED RECESS DETAIL AT POST-TENSIONED STRANDS EXTERIOR BOX BEAM

DEAD LOAD DEFLECTION AN	ND CAMBER
	$3'-0'' \times 3'-3''$
100' BOX BEAM UNIT	0.6" DIA. L.R. Strand
CAMBER (SLAB ALONE IN PLACE)	2"
DEFLECTION DUE TO ** SUPERIMPOSED DEAD LOAD	7 _{∕8} ″ ♦
FINAL CAMBER	1 1/8"

** INCLUDES FUTURE WEARING SURFACE



CAROLINA

Assoc., PC

Iransportation / Engineers &

License No. C-4307

3600 Arco Corprate drive, Suite 135 Charlotte Nc 28273 (980) 722-6065 www.carolina_TEA.com

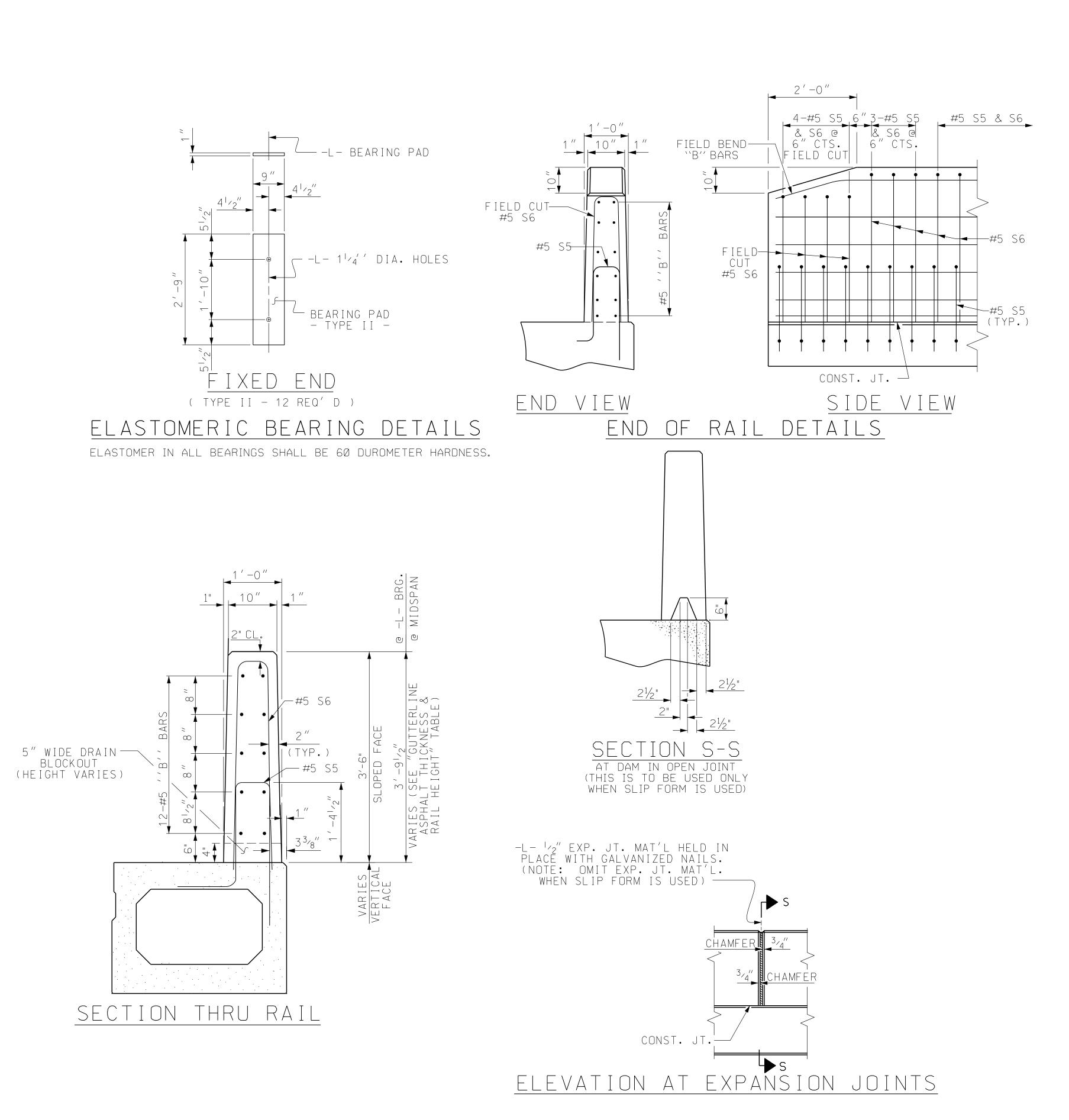
PROJECT NO. CPS21075 RICHLAND COUNTY 104+10.00

STATION: _

RICHLAND COUNTY STANDARD $3'-0'' \times 3'-3''$ BOX BEAM UNIT

REVISIONS SHEET NO. S-7 DATE: DATE: DOCUMENT NOT CONSIDERED FINAL UNLESS ALL SIGNATURES COMPLETED

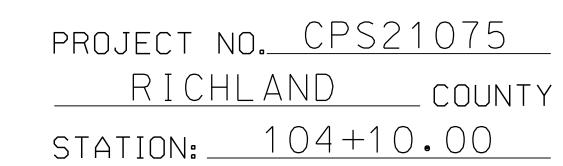
47 of 226




VERTICAL CONCRETE BARRIER RAIL DETAILS

BOX BEAM UNITS REQUIRED TOTAL LENGTH NUMBER LENGTH EXTERIOR B.B. 100′-0″ 200′-0″ 100′-0″ INTERIOR B.B. 400′-0″ TOTAL 600′-0″

BILL OF MATERIAL FOR VERTICAL CONCRE	TE (BARF	RIER	RAIL
BARS PER PAIR OF EXTERIOR UNITS	SIZE	TYPE	LENGTH	WEIGHT
100' UNIT				
* B12 96	#5	STR	24'-7"	2461
* S6 276	#5	1	7'-2"	2063
* EPOXY COATED REINFORCING STEEL		LBS.		4524
CLASS AA CONCRETE		CU.YDS	·) •	25.9
TOTAL VERTICAL CONCRETE BARRIER RAIL		LN. FT	•	200.0





License No. C-4307

RICHLAND COUNTY SUPERSTRUCTURE

REVISIONS SHEET NO. S-8 DATE: DATE: NO. BY: DOCUMENT NOT CONSIDERED
FINAL UNLESS ALL
SIGNATURES COMPLETED

D. Staton CHECKED BY :_ _ DATE : ______ DESIGN ENGINEER OF RECORD:____

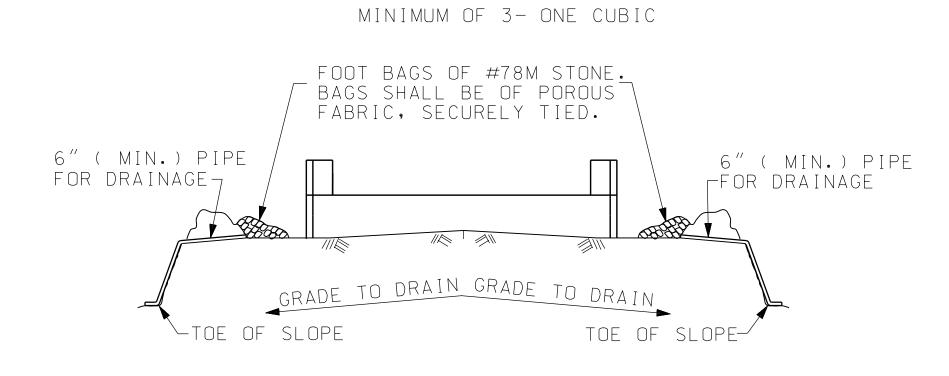
_ DATE : ___

J. Baker

DRAWN BY :

SHEET NO. S-9

DocuSign Envelope ID: 6A264734-8271-4570-AA73-7AF9FA05430C NOTES STIRRUPS IN CAP MAY BE SHIFTED AS NECESSARY TO CLEAR DOWELS. FOR PILE SPLICE DETAILS, SEE SHEET 11. __WP #2 FOR WING DETAILS, SEE SHEET 12. STA. 106+01.56 -L- BRIDGE -L- CAP S1 DOWELS—
(TYP.) - ALLOWABLE CONSTRUCTION -END BRIDGE STA. 106+00.00 -L- BEARING — FILL— FACE JOINT & S1 DOWELS ·==,-== ---1---___l=_. -------1" ELASTOMERIC BEARING SEE SH. 11 2" | 1'-0" FRONT_] FACE 1'-10"1'-2" (TYP.)(TYP.) -L- BENT -L- HP 12 X 53 PILES 1 1/2" EXPANSION — JOINT MATERIAL 90° 00′ 00″ — (TYP.) 10′-31/2″ 10′-31/2″ 6′-0″ 20'-7" 6′-0″ 32′-7″ PLAN -L- BRIDGE -L- CAP 16-#5 B1 (MATCH B3 & B4) A **4** EL. 107.66 #5 B2-— S1 (TYP.) ALLOWABLE — CONSTRUCTION JOINT EL. 104.33 PILE CUTTOFF EL. 102.58 PROJECT NO. CPS21075 EL. 101.33 ∟#5 A4 RICHLAND A **4** COUNTY └- 4*-#*9 3" (TYP.) 10'' MAX. = 5'-6''2-#6 S3 (TYP.) 104+10.00 STATION: _ 3-#5 B4 #5 B3 — — 3*-*#4 S2 (OVER PILES) e 6" CTS. SHEET 2 OF 4 (TYP.) sacksone kounbandith 8/3/2022 RICHLAND COUNTY HP 12 X 53 STEEL PILES - 4 SPA. @ 5'-6'' = 16'-6''2'-01/2" PLANS PREPARED BY: SUBSTRUCTURE **CAROLINA** Transportation Engineers & END BENT No. 2 Assoc., PC 3600 Arco Corprate drive, Suite 135 Charlotte Nc 28273 (980) 722-6065 www.carolina_TEA.com ELEVATION FOR SECTION A-A, SEE SHEET 11. REVISIONS SHEET NO. S-10 License No. C-4307 J.Baker DATE: DATE: NO. BY: _ DATE : ___ DOCUMENT NOT CONSIDERED FINAL UNLESS ALL SIGNATURES COMPLETED DRAWN BY : __ D. Staton CHECKED BY :__ _ DATE : _____ DESIGN ENGINEER OF RECORD:___ 50 of 226

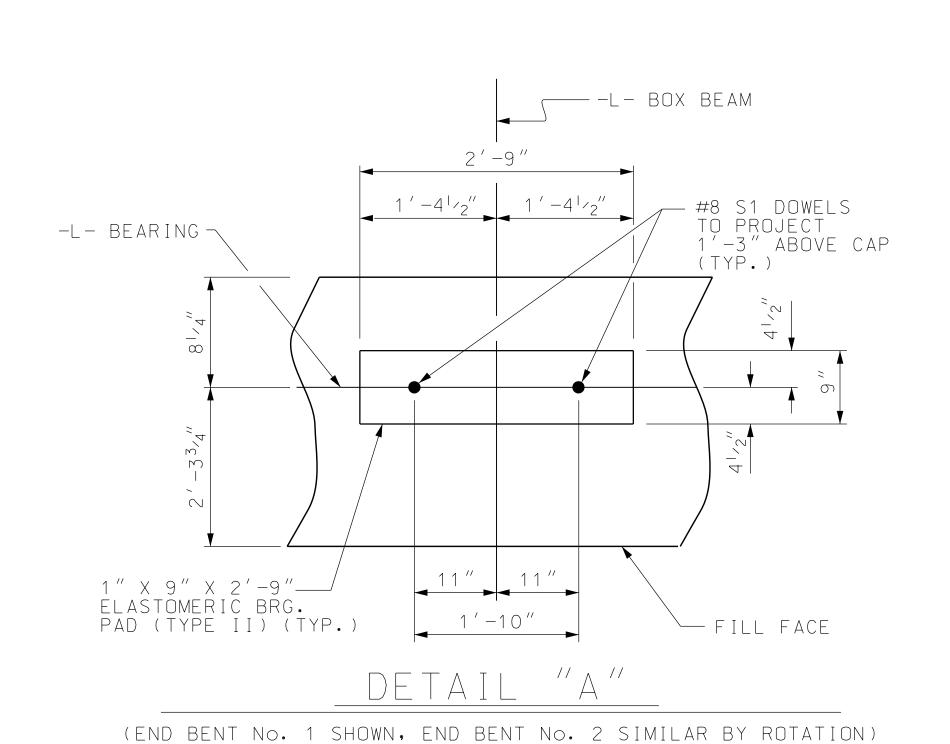


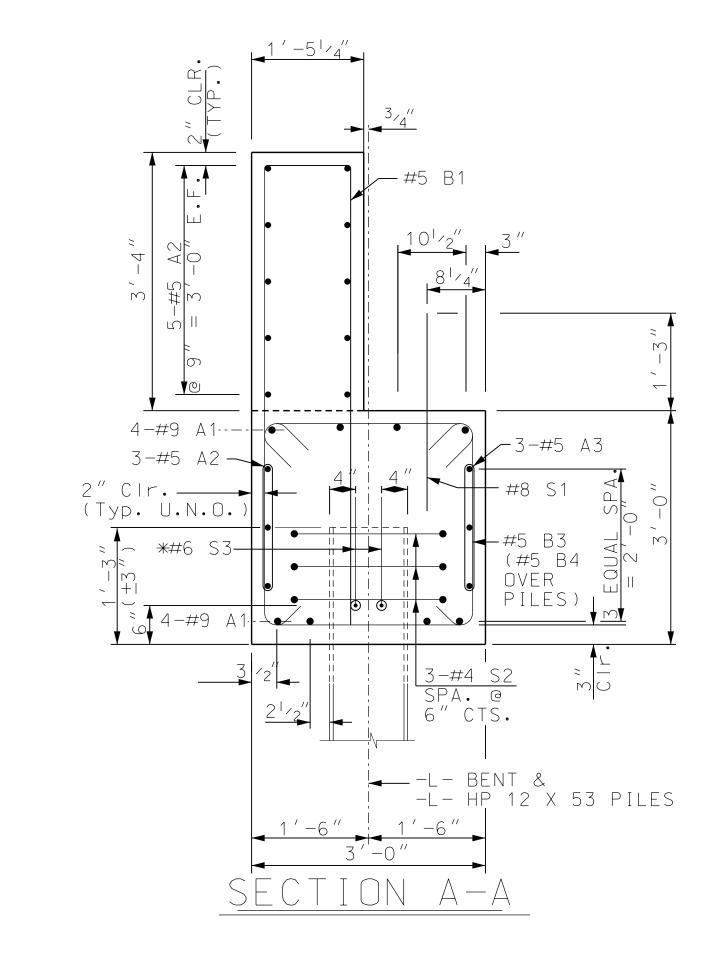
BAGGED STONE AND PIPE SHALL BE PLACED IMMEDIATELY AFTER COMPLETION OF END BENT EXCAVATION. PIPE MAY BE EITHER CONCRETE, CORRUGATED STEEL, CORRUGATED ALUMINUM ALLOY, OR CORRUGATED PLASTIC. PERFORATED PIPE WILL NOT BE ALLOWED.

BAGGED STONE SHALL REMAIN IN PLACE UNTIL THE ENGINEER DIRECTS THAT IT BE REMOVED. THE CONTRACTOR SHALL REMOVE AND DISPOSE OF SILT ACCUMULATIONS AT BAGGED STONE WHEN SO DIRECTED BY THE ENGINEER. BAGS SHALL BE REMOVED AND REPLACED WHENEVER THE ENGINEER DETER-MINES THAT THEY HAVE DETERIORATED AND LOST THEIR EFFECTIVENESS.

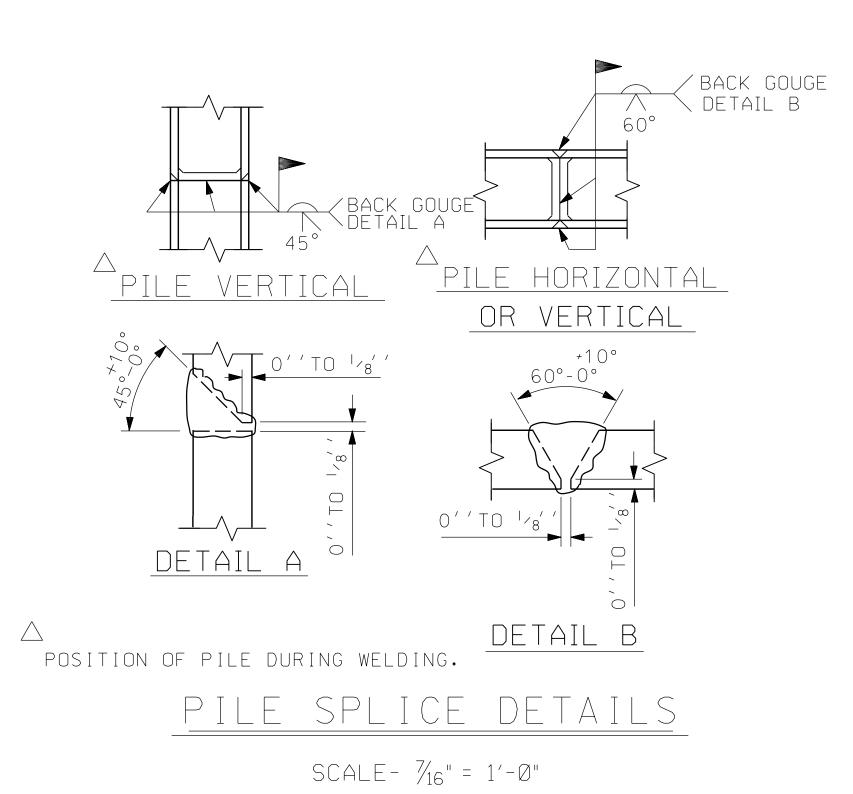
NO SEPARATE PAYMENT WILL BE MADE FOR THIS WORK AND THE ENTIRE COST OF THIS WORK SHALL BE INCLUDED IN THE UNIT CONTRACT PRICE BID FOR THE SEVERAL PAY ITEMS.

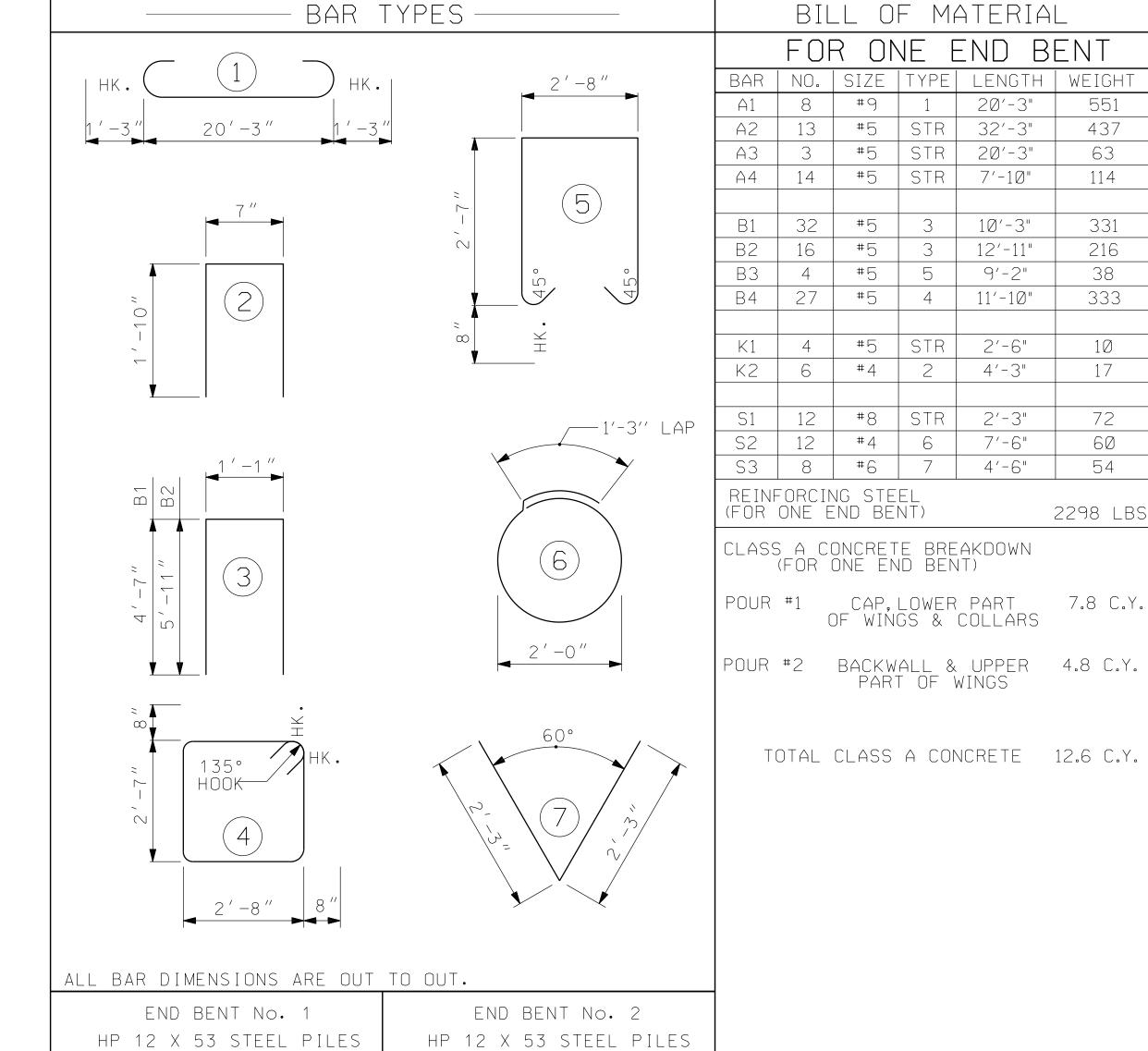
TEMPORARY DRAINAGE AT END BENT

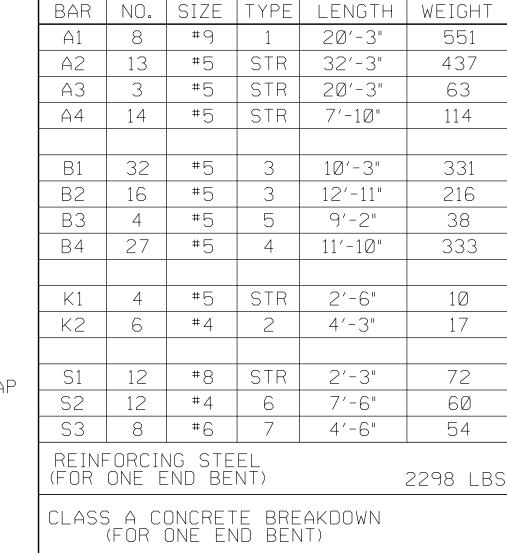










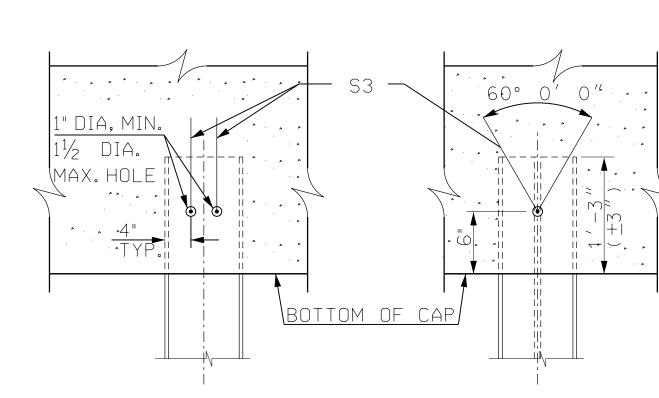


BILL OF MATERIAL

FOR ONE END BENT

POUR #1 CAP, LOWER PART 7.8 C.Y. OF WIŃGS & COLLARS

TOTAL CLASS A CONCRETE 12.6 C.Y.




NO: 4 LIN. FT.= 280 NO: 4

PILE ANCHORAGE DETAIL

License No. C-4307

PROJECT NO. CPS21075 RICHLAND COUNTY 104+10.00 STATION: _



LIN. FT.= 280

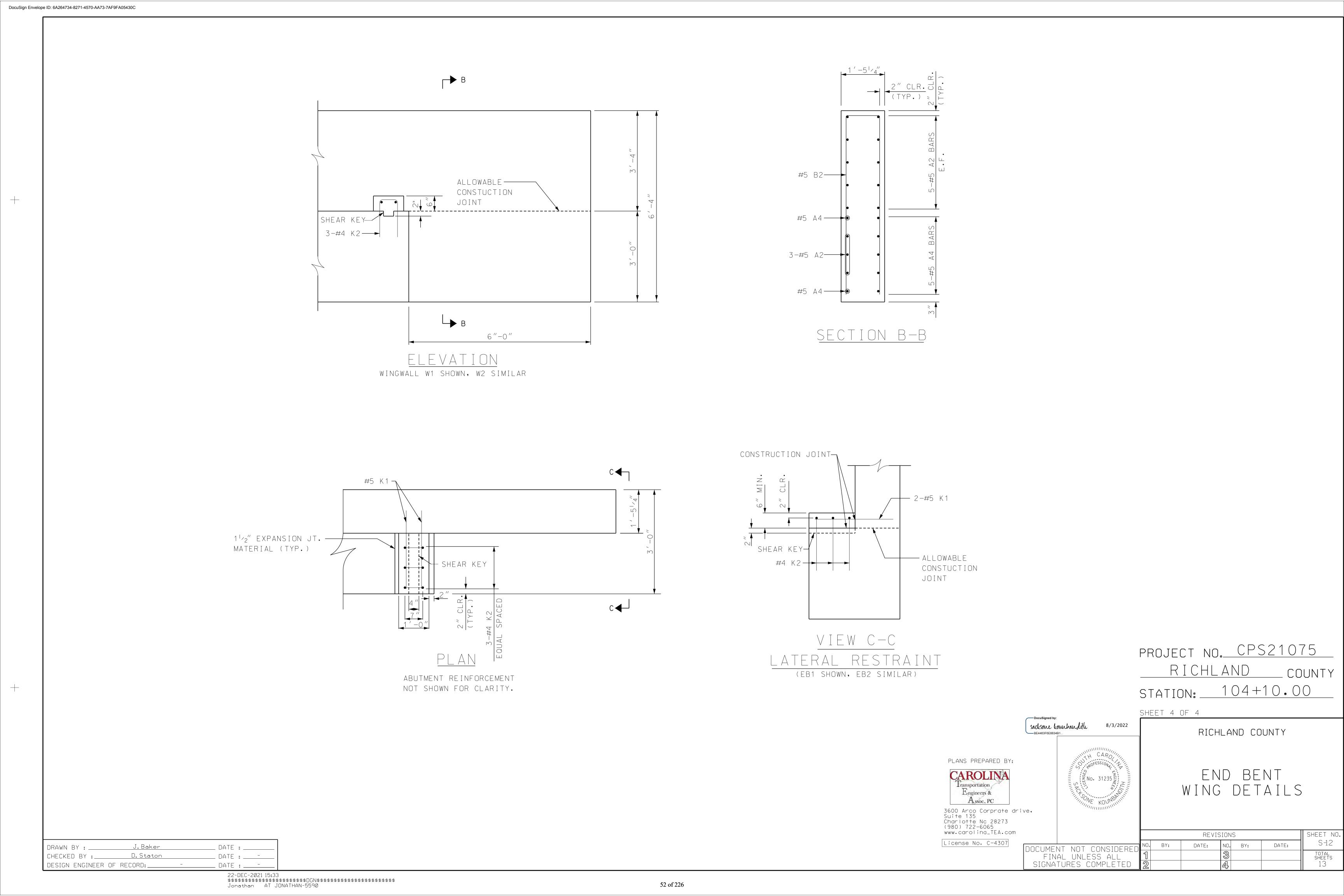
BENT NO. 1 DETAILS

RICHLAND COUNTY

REVISIONS SHEET NO. S-11 DATE: DATE: DOCUMENT NOT CONSIDERE FINAL UNLESS ALL SIGNATURES COMPLETED

J.Baker _ DATE : ___ DRAWN BY : D. Staton CHECKED BY :_ DATE : ___ ESIGN ENGINEER OF RECORD: ___

Jonathan AT JONATHAN-5590



STANDARD NOTES

DESIGN DATA:

A.A.S.H.T.O. (CURRENT) SEE PLANS LIVE LOAD -----SEE A.A.S.H.T.O. STRESS IN EXTREME FIBER OF STRUCTURAL STEEL - AASHTO M270 GRADE 36 - 20,000 LBS.PER SQ.IN. - AASHTO M270 GRADE 50W - 27,000 LBS. PER SQ. IN. - AASHTO M270 GRADE 50 - 27,000 LBS. PER SQ. IN. REINFORCING STEEL IN TENSION - GRADE 60 - - 24,000 LBS. PER SQ. IN. CONCRETE IN COMPRESSION - - - - - - - - -1,200 LBS.PER SQ.IN. CONCRETE IN SHEAR ------SEE A.A.S.H.T.O. STRUCTURAL TIMBER - TREATED OR UNTREATED EXTREME FIBER STRESS - - - 1,800 LBS. PER SQ. IN. COMPRESSION PERPENDICULAR TO GRAIN OF TIMBER - - - - 375 LBS. PER SQ. IN. EQUIVALENT FLUID PRESSURE OF EARTH - - - - 30 LBS.PER CU.FT.

MATERIAL AND WORKMANSHIP:

EXCEPT AS MAY OTHERWISE BE SPECIFIED ON PLANS OR IN THE SPECIAL PROVISIONS, ALL MATERIAL AND WORKMANSHIP SHALL BE IN ACCORDANCE WITH THE 2018 "STANDARD SPECIFICATIONS FOR ROADS AND STRUCTURES" OF THE N. C. DEPARTMENT OF TRANSPORTATION.

STEEL SHEET PILING FOR PERMANENT OR TEMPORARY APPLICATIONS SHALL BE HOT ROLLED.

CONCRETE:

UNLESS OTHERWISE REQUIRED ON PLANS, CLASS A CONCRETE SHALL BE USED FOR ALL PORTIONS OF ALL STRUCTURES WITH THE EXCEPTION THAT: CLASS AA CONCRETE SHALL BE USED IN BRIDGE SUPERSTRUCTURES, ABUTMENT BACKWALLS, AND APPROACH SLABS; AND CLASS B CONCRETE SHALL BE USED FOR SLOPE PROTECTION AND RIP RAP.

CONCRETE CHAMFERS:

UNLESS OTHERWISE NOTED ON THE PLANS, ALL EXPOSED CORNERS ON STRUCTURES SHALL BE CHAMFERED 3/4" WITH THE FOLLOWING EXCEPTIONS: TOP CORNERS OF CURBS MAY BE ROUNDED TO 11/2" RADIUS WHICH IS BUILT INTO CURB FORMS; CORNERS OF TRANSVERSE FLOOR EXPANSION JOINTS SHALL BE ROUNDED WITH A 1/4" FINISHING TOOL UNLESS OTHERWISE REQUIRED ON PLANS; AND CORNERS OF EXPANSION JOINTS IN THE ROADWAY FACES AND TOPS OF CURBS AND SIDEWALKS SHALL BE ROUNDED TO A 1/4" RADIUS WITH A FINISHING STONE OR TOOL UNLESS OTHERWISE REQUIRED ON PLANS.

DOWELS:

DOWELS WHEN INDICATED ON PLANS AS FOR CULVERT EXTENSIONS, SHALL BE EMBEDDED AT LEAST 12" INTO THE OLD CONCRETE AND GROUTED INTO PLACE WITH 1:2 CEMENT MORTAR.

EXISTING BRIDGE REMOVAL:

SEE SCDOT STANDARD SPECIFICATION 202.4.2 REMOVAL AND DISPOSAL OF EXISTING BRIDGE. REMOVE ALL TIMBER PILES. ANY PILE THAT CANNOT BE REMOVED WILL BE CUT OFF BELOW NORMAL HIGH WATER.

ALLOWANCE FOR DEAD LOAD DEFLECTION, SETTLEMENT, ETC. IN CASTING SUPERSTRUCTURES:

BRIDGES SHALL BE BUILT ON THE GRADE OR VERTICAL CURVE SHOWN ON PLANS. SLABS, CURBS AND PARAPETS SHALL CONFORM TO THE GRADE OR CURVE.

ALL DIMENSIONS WHICH ARE GIVEN IN SECTION AND ARE AFFECTED BY DEAD LOAD DEFLECTIONS ARE DIMENSIONS AT CENTER LINE OF BEARING UNLESS OTHERWISE NOTED ON PLANS. IN SETTING FORMS FOR STEEL BEAM BRIDGES AND PRESTRESSED CONCRETE GIRDER BRIDGES, ADJUSTMENTS SHALL BE MADE DUE TO THE DEAD LOAD DEFLECTIONS FOR THE ELEVATIONS SHOWN. WHERE BLOCKS ARE SHOWN OVER BEAMS FOR BUILDING UP TO THE SLAB, THE VERTICAL DIMENSIONS OF THE BLOCKS SHALL BE ADJUSTED BETWEEN BEARINGS TO COMPENSATE FOR DEAD LOAD DEFLECTIONS, VERTICAL CURVE ORDINATE, AND ACTUAL BEAM CAMBER. WHERE BOTTOM OF SLAB IS IN LINE WITH BOTTOM OF TOP FLANGES, DEPTH OF SLAB BETWEEN BEARINGS SHALL BE ADJUSTED TO COMPENSATE FOR DEAD LOAD DEFLECTION, VERTICAL CURVE ORDINATE, AND ACTUAL BEAM CAMBER.

IN SETTING FALSEWORK AND FORMS FOR REINFORCED CONCRETE SPANS, AN ALLOWANCE SHALL BE MADE FOR DEAD LOAD DEFLECTIONS, SETTLEMENT OF FALSEWORK, AND PERMANENT CAMBER WHICH SHALL BE PROVIDED FOR IN ADDITION TO THE ELEVATIONS SHOWN. AFTER REMOVAL OF THE FALSEWORK, THE FINISHED STRUCTURES SHALL CONFORM TO THE PROFILE AND ELEVATIONS SHOWN ON THE PLANS AND CONSTRUCTION ELEVATIONS FURNISHED BY THE ENGINEER.

DETAILED DRAWINGS FOR FALSEWORK OR FORMS FOR BRIDGE SUPERSTRUCTURE AND ANY STRUCTURE OR PARTS OF A STRUCTURE AS NOTED ON THE PLANS SHALL BE SUBMITTED TO THE ENGINEER FOR APPROVAL BEFORE CONSTRUCTION OF THE FALSEWORK OR FORMS IS STARTED.

REINFORCING STEEL:

ALL REINFORCING STEEL SHALL BE DEFORMED. DIMENSIONS RELATIVE TO PLACEMENT OF REINFORCING ARE TO CENTERS OF BARS UNLESS OTHERWISE INDICATED IN THE PLANS. DIMENSIONS ON BAR DETAILS ARE TO CENTERS OF BARS OR ARE OUT TO OUT AS INDICATED ON PLANS.

WIRE BAR SUPPORTS SHALL BE PROVIDED FOR REINFORCING STEEL WHERE INDICATED ON THE PLANS. WHEN BAR SUPPORT PIECES ARE PLACED IN CONTINUOUS LINES, THEY SHALL BE SO PLACED THAT THE ENDS OF THE SUPPORTING WIRES SHALL BE LAPPED TO LOCK LEGS ON ADJOINING PIECES.

STRUCTURAL STEEL:

AT THE CONTRACTOR'S OPTION, HE MAY SUBSTITUTE $\frac{7}{8}$ " SHEAR STUDS FOR THE $\frac{3}{4}$ " STUDS SPECIFIED ON THE PLANS. THIS SUBSTITUTION SHALL BE MADE AT THE RATE OF $\frac{3}{6}$ " STUDS FOR 4 - $\frac{3}{4}$ " STUDS, AND STUD SPACING CHANGES SHALL BE MADE AS NECESSARY TO PROVIDE THE SAME EQUIVALENT NUMBER OF $\frac{7}{8}$ " STUDS ALONG THE BEAM AS SHOWN FOR $\frac{3}{4}$ " STUDS BASED ON THE RATIO OF $\frac{3}{4}$ " STUDS FOR 4 - $\frac{3}{4}$ " STUDS. STUDS OF THE LENGTH SPECIFIED ON THE PLANS MUST BE PROVIDED. THE MAXIMUM SPACING SHALL BE 2'-0".

EXCEPT AT THE INTERIOR SUPPORTS OF CONTINUOUS BEAMS WHERE THE COVER PLATE IS IN CONTACT WITH BEARING PLATE, THE CONTRACTOR MAY, AT HIS OPTION, SUBSTITUTE FOR THE COVER PLATES DESIGNATED ON THE PLANS COVER PLATES OF THE EQUIVALENT AREA PROVIDED THESE PLATES ARE AT LEAST 5/16" IN THICKNESS AND DO NOT EXCEED A WIDTH EQUAL TO THE FLANGE WIDTH LESS 2" OR A THICKNESS EQUAL TO 2 TIMES THE FLANGE THICKNESS. THE SIZE OF FILLET WELDS SHALL CONFORM TO THE REQUIREMENTS OF THE CURRENT ANSI/AASHTO/AWS "BRIDGE WELDING CODE". ELECTROSLAG WELDING WILL NOT BE PERMITTED.

WITH THE SOLE EXCEPTION OF EDGES AT SURFACES WHICH BEAR ON OTHER SURFACES, ALL SHARP EDGES AND ENDS OF SHAPES AND PLATES SHALL BE SLIGHTLY ROUNDED BY SUITABLE MEANS TO A RADIUS OF APPROXIMATELY 1/16 INCH OR EQUIVALENT FLAT SURFACE AT A SUITABLE ANGLE PRIOR TO PAINTING, GALVANIZING, OR METALLIZING.

HANDRAILS AND POSTS:

METAL STANDARDS AND FACES OF THE CONCRETE END POSTS FOR THE METAL RAIL SHALL BE SET NORMAL TO THE GRADE OF THE CURB, UNLESS OTHERWISE SHOWN ON PLANS. THE METAL RAIL AND TOPS OF CONCRETE POSTS USED WITH THE ALUMINUM RAIL SHALL BE BUILT PARALLEL TO THE GRADE OF THE CURB.

METAL HANDRAILS SHALL BE IN ACCORDANCE WITH THE PLANS. RAILS SHALL BE AS MANUFACTURED FOR BRIDGE RAILING. CASTINGS SHALL BE OF A UNIFORM APPEARANCE. FINS AND OTHER DEFORMATIONS RESULTING FROM CASTING OR OTHERWISE SHALL BE REMOVED IN A MANNER SO THAT A UNIFORM COLORING OF THE COMPLETED CASTING SHALL BE OBTAINED. CASTINGS WITH DISCOLORATIONS OR OF MON-UNIFORM COLORING WILL NOT BE ACCEPTED. CERTIFIED MILL REPORTS ARE REQUIRED FOR METAL RAILS AND POSTS.

SPECIAL NOTES:

GENERALLY, IN CASE OF DISCREPANCY, THIS STANDARD SHEET OF NOTES SHALL GOVERN OVER THE SPECIFICATIONS, BUT THE REMAINDER OF THE PLANS SHALL GOVERN OVER NOTES HEREON, AND SPECIAL PROVISIONS SHALL GOVERN OVER ALL. SEE SPECIFICATIONS ARTICLE 105-4.

PROJECT NO. <u>CPS21075</u>

RICHLAND county

STATION: 104+10.00



ENGLISH
JANUARY, 1990

RICHLAND COUNTY

REVISIONS
OCUMENT NOT CONSIDERED FINAL UNLESS ALL SIGNATURES COMPLETED 2 4 4 SHEETS

13 SHEET NO. BY: DATE: NO. BY: DATE: TOTAL SHEETS
13 13



LEAD-BASED PAINT INVESTIGATION REPORT

RICHLAND COUNTY CONSERVATION COMISSION BRIDGE REPLACEMENT OVER MILL CREEK RICHLAND COUNTY, SOUTH CAROLINA

PREPARED FOR:



Carolina TEA C/O Mr. Kevin Gantt 3600 Arco Corporate Drive, Suite 135 Charlotte, North Carolina 28273

PREPARED BY:

F&ME Consultants 1825 Blanding Street Columbia, South Carolina 29201

November 18, 2021

Yes, lead was found.

X No, lead was not found.

F&ME Project No.: G6580.000

TABLE OF CONTENTS

Appen	dices	. 5
5.	Recommendations	۷.
4.	Investigation Results	۷.
3.	Introduction	.3
2.	LBP Background Information	.3
1.	Executive Summary	.1

Appendix A – Site Vicinity Map

Appendix B – Bridge Plan

Appendix C – XRF Data

Appendix D – Personnel Certifications



1. EXECUTIVE SUMMARY

This executive summary is intended as an overview for the convenience of the reader. This report should be reviewed in its entirety prior to making any decisions regarding this project.

F&ME Consultants (FME) has completed a Lead-Based Paint (LBP) Investigation on the Richland County Conservation Commission (RCCC) dirt road Bridge located in Richland County for Carolina TEA (Client). The investigation was performed on November 11, 2021, in anticipation of an on-alignment replacement of the existing Bridge. Appendix A – Site Vicinity Map is provided to show the location of the bridge. Appendix B – Bridge Plan, is provided to show the Bridge lay-out.

The scope of this LBP Investigation was to identify, analyze and assess the condition of LBP or coated building/structural components that will be affected by the planned demolition of the Bridge. The scope included both a visual evaluation of the physical condition of painted materials as well as quantitative testing of random suspect surfaces using an X-Ray Fluorescence (XRF) Portable Analyzer on the exterior of the building. The XRF documents the concentration of lead, if any, in the overall paint or coating. The exterior building components were scanned with a Viken XRF analyzer (Model # Pb200i, Serial #1888, Reference Date: 09/17/20) with a limit of detection (LOD) of 0.1 mg/cm².

LBP is regulated by multiple government agencies, and each requires different response actions when the concentration of lead exceeds specified thresholds. The Occupational Safety and Health Administration (OSHA) regulates worker exposure to lead dust, and as a result considers materials with any lead content to be a potential hazard. Furthermore, the South Carolina Department of Health and Environmental Control (SCDHEC) requires some materials found to contain greater than or equal to (≥) 0.7 mg/cm² lead to be disposed of at specialized waste facilities. Appendix C − XRF Data, is provided to present the data in a user-friendly format. Items in red text contain lead in concentrations regulated by SCDHEC and these materials must be addressed upon disposal. Items in blue and red text contain lead in concentrations that must be considered a potential for worker exposure by OSHA.

The results from the XRF quantitative testing of the bridge components indicate that no lead was present in paint and/or coatings in concentrations greater than or equal to (\geq) 0.7 mg/cm² on any of the bridge components tested. See Appendix B – General Building Plan, for the lay-out of the Bridge.

We appreciate the opportunity to assist you in this matter. If you have any questions or require additional information, please feel free to contact our office at (803) 254-4540.

Sincerely,

F&ME CONSULTANTS

Timothy Ross

S.C. Lead-Based Paint Inspector

EPA Certification No. LBP-I-I198705-1 (Exp. 02/21/22)

Glynn M. Ellen

Environmental Manager

2. LBP BACKGROUND INFORMATION

Housing and Urban Development (HUD) defines "LBP" as any coating that has a lead concentration of 1.0 milligrams of lead per square centimeter (1.0 mg/cm²) or greater, or if the lead concentration is greater than one half of a percent (> 0.5%) by weight. The Consumer Product Safety Commission (CPSC) currently considers paint to be lead-containing if the concentration of lead exceeds 90 ppm (0.009% by weight). In 1978, the CPSC banned the sale of LBP to consumers, and banned its application in areas where consumers have direct access to painted surfaces. Both the CPSC and HUD definitions of lead-containing paint are aimed at protecting the general population from exposure to lead in the residential setting.

In contrast, the mission of the Occupational Safety and Health Administration (OSHA) with respect to lead-containing paint is to protect workers during construction activities that may generate elevated airborne lead concentrations. OSHA states that construction work (including renovation, maintenance, and demolition) carried-out on structures coated with paint having lead concentrations lower than the HUD or CPSC can still result in airborne lead concentrations in excess of regulatory limits. For this reason, OSHA has not defined lead-containing paint, but states that paint having any measurable level of lead ($\geq 0.01 \, \text{mg/cm}^2$) may pose a substantial exposure hazard during construction work, depending upon the work performed. Therefore, in these situations, OSHA guidelines and safety procedures should be followed. By OSHA standards and regulations, the employer shall ensure that no employee is exposed to lead at concentrations greater than fifty micrograms per cubic meter of air (50 ug/m³) averaged over an 8-hour period.

Additionally, the South Carolina Department of Health and Environmental Control (SCDHEC) requires the use of specialized waste disposal sites if materials contain lead concentrations greater than or equal to (>) 0.7 mg/cm². It is imperative that these regulations be considered if any present or future replacement and/or demolition activities will impact LBP-containing bridge components.

3. INTRODUCTION

FME has completed a Lead-Based Paint (LBP) Investigation on the RCCC dirt road Bridge over Mill Creek in located Richland County, South Carolina. The scope of this LBP Investigation was to identify, analyze, and assess the condition of LBP or coated bridge components that may be affected by the bridge replacement activities. This investigation was performed on November 11, 2021, in anticipation of an on-alignment replacement of the existing Bridge.

The results, conclusions and recommendations from this investigation are representative of the conditions observed at the site on the date of the field inspection. FME does not assume responsibility for any changes in conditions or circumstances that occur after the inspection. Use of this document for bidding purposes is not recommended without prior consultation with FME. No other environmental issues are addressed in this report.



4. INVESTIGATION RESULTS

The existing bridge structure (~64'.6"L x 14'.6"W, inside curb to inside curb), is located on a dirt road and crosses over Mill Creek in Richland County, South Carolina. The construction date of the Bridge is unknown. The structure is a one (1) lane, four (4) span bridge constructed with a timber deck, and curbing. Each of the bridge deck spans are supported by two (2) horizontal steel beams which are supported by timber piles and bent caps. End bents are also constructed with timber piles and bent caps which are mostly covered with soil. The bridge approach at each end of the bridge consist of a one lane dirt



Photo 1 – RCCC Dirt Road Bridge, Richland County, South Carolina.

roadway. Refer to Appendix A – Site Vicinity Map, for the location of the structure

Our LBP Investigation sampling protocol consisted of randomly selecting bridge components on the subject bridge and scanning them with our Viken XRF analyzer (Model # Pb200i, Serial #1888, Reference Date: 09/17/20) with a limit of detection (LOD) of 0.1 mg/cm².

The investigation revealed that no bridge components tested positive for lead in concentrations greater than or equal to (\geq) 0.7 mg/cm². For more information regarding the specific descriptions and locations of the items that were scanned, refer to the Appendix C – Summary of XRF Data. On the XRF Data Table, items in Blue text contain lead in concentrations that must be considered a potential for worker exposure by OSHA. Appendix D includes the inspector's EPA lead-based paint inspector certification.

5. RECOMMENDATIONS

The investigation revealed that no building components tested positive for lead in concentrations greater than or equal to (≥) 0.7 mg/cm². For more information regarding the specific descriptions and locations of the items that were scanned, refer to the Appendix C – Summary of XRF Data. On the XRF Data Table, items in Blue text contain lead in concentrations that must be considered a potential for worker exposure by OSHA. Appendix D includes the inspector's EPA lead-based paint inspector certification.

If any hidden and/or inaccessible materials suspected or known to contain lead-based paint are encountered during any demolition activities, the persons involved are advised to stop work, follow proper regulatory precautions and procedures, and notify FME for an immediate response action. If you have any questions or require additional information concerning this report, please do not hesitate to contact our office at (803)254-4540. We appreciate the opportunity to be of service in this matter.



APPENDICES

Appendix A – Site Vicinity Map

Appendix B – Bridge Plan

Appendix C –XRF Data

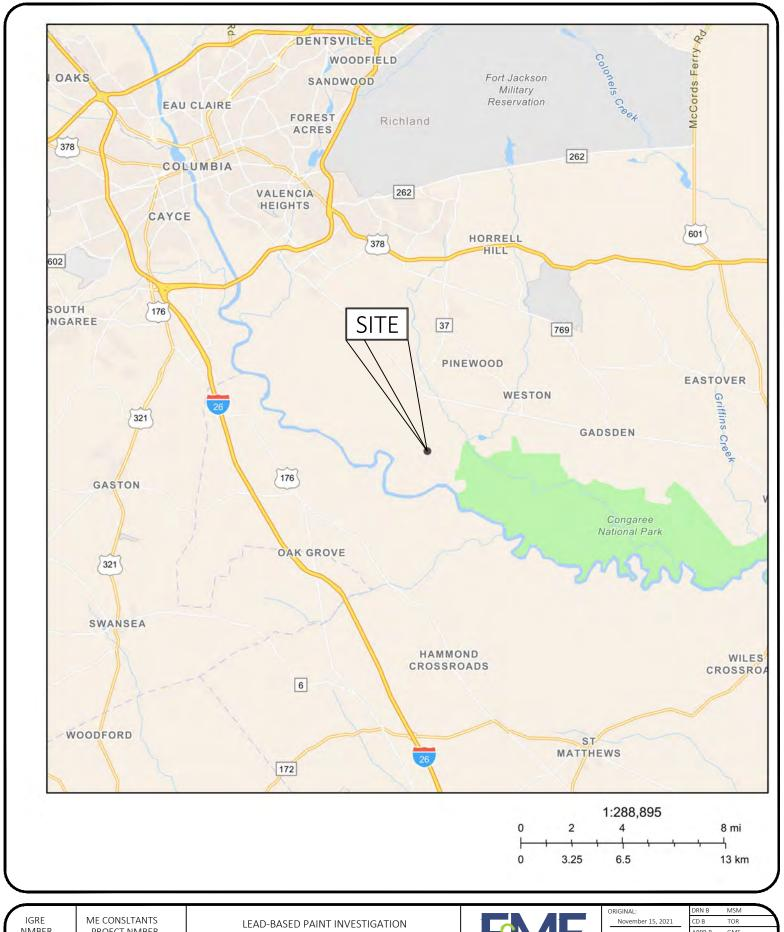
Appendix D – Personnel Certification



Appendix A

Site Vicinity Map



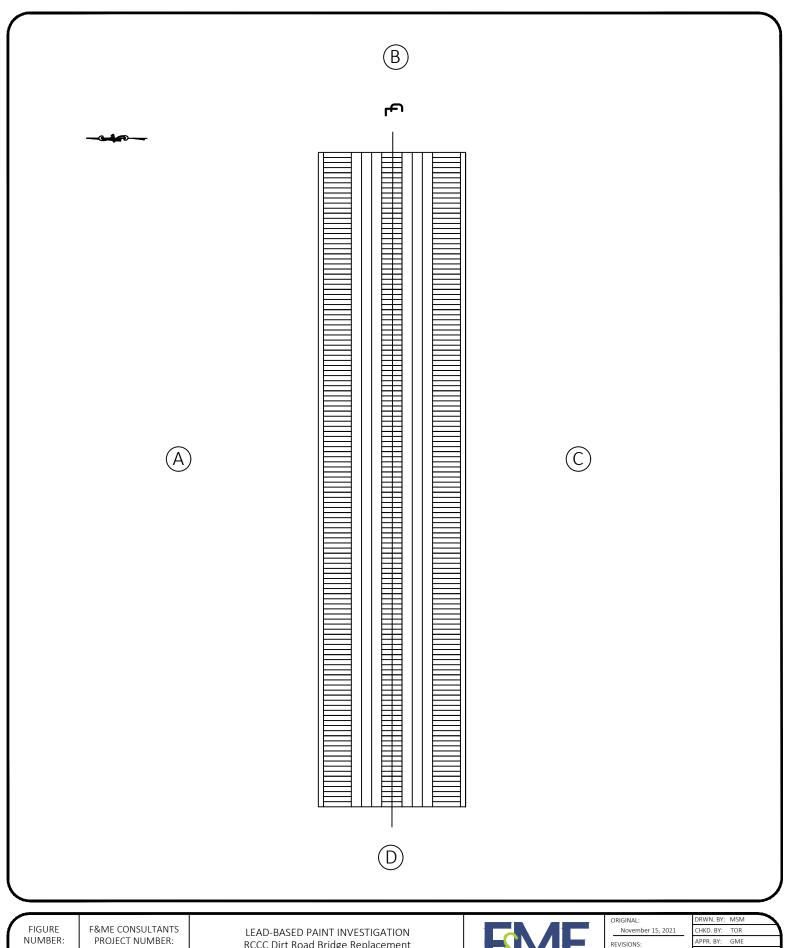


NMBER PROECT NMBER APPR B GME RCCC Dirt Road Bridge Replacement REVISIONS: Ricland Conty SC NOTESĀ Site Vicinity Map G6580.000 1 Prepared or Carolina TEA Arco Corporate Drie Site SCALEĀ **BLANDING STREET** Carlotte NC COLMBIA SC AS SON 62 of 226

Appendix B

Bridge Plan





G6580.000

2

LEAD-BASED PAINT INVESTIGATION
RCCC Dirt Road Bridge Replacement
Richland County, SC
Appendix - B General Bridge Plan
Prepared for: Carolina TEA

Prepared for: Carolina TEA 3600 Arco Corporate Drive, Suite 135 Charlotte, NC 28273 64 of 226



1825 BLANDING STREET COLUMBIA, SC 29201

-	ORIGINAL:	DRWN. BY: MSM
	November 15, 2021	CHKD. BY: TOR
ı	REVISIONS:	APPR. BY: GME
1		
2		NOTES:
3		
-		
	SCALE:	
	AS SHOWN	

Appendix C

XRF Data



XRF Data

Dirt Rd. Bridge over Mill Creek

Date Analyzed: 11/11/2021 FME Project No.: G6580.00

Reading No.	Pb (mg/cm²)	Location	Component	Substrate	Side	Condition	Color
1	0.96	Calibrate					
2	0.95	Calibrate					
3	0.93	Calibrate					
4	0.11	Underside	Beam	Metal	Underside	Peeling	Silver
5	LOD	Underside	Tie Strap	Metal	Underside	Peeling	Black
6	0.12	Underside	Brace	Metal	Underside	Peeling	Black
7	LOD	Underside	Bracket	Metal	Underside	Peeling	Black
8	0.90	Calibrate					
9	0.93	Calibrate					
10	0.91	Calibrate					

Appendix D

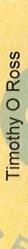
Personnel Certification



United States Environmental Protection Agency

This is to certify that

WATED STATES



has fulfilled the requirements of the Toxic Substances Control Act (TSCA) Section 402, and has received certification to conduct lead-based paint activities pursuant to 40 CFR Part 745.226 as:

Inspector

In the Jurisdiction of:

All EPA Administered Lead-based Paint Activities Program States, Tribes and Territories

This certification is valid from the date of issuance and expires February 21, 2022

LBP-I-I198705-1

Certification #

February 07, 2019

Issued On



Land Division

Adrienne Priselac, Manager, Toxics Office

Preliminary Jurisdictional Determination and No Permit Required Letter Request Package

Richland County Conservation Commission Bridge and Dirt Road Improvement Project Richland County, SC



Prepared For:



Prepared By:



Prepared on behalf of:



February 7, 2022



Three Oaks Engineering, Inc.

1022 State Street, Building 2 Cayce, South Carolina 29033 c/o Mr. Wade Biltoft (864) 978-8484

March 2, 2022

US Army Corps of Engineers Columbia Regulatory Field Office 1835 Assembly Street, Rm. 865 B-1 Columbia, SC 29201

Subject: Preliminary Jurisdictional Determination and No Permit Required Letter Request Package: Richland County Conservation Commission Bridge and Dirt Road Improvement Project

Dear Sir/Madam:

Three Oaks Engineering (Three Oaks) presents the attached Request for Corps Jurisdictional Determination (JD) / Delineation Form and supporting materials for the Richland County Conservation Commission (RCCC) Bridge and Dirt Road Improvement (Project). The Project Study Area (PSA) is 1.6 acres and is located within the Mill Creek tract located on the Congaree River, close to the Congaree National Park, with access from Old Bluff Road in Richland County, SC (Figure 1). The county intends this tract to serve multiple functions: as a mitigation bank for stream and wetland restoration and conservation, and for the development of recreation, lodging, and sustainable tourismoriented uses. To provide public access, RCCC proposes to replace a structurally deficient bridge over an unnamed tributary to Dead River which flows south into the Congaree River within the Mill Creek tract.

A single lane, single span bridge is proposed to replace the current bridge. This design will improve hydraulic efficiency by removing the interior bent piles which currently catch debris. The new bridge is also precast which eliminates the chance of spilling wet concrete into the stream and causing environmental impacts. Since the new structure is longer, the end bents will be located further from the top of bank and no encroachment within the ordinary high-water mark of the jurisdictional stream will be required. The Project as proposed will not involve the discharge of dredged or fill material into jurisdictional waters of the United States (WOTUS). Design drawings have been included in this package depicting the plans and profile for the bridge replacement.

A desktop evaluation was conducted to develop a preliminary understanding of the possible extent of WOTUS, including wetlands, in advance of the field delineation, to better understand the historical use of the property, and to identify past site alterations in the PSA. The desktop survey included a review of available online resources, including the USGS 7.5-minute topographic map (Figure 4), U.S. Department of Agriculture (USDA) Natural Resource Conservation Service (NRCS) Soil Map (Figure 5), U.S. Fish & Wildlife Service (USFWS) National Wetlands Inventory (NWI) map (Figure 6), South Carolina Department of Natural Resources (SCDNR) light detection and ranging (LIDAR) Digital Elevation Model (DEM) 10x10 foot grid for Richland County (Figure 7), and aerial photographs of the site (Figure 3).

Field delineations were conducted on July 27, 2021, in accordance with the three-parameter approach outlined in the *Regional Supplement to the Corps of Engineers Wetland Delineation Manual: Eastern Mountains and Piedmont Region (Version 2.0)*. Based on Three Oaks' assessment, the PSA contains the following potential jurisdictional



WOTUS: two streams and one wetland. An Atlantic and Gulf Coastal Plain Region Wetland Determination Data Sheet was completed for Wetland A and has been included in this package. Features identified within the PSA are listed in Table 1 below:

Table 1 - Delineated Features							
Feature ID	Description	Linear Feet	Acreage				
Wetland A (WA)	Wetland	N/A	0.05				
Non-wetlands waters 1 (SA)	Perennial Stream	175.56	0.18				
Non-wetlands waters 2 (SB)	Perennial Stream	56.83	0.04				
Upland	Upland	N/A	1.33				
Total		232.39	1.6				

Delineated features and flag locations were geolocated using a handheld Trimble R1 Global Positioning System (GPS) unit capable of sub-meter accuracy. Representative photos of the delineated features have been included in the attached photo log.

The proposed Project will not involve the discharge of dredged or fill material into WOTUS. Three Oaks respectfully requests your review of the proposed Project and confirmation that the proposed activity is not a regulated activity by the Corps through a "No Permit Required" (NPR) Letter.

Three Oaks appreciates your review of the RCCC Bridge and Dirt Road Improvement Project. If you have questions, please contact me by phone at (864) 978-8484 or by email at wade.biltoft@threeoaksengineering.com.

Respectfully,

Wade Biltoft

Three Oaks Engineering

Enclosures Jurisdictional Determination (JD)/Delineation Request Form

JD Figures Photo Log

Wetland Determination Data Forms

U.S. Army Corps of Engineers - Charleston District - Regulatory Division REQUEST FOR CORPS JURISDICTIONAL DETERMINATION (JD) / DELINEATION

(For Jurisdictional Status and Identifying Wetlands and Other Aquatic Resources)

I. PROPERTY AND AGENT INFORMATION

Site Name: Microen rocco stage Replacement Chyl TownshipParish: Safet as Last Last Last Last Last Last Last	A. Site Details/Location:			
City/Township/Parish: Selven Lake County: Richland County Acreage: 1.8 acres Latitude/Longilluce: 3.33.2504. A0.888101 Tax Map Sequence (TMS) #fg): R21008-0-1 An accurate depiction of the review area must be provided (survey, tax map, or GPS coordinates). Tax maps may only be used if the site includes the entire tax map parcel. B. Requestor of Jurisdictional Determination/Delineation (if there are multiple property owners, please attach additional pages) Name: Owner (applicable): Richard County Conservation Division Address; 2001 Harmolin Steet, Recen 3008-X Phone: 30.35-76.28809 Email: open-quinkon@ricklendountysc.gov Check one: I currently own this property Other, please explain C. Agent/Environmental Consultant Acting on Behalf of the Requestor (if applicable): Consultant/Agent Name: wide Bilbert Company Name: Tree Oaks Engineering Address; 122.3545 Email: open-quinkon@ithresolatengilerering-com II. REASON FOR REQUEST (check all that apply) II. intend to construct/develop a project or perform activities on this site which would be designed to avoid all jurisdictional aquatic resources under Corps authority. II. intend to construct/develop a project or perform activities on this site which may require authorization from the Corps, and the Jurisdictional Determination would be used to avoid and minimize impacts to jurisdictional aquatic resources and as an initial step in a future permitting process. I intend to construct/develop a project or perform activities on this site which may require authorization from the Corps, and the Jurisdictional Determination would be used to avoid and minimize impacts to jurisdictional aquatic resources and as an initial step in a future permitting process. I intend to construct/develop a project or perform activiti		cement	Date: 02/07/2021	
Latitude/Longitude: 33.53296.4 90.880101 Acreage: 1.6 sores Acre	City/Township/Parish: Saylors Lake	C		
Tax Map Sequence (TMS) #{s}; retroence retroeper r		B101		cres
Property Address(se); 9s Os Bull Rid Please attach a survey/plat map and vicinity map identifying location and review area for the JD/delineation. An accurate depiction of the review area must be provided (survey, tax map, or GPS coordinates). Tax maps may only be used if the site includes the entire tax map parcel. B. Requestor of Jurisdictional Determination/Delineation (if there are multiple property owners, please attach additional pages) Name: Outron Erps Company Name (if applicable): Richand County Conservation Division Address; 200 Amplies Division; Room 30534 Phone: 3ib5-7b-2000 Email: apps.quinton@inishlamcountyse.gov Check one: Ji currently own this property Other, please explain Other, please explain Other and a state of the state of the state of the Requestor (if applicable): Consultant/Agent Name: Weste Bilbot Company Name: Three oblist Engineering Address; 102 State Street Cayen, 20033 Phone: 864-878-8464 II. REASON FOR REQUEST (check all that apply) I intend to construct/develop a project or perform activities on this site which would be designed to avoid all aqualic resources. I intend to construct/develop a project or perform activities on this site which would be designed to avoid all jurisdictional aquatic resources under Corps authority. I intend to construct/develop a project or perform activities on this site which may require authorization from the Corps, the request is accompanied by my permit application and the jurisdictional determination would be used to avoid and minimize impacts to jurisdictional aquatic resources and as an initial step in a future permitting process. I intend to construct/develop a project or perform activities on this site which may require authorization from the Corps; this request is accompanied by my permit application and the jurisdictional determination is required in order to obtain my local/state authorization. I intend to construct/develop a project or perform activities on this site which may require authorization from the Corps; this request is a	Tax Map Sequence (TMS) #(s): I	R21200-01-01	, . tol dag o	
An accurate depiction of the review area must be provided (survey, tax map, or GPS coordinates). Tax maps may only be used if the site includes the entire tax map parcel. B. Requestor of Jurisdictional Determination/Delineation (if there are multiple property owners, please attach additional pages) Name: Ownbern Summe (if applicable): Ruthland County Conservation Division Address: 2020 Hamplan Stand, Room 3050A Phone: 365-376-2000	Property Address(es): S/S Old Bluff Rd			
An accurate depiction of the review area must be provided (survey, tax map, or GPS coordinates). Tax maps may only be used if the site includes the entire tax map parcel. B. Requestor of Jurisdictional Determination/Delineation (if there are multiple property owners, please attach additional pages) Name: Ownbern Summe (if applicable): Ruthland County Conservation Division Address: 2020 Hamplan Stand, Room 3050A Phone: 365-376-2000	Please attach a survey/plat	map and vicinity map identifying	location and review area for the Ji	D/delineation.
B. Requestor of Jurisdictional Determination/Delineation (if there are multiple property owners, please attach additional pages) Name: Outrino Epis Company Name (if applicable): Richard County Conservation Division Address: 2004 Impension Steer, Borna 3003A Phone: 803-578-2080	An accurate depiction of the revie	w area must be provided (survey	, tax map, or GPS coordinates). T	ax maps may only be used if the
Name: Company Name (if applicable): Revisional County Conservation Division Address: 2000 Hampton Street, Room 3093A Phone: 895-75-28390 Check one: I currently own this property	site includes the entire tax map pa	arcel.	,	,,,
Name: Company Name (if applicable): Revisional County Conservation Division Address: 2000 Hampton Street, Room 3093A Phone: 895-75-28390 Check one: I currently own this property				
Company Name (if applicable): Retained Courty Conservation Division Address: 2004 beneates Street, Room 3083A Phone: 305-576-2080	B. Requestor of Jurisdictional I	Determination/Delineation <i>(if the</i>	ere are multiple property owners, _l	olease attach additional pages)
Address: 2020 Hampon Street, Room 3053A Phone: 805-576-2809 Check one:	Name: Quinton Epps			
Phone: 803-576-2880 Email: epps.quinton@richlandcountysc.gov Check one:				
C. Agent/Environmental Consultant Acting on Behalf of the Requestor (if applicable): Consultant/Agent Name: Wede Billioth Company Name: Three Oaks Engineering Address; 1022 State Birnet Cape, 20033 Phone; 864-978-9494 Email: wede billioth(@inrecoaksengineering.com II. REASON FOR REQUEST (check all that apply) I intend to construct/develop a project or perform activities on this site which would be designed to avoid all aquatic resources. I intend to construct/develop a project or perform activities on this site which may require authorization from the Corps, and the Jurisdictional Determination would be used to avoid and minimize impacts to jurisdictional aquatic resources and as an initial step in a future permitting process. I intend to construct/develop a project or perform activities on this site which may require authorization from the Corps, and the Jurisdictional Determination would be used to avoid and minimize impacts to jurisdictional aquatic resources and as an initial step in a future permitting process. I intend to construct/develop a project or perform activities on this site which may require authorization from the Corps, this request is accompanied by my permit application and the jurisdictional determination is to be used in the permitting process. I intend to construct/develop a project or perform activities in a navigable water of the U.S. which is subject to the ebb and flow of the tide. A Corps jurisdictional determination is required in order to obtain my local/state authorization. I intend to construct/develop a project or perform activities in a navigable water of the U.S. which is subject to the ebb and flow of the tide. Charleston Office: US Army Corps of Engineers Regulatory Office Regulatory Office SARMY Corps of Engineers Regulatory Office SARMY Corps of Engineers Regulatory Office SARMY Corps of Engineers SARM Regulatory Office (IN) 844-809-8044 (Ph) 984-328-944 (Ph) 984-328-94394 (Ph) 984-328-944				
I plan to purchase this property Other, please explain C. Agent/Environmental Consultant Acting on Behalf of the Requestor (if applicable): Consultant/Agent Name: Wade Blindt Company Name: Three Oaks Engineering Address; 1022 State Street Cayon, 20033 Phone; 864-978-8494 Email: wade.Blindfightrecokerogneering.com II. REASON FOR REQUEST (check all that apply) I intend to construct/develop a project or perform activities on this site which would be designed to avoid all aquatic resources under Corps authority. I intend to construct/develop a project or perform activities on this site which would be designed to avoid all jurisdictional aquatic resources under Corps authority. I intend to construct/develop a project or perform activities on this site which may require authorization from the Corps, and the Jurisdictional Determination would be used to avoid and minimize impacts to jurisdictional aquatic resources and as an initial step in a future permitting process. I intend to construct/develop a project or perform activities on this site which may require authorization from the Corps; this request is accompanied by my permit application and the jurisdictional determination is to be used in the permitting process. I intend to construct/develop a project or perform activities in a navigable water of the U.S. which is subject to the ebb and flow of the tide. A Corps jurisdictional determination is required in order to obtain my local/state authorization. I intend to construct/develop a project or perform activities in a navigable water of the U.S. which is subject to the ebb and flow of the tide. Charleston Office: Us Army Corps of Engineers Us Army Corp			s.quinton@richlandcountysc.gov	
C. Agent/Environmental Consultant Acting on Behalf of the Requestor (if applicable): Consultant/Agent Name: Wede Billioth Company Name: Three Obast Engineering Address: 1022 State Street Cayce, 29033 Phone: 864-878-8484 Email: wede.billot@ithreeoutscengineering.com II. REASON FOR REQUEST (check all that apply) I intend to construct/develop a project or perform activities on this site which would be designed to avoid all aquatic resources. I intend to construct/develop a project or perform activities on this site which would be designed to avoid all jurisdictional aquatic resources under Corps authority. I intend to construct/develop a project or perform activities on this site which may require authorization from the Corps, and the Jurisdictional Determination would be used to avoid and minimize impacts to jurisdictional aquatic resources and as an initial step in a future permitting process. I intend to construct/develop a project or perform activities on this site which may require authorization from the Corps; this request is accompanied by my permit application and the jurisdictional determination is to be used in the permitting process. I intend to construct/develop a project or perform activities in a navigable water of the U.S. which is subject to the ebb and flow of the tide. A Corps jurisdictional determination is required in order to obtain my local/state authorization. I intend to contest jurisdiction over a particular aquatic resource and the request the Corps to confirm that jurisdiction does/does not exist over the aquatic resource and the request the Corps to confirm that jurisdiction does/does not exist over the aquatic resource and the request the Corps to confirm that jurisdiction does/does not exist over the aquatic resource and the request the Corps to confirm that jurisdiction does/does not exist over the aquatic resource and the request the Corps to confirm that jurisdiction does/does not exist over the aquatic resource on the parcel. Columbia SC 22903 Columbia SC 22903 (b) 18				
C. Agent/Environmental Consultant Acting on Behalf of the Requestor (if applicable): Consultant/Agent Name: Wede Bitlot Company Name: Three Oaks Engineering Address; 1022 State Street Cayee, 2033 Email: wede bitlot@threeoaksengineering.com II. REASON FOR REQUEST (check all that apply) II. Intend to construct/develop a project or perform activities on this site which would be designed to avoid all aquatic resources. II. Intend to construct/develop a project or perform activities on this site which would be designed to avoid all jurisdictional aquatic resources under Corps authority. I intend to construct/develop a project or perform activities on this site which may require authorization from the Corps, and the Jurisdictional Determination would be used to avoid and minimize impacts to jurisdictional aquatic resources and as an initial step in a future permitting process. I intend to construct/develop a project or perform activities on this site which may require authorization from the Corps, this request is accompanied by my permit application and the jurisdictional determination is to be used in the permitting process. I intend to construct/develop a project or perform activities in a navigable water of the U.S. which is subject to the ebb and flow of the tide. A Corps jurisdictional determination is required in order to obtain my local/state authorization. I intend to contest jurisdiction over a particular aquatic resource and the request the Corps to confirm that jurisdiction does/does not exist over the aquatic resource on the parcel. I believe that the site may be comprised entirely of dry land. Other: Charleston Office: US Army Corps of Engineers Sas Aspord Avenue Charleston, SC 29403 (b) 1984-322-8044 (c) 1984-322-8044 (d) 1984-322-8044 (e) 1984-322-8044 (d) 1984-322-8044 (e) 1984-322-8044 (e) 1984-322-8044 (d) 1984-322-8044				
Consultant/Agent Name: Twee Date Engineering Address; 1022 State Streat Cayce, 28033 Phone; 864-978-8484 Email: wade.billot@threcoaksengineering.com II. REASON FOR REQUEST (check all that apply) II. intend to construct/develop a project or perform activities on this site which would be designed to avoid all aquatic resources. I intend to construct/develop a project or perform activities on this site which would be designed to avoid all jurisdictional aquatic resources under Corps authority. I intend to construct/develop a project or perform activities on this site which may require authorization from the Corps, and the Jurisdictional Determination would be used to avoid and minimize impacts to jurisdictional aquatic resources and as an initial step in a future permitting process. I intend to construct/develop a project or perform activities on this site which may require authorization from the Corps, this request is accompanied by my permit application and the jurisdictional determination is to be used in the permitting process. I intend to construct/develop a project or perform activities in a navigable water of the U.S. which is subject to the ebb and flow of the tide. A Corps jurisdictional determination is required in order to obtain my local/state authorization. I intend to construct/develop a project or perform activities in a navigable water of the U.S. which is subject to the ebb and flow of the tide. A Corps jurisdictional determination is required in order to obtain my local/state authorization. I intend to contest jurisdiction over a particular aquatic resource and the request the Corps to confirm that jurisdiction does/does not exist over the aquatic resource on the parcel. I believe that the site may be comprised entirely of dry land. Charleston Office: US Army Corps of Engineers Regulatory Office:	_LOther, please ex	cplain		
Consultant/Agent Name: Twee Date Engineering Address; 1022 State Streat Cayce, 28033 Phone; 864-978-8484 Email: wade.billot@threcoaksengineering.com II. REASON FOR REQUEST (check all that apply) II. intend to construct/develop a project or perform activities on this site which would be designed to avoid all aquatic resources. I intend to construct/develop a project or perform activities on this site which would be designed to avoid all jurisdictional aquatic resources under Corps authority. I intend to construct/develop a project or perform activities on this site which may require authorization from the Corps, and the Jurisdictional Determination would be used to avoid and minimize impacts to jurisdictional aquatic resources and as an initial step in a future permitting process. I intend to construct/develop a project or perform activities on this site which may require authorization from the Corps, this request is accompanied by my permit application and the jurisdictional determination is to be used in the permitting process. I intend to construct/develop a project or perform activities in a navigable water of the U.S. which is subject to the ebb and flow of the tide. A Corps jurisdictional determination is required in order to obtain my local/state authorization. I intend to construct/develop a project or perform activities in a navigable water of the U.S. which is subject to the ebb and flow of the tide. A Corps jurisdictional determination is required in order to obtain my local/state authorization. I intend to contest jurisdiction over a particular aquatic resource and the request the Corps to confirm that jurisdiction does/does not exist over the aquatic resource on the parcel. I believe that the site may be comprised entirely of dry land. Charleston Office: US Army Corps of Engineers Regulatory Office:	C. Agant/Environmental Carrel	Manual Andreas - Dollars and -		
Company Name: Three Oaks Engineering Address; 1022 State Street Cayeo, 20033 Phone: 864-978-9484 Email: wade.billott@threeoaksengineering.com II. REASON FOR REQUEST (check all that apply) I intend to construct/develop a project or perform activities on this site which would be designed to avoid all aquatic resources. I intend to construct/develop a project or perform activities on this site which would be designed to avoid all jurisdictional aquatic resources under Corps authority. I intend to construct/develop a project or perform activities on this site which may require authorization from the Corps, and the Jurisdictional Determination would be used to avoid and minimize impacts to jurisdictional aquatic resources and as an initial step in a future permitting process. I intend to construct/develop a project or perform activities on this site which may require authorization from the Corps; this request is accompanied by my permit application and the jurisdictional determination is to be used in the permitting process. I intend to construct/develop a project or perform activities in a navigable water of the U.S. which is subject to the ebb and flow of the tide. A Corps jurisdictional determination is required in order to obtain my local/state authorization. I intend to contest jurisdiction over a particular aquatic resource and the request the Corps to confirm that jurisdiction does/does not exist over the aquatic resource on the parcel. I believe that the site may be comprised entirely of dry land. Other: Charleston Office: US Army Corps of Engineers Regulatory Office Regu	Consultant/Agent Name: Wede Dites	itant Acting on Benait of the Re	equestor (if applicable):	
Address; 1022 State Street Cayce, 29033 Email; wade.billoft@threeoaksengineering.com II. REASON FOR REQUEST (check all that apply) II intend to construct/develop a project or perform activities on this site which would be designed to avoid all aquatic resources. I intend to construct/develop a project or perform activities on this site which would be designed to avoid all jurisdictional aquatic resources under Corps authority. I intend to construct/develop a project or perform activities on this site which may require authorization from the Corps, and the Jurisdictional Determination would be used to avoid and minimize impacts to jurisdictional aquatic resources and as an initial step in a future permitting process. I intend to construct/develop a project or perform activities on this site which may require authorization from the Corps; this request is accompanied by my permit application and the jurisdictional determination is to be used in the permitting process. I intend to construct/develop a project or perform activities in a navigable water of the U.S. which is subject to the ebb and flow of the tide. A Corps jurisdictional determination is required in order to obtain my local/state authorization. I intend to construct/develop a project or perform activities in a navigable water of the U.S. which is subject to the ebb and flow of the tide. A Corps jurisdictional determination is required in order to obtain my local/state authorization. I intend to construct/develop a project or perform activities in a navigable water of the U.S. which is subject to the ebb and flow of the tide. A Corps jurisdiction over a particular aquatic resource and the request the Corps to confirm that jurisdiction does/does not exist over the aquatic resource on the parcel. I believe that the site may be comprised entirely of dry land. Other: Charleston Office: US Army Corps of Engineers Regulatory Division Regulatory Division Regulatory Division SAN Army Corps of Engineers Regulatory Division Regulatory Divisi				
Email: wede.billeft@threeoaksongineering.com II. REASON FOR REQUEST (check all that apply) ✓ I intend to construct/develop a project or perform activities on this site which would be designed to avoid all aquatic resources. ✓ I intend to construct/develop a project or perform activities on this site which would be designed to avoid all jurisdictional aquatic resources under Corps authority. I intend to construct/develop a project or perform activities on this site which may require authorization from the Corps, and the Jurisdictional Determination would be used to avoid and minimize impacts to jurisdictional aquatic resources and as an initial step in a future permitting process. I intend to construct/develop a project or perform activities on this site which may require authorization from the Corps; this request is accompanied by my permit application and the jurisdictional determination is to be used in the permitting process. I intend to construct/develop a project or perform activities in a navigable water of the U.S. which is subject to the ebb and flow of the tide. A Corps jurisdictional determination is required in order to obtain my local/state authorization. I intend to contest jurisdiction over a particular aquatic resource and the request the Corps to confirm that jurisdiction does/does not exist over the aquatic resource on the parcel. I believe that the site may be comprised entirely of dry land. Other: Charleston Office: US Army Corps of Engineers Regulatory Office:		9	DL PG4 070 0404	
II. REASON FOR REQUEST (check all that apply) I intend to construct/develop a project or perform activities on this site which would be designed to avoid all aquatic resources. I intend to construct/develop a project or perform activities on this site which would be designed to avoid all jurisdictional aquatic resources under Corps authority. I intend to construct/develop a project or perform activities on this site which may require authorization from the Corps, and the Jurisdictional Determination would be used to avoid and minimize impacts to jurisdictional aquatic resources and as an initial step in a future permitting process. I intend to construct/develop a project or perform activities on this site which may require authorization from the Corps; this request is accompanied by my permit application and the jurisdictional determination is to be used in the permitting process. I intend to construct/develop a project or perform activities in a navigable water of the U.S. which is subject to the ebb and flow of the tide. A Corps jurisdictional determination is required in order to obtain my local/state authorization. I intend to contest jurisdiction over a particular aquatic resource and the request the Corps to confirm that jurisdiction does/does not exist over the aquatic resource on the parcel. I believe that the site may be comprised entirely of dry land. Other: Charleston Office: Us Army Corps of Engineers Regulatory Division Regulatory Office Regulatory Division		n	Pnone: 864-978-8484	
I intend to construct/develop a project or perform activities on this site which would be designed to avoid all aquatic resources. I intend to construct/develop a project or perform activities on this site which would be designed to avoid all jurisdictional aquatic resources under Corps authority. I intend to construct/develop a project or perform activities on this site which may require authorization from the Corps, and the Jurisdictional Determination would be used to avoid and minimize impacts to jurisdictional aquatic resources and as an initial step in a future permitting process. I intend to construct/develop a project or perform activities on this site which may require authorization from the Corps; this request is accompanied by my permit application and the jurisdictional determination is to be used in the permitting process. I intend to construct/develop a project or perform activities in a navigable water of the U.S. which is subject to the ebb and flow of the tide. A Corps jurisdictional determination is required in order to obtain my local/state authorization. I intend to contest jurisdiction over a particular aquatic resource and the request the Corps to confirm that jurisdiction does/does not exist over the aquatic resource on the parcel. I believe that the site may be comprised entirely of dry land. Other: Charleston Office: US Army Corps of Engineers Regulatory Office 1835 Assembly Street, Room 865 8-1 Columbia Office: US Army Corps of Engineers Regulatory Office 1894 Industrial Park Road, Room 140 Conway, SC 29813 (ph) 864-699-4328 (ph) 864	ETTION.	-		
I intend to construct/develop a project or perform activities on this site which would be designed to avoid all aquatic resources. I intend to construct/develop a project or perform activities on this site which would be designed to avoid all jurisdictional aquatic resources under Corps authority. I intend to construct/develop a project or perform activities on this site which may require authorization from the Corps, and the Jurisdictional Determination would be used to avoid and minimize impacts to jurisdictional aquatic resources and as an initial step in a future permitting process. I intend to construct/develop a project or perform activities on this site which may require authorization from the Corps; this request is accompanied by my permit application and the jurisdictional determination is to be used in the permitting process. I intend to construct/develop a project or perform activities in a navigable water of the U.S. which is subject to the ebb and flow of the tide. A Corps jurisdictional determination is required in order to obtain my local/state authorization. I intend to contest jurisdiction over a particular aquatic resource and the request the Corps to confirm that jurisdiction does/does not exist over the aquatic resource on the parcel. I believe that the site may be comprised entirely of dry land. Other: Charleston Office: US Army Corps of Engineers Regulatory Office 1835 Assembly Street, Room 865 8-1 Columbia Office: US Army Corps of Engineers Regulatory Office 1894 Industrial Park Road, Room 140 Conway, SC 29813 (ph) 864-699-4328 (ph) 864	II. REASON FOR REQUEST (che	eck all that anniv)		
aquatic resources. I intend to construct/develop a project or perform activities on this site which would be designed to avoid all jurisdictional aquatic resources under Corps authority. I intend to construct/develop a project or perform activities on this site which may require authorization from the Corps, and the Jurisdictional Determination would be used to avoid and minimize impacts to jurisdictional aquatic resources and as an initial step in a future permitting process. I intend to construct/develop a project or perform activities on this site which may require authorization from the Corps; this request is accompanied by my permit application and the jurisdictional determination is to be used in the permitting process. I intend to construct/develop a project or perform activities in a navigable water of the U.S. which is subject to the ebb and flow of the tide. A Corps jurisdictional determination is required in order to obtain my local/state authorization. I intend to contest jurisdiction over a particular aquatic resource and the request the Corps to confirm that jurisdiction does/does not exist over the aquatic resource on the parcel. I believe that the site may be comprised entirely of dry land. Other: Charleston Office: US Army Corps of Engineers Regulatory Office: 1835 Assembly Street, Room 865 B-1 Columbia, SC 29403 Columbia, SC 29403 Columbia, SC 29403 (ph) 884-3856-4293 (ph) 884-386-4094326 (ph) 884-386-4094326	ILLINGS IT ON NEGOEST CON	ok ali triat appry)		
aquatic resources. I intend to construct/develop a project or perform activities on this site which would be designed to avoid all jurisdictional aquatic resources under Corps authority. I intend to construct/develop a project or perform activities on this site which may require authorization from the Corps, and the Jurisdictional Determination would be used to avoid and minimize impacts to jurisdictional aquatic resources and as an initial step in a future permitting process. I intend to construct/develop a project or perform activities on this site which may require authorization from the Corps; this request is accompanied by my permit application and the jurisdictional determination is to be used in the permitting process. I intend to construct/develop a project or perform activities in a navigable water of the U.S. which is subject to the ebb and flow of the tide. A Corps jurisdictional determination is required in order to obtain my local/state authorization. I intend to contest jurisdiction over a particular aquatic resource and the request the Corps to confirm that jurisdiction does/does not exist over the aquatic resource on the parcel. I believe that the site may be comprised entirely of dry land. Other: Charleston Office: US Army Corps of Engineers Regulatory Office: 1835 Assembly Street, Room 865 B-1 Columbia, SC 29403 Columbia, SC 29403 Columbia, SC 29403 (ph) 884-3856-4293 (ph) 884-386-4094326 (ph) 884-386-4094326	Lintend to construct/develors	a project or perform activities on t	his site which would be designed	to evoid all
I intend to construct/develop a project or perform activities on this site which would be designed to avoid all jurisdictional aquatic resources under Corps authority. I intend to construct/develop a project or perform activities on this site which may require authorization from the Corps, and the Jurisdictional Determination would be used to avoid and minimize impacts to jurisdictional aquatic resources and as an initial step in a future permitting process. I intend to construct/develop a project or perform activities on this site which may require authorization from the Corps; this request is accompanied by my permit application and the jurisdictional determination is to be used in the permitting process. I intend to construct/develop a project or perform activities in a navigable water of the U.S. which is subject to the ebb and flow of the tide. A Corps jurisdictional determination is required in order to obtain my local/state authorization. I intend to contest jurisdiction over a particular aquatic resource and the request the Corps to confirm that jurisdiction does/does not exist over the aquatic resource on the parcel. I believe that the site may be comprised entirely of dry land. Other: Charleston Office: US Army Corps of Engineers Regulatory Office 1835 Assembly Street, Room 865 B-1 Columbia, SC 29403 (ph) 843-352-8404 (ph) 843-352-8404 (ph) 843-356-4293 (ph) 843-868-4094-836	aguatic resources	a project or perform activities on t	ins site which would be designed	to avoid all
I intend to construct/develop a project or perform activities on this site which may require authorization from the Corps, and the Jurisdictional Determination would be used to avoid and minimize impacts to jurisdictional aquatic resources and as an initial step in a future permitting process. I intend to construct/develop a project or perform activities on this site which may require authorization from the Corps; this request is accompanied by my permit application and the jurisdictional determination is to be used in the permitting process. I intend to construct/develop a project or perform activities in a navigable water of the U.S. which is subject to the ebb and flow of the tide. A Corps jurisdictional determination is required in order to obtain my local/state authorization. I intend to contest jurisdiction over a particular aquatic resource and the request the Corps to confirm that jurisdiction does/does not exist over the aquatic resource on the parcel. I believe that the site may be comprised entirely of dry land. Other: Charleston Office: US Army Corps of Engineers Regulatory Office: US Army Corps	· ·	a project or newform makiniking and	Maria de la companya	
I intend to construct/develop a project or perform activities on this site which may require authorization from the Corps, and the Jurisdictional Determination would be used to avoid and minimize impacts to jurisdictional aquatic resources and as an initial step in a future permitting process. I intend to construct/develop a project or perform activities on this site which may require authorization from the Corps; this request is accompanied by my permit application and the jurisdictional determination is to be used in the permitting process. I intend to construct/develop a project or perform activities in a navigable water of the U.S. which is subject to the ebb and flow of the tide. A Corps jurisdictional determination is required in order to obtain my local/state authorization. I intend to contest jurisdiction over a particular aquatic resource and the request the Corps to confirm that jurisdiction does/does not exist over the aquatic resource on the parcel. I believe that the site may be comprised entirely of dry land. Other: Charleston Office: US Army Corps of Engineers Regulatory Office 1835 Assembly Street, Room 865 B-1 Columbia, SC 29013 Conway, SC 29526 (ph) 843-325-8044 (ph) 843-365-4239 (ph) 843-365-4239 (ph) 884-690-43256	iurisdictional aquatic resours	a project or periorm activities on t	nis site which would be designed	to avoid all
Corps, and the Jurisdictional Determination would be used to avoid and minimize impacts to jurisdictional aquatic resources and as an initial step in a future permitting process. I intend to construct/develop a project or perform activities on this site which may require authorization from the Corps; this request is accompanied by my permit application and the jurisdictional determination is to be used in the permitting process. I intend to construct/develop a project or perform activities in a navigable water of the U.S. which is subject to the ebb and flow of the tide. A Corps jurisdictional determination is required in order to obtain my local/state authorization. I intend to contest jurisdiction over a particular aquatic resource and the request the Corps to confirm that jurisdiction does/does not exist over the aquatic resource on the parcel. I believe that the site may be comprised entirely of dry land. Other: Charleston Office: US Army Corps of Engineers Regulatory Office: US Army Corps of Engineers Regulatory Office 1835 Assembly Street, Room 865 B-1 Columbia, SC 29201 Charleston, SC 29403 Charleston, SC 2940				
resources and as an initial step in a future permitting process. I intend to construct/develop a project or perform activities on this site which may require authorization from the Corps; this request is accompanied by my permit application and the jurisdictional determination is to be used in the permitting process. I intend to construct/develop a project or perform activities in a navigable water of the U.S. which is subject to the ebb and flow of the tide. A Corps jurisdictional determination is required in order to obtain my local/state authorization. I intend to contest jurisdiction over a particular aquatic resource and the request the Corps to confirm that jurisdiction does/does not exist over the aquatic resource on the parcel. I believe that the site may be comprised entirely of dry land. Other: Charleston Office: US Army Corps of Engineers Regulatory Diffice 1835 Assembly Street, Room 865 B-1 Columbia, SC 29903 (ph) 843-328-8044 (ph) 843-328-8043 (ph) 843-328-8044 (ph) 843-325-8043 (ph) 843-328-8049 (ph) 843-328-8049	I intend to construct/develop a	a project or perform activities on t	his site which may require authori	zation from the
I intend to construct/develop a project or perform activities on this site which may require authorization from the Corps; this request is accompanied by my permit application and the jurisdictional determination is to be used in the permitting process. I intend to construct/develop a project or perform activities in a navigable water of the U.S. which is subject to the ebb and flow of the tide. A Corps jurisdictional determination is required in order to obtain my local/state authorization. I intend to contest jurisdiction over a particular aquatic resource and the request the Corps to confirm that jurisdiction does/does not exist over the aquatic resource on the parcel. I believe that the site may be comprised entirely of dry land. Other: Charleston Office: US Army Corps of Engineers Regulatory Office 1835 Assembly Street, Room 865 B-1 Columbia, SC 29201 Charleston, SC 29403 (ph) 843-329-8044 (ph) 843-329-8044 (ph) 843-328-8044 (ph) 843-328-8044	Corps, and the Jurisdictional	Determination would be used to a	ivoid and minimize impacts to juris	sdictional aquatic
Corps; this request is accompanied by my permit application and the jurisdictional determination is to be used in the permitting process. I intend to construct/develop a project or perform activities in a navigable water of the U.S. which is subject to the ebb and flow of the tide. A Corps jurisdictional determination is required in order to obtain my local/state authorization. I intend to contest jurisdiction over a particular aquatic resource and the request the Corps to confirm that jurisdiction does/does not exist over the aquatic resource on the parcel. I believe that the site may be comprised entirely of dry land. Other: Charleston Office: US Army Corps of Engineers Regulatory Division 69A Hagood Avenue Charleston, SC 29403 (ph) 843-329-8044 (ph) 843-329-8044 Corps i Engineers Regulatory Office 1835 Assembly Street, Room 865 B-1 Columbia, SC 29201 (ph) 843-325-3444 (ph) 843-325-34429 (ph) 843-325-34239 (ph) 843-325-34239 (ph) 843-325-34239 (ph) 843-325-34239				
Corps; this request is accompanied by my permit application and the jurisdictional determination is to be used in the permitting process. I intend to construct/develop a project or perform activities in a navigable water of the U.S. which is subject to the ebb and flow of the tide. A Corps jurisdictional determination is required in order to obtain my local/state authorization. I intend to contest jurisdiction over a particular aquatic resource and the request the Corps to confirm that jurisdiction does/does not exist over the aquatic resource on the parcel. I believe that the site may be comprised entirely of dry land. Other: Charleston Office: US Army Corps of Engineers Regulatory Division 69A Hagood Avenue Charleston, SC 29403 (ph) 843-329-8044 (ph) 843-329-8044 Corps i Engineers Regulatory Office 1835 Assembly Street, Room 865 B-1 Columbia, SC 29201 (ph) 843-325-3444 (ph) 843-325-34429 (ph) 843-325-34239 (ph) 843-325-34239 (ph) 843-325-34239 (ph) 843-325-34239	Intend to construct/develop	a project or perform activities on t	his site which may require authori:	zation from the
I intend to construct/develop a project or perform activities in a navigable water of the U.S. which is subject to the ebb and flow of the tide. A Corps jurisdictional determination is required in order to obtain my local/state authorization. I intend to contest jurisdiction over a particular aquatic resource and the request the Corps to confirm that jurisdiction does/does not exist over the aquatic resource on the parcel. I believe that the site may be comprised entirely of dry land. Other: Charleston Office: US Army Corps of Engineers Regulatory Division 69A Hagood Avenue Charleston, SC 29403 (ph) 843-329-8044 (ph) 803-253-3444 (ph) 803-253-3444 COMMAN ARMY Corps of Engineers Regulatory Office 1949 Industrial Park Road, Room 140 Conway, SC 29526 (ph) 843-365-4239 (ph) 863-904326	Corps; this request is accomp	anied by my permit application a	nd the jurisdictional determination	is to be used in
A Corps jurisdictional determination is required in order to obtain my local/state authorization. I intend to contest jurisdiction over a particular aquatic resource and the request the Corps to confirm that jurisdiction does/does not exist over the aquatic resource on the parcel. I believe that the site may be comprised entirely of dry land. Other: Charleston Office: US Army Corps of Engineers Regulatory Division 69A Hagood Avenue Charleston, SC 29403 (ph) 843-329-8044 (ph) 843-329-8044 (ph) 803-253-3444 CONWAY Office: US Army Corps of Engineers Regulatory Office 1949 Industrial Park Road, Room 140 Conway, SC 29526 (ph) 843-365-4239 (ph) 864-909-4326				
A Corps jurisdictional determination is required in order to obtain my local/state authorization. I intend to contest jurisdiction over a particular aquatic resource and the request the Corps to confirm that jurisdiction does/does not exist over the aquatic resource on the parcel. I believe that the site may be comprised entirely of dry land. Other: Charleston Office: US Army Corps of Engineers Regulatory Division 69A Hagood Avenue Charleston, SC 29403 (ph) 843-329-8044 (ph) 843-329-8044 (ph) 803-253-3444 CONWAY Office: US Army Corps of Engineers Regulatory Office 1949 Industrial Park Road, Room 140 Conway, SC 29526 (ph) 843-365-4239 (ph) 864-909-4326	☐ I intend to construct/develop a	a project or perform activities in a	navigable water of the U.S. which	is subject to the ebb and flow of
I intend to contest jurisdiction over a particular aquatic resource and the request the Corps to confirm that jurisdiction does/does not exist over the aquatic resource on the parcel. I believe that the site may be comprised entirely of dry land. Other: Charleston Office: US Army Corps of Engineers Regulatory Division 69A Hagood Avenue Charleston, SC 29403 (ph) 843-329-8044 (ph) 843-329-8044 (ph) 803-253-3444 Conway Office: US Army Corps of Engineers Regulatory Office 1949 Industrial Park Road, Room 140 Conway, SC 29526 (ph) 843-365-4239 (ph) 864-909-4326	the tide.			.,
I intend to contest jurisdiction over a particular aquatic resource and the request the Corps to confirm that jurisdiction does/does not exist over the aquatic resource on the parcel. I believe that the site may be comprised entirely of dry land. Other: Charleston Office: US Army Corps of Engineers Regulatory Division 69A Hagood Avenue Charleston, SC 29403 (ph) 843-329-8044 (ph) 843-329-8044 (ph) 803-253-3444 Conway Office: US Army Corps of Engineers Regulatory Office 1949 Industrial Park Road, Room 140 Conway, SC 29526 (ph) 843-365-4239 (ph) 864-909-4326	A Corps jurisdictional determi	nation is required in order to obta	in my local/state authorization	
jurisdiction does/does not exist over the aquatic resource on the parcel. I believe that the site may be comprised entirely of dry land. Other: Charleston Office: US Army Corps of Engineers Regulatory Division 69A Hagood Avenue Charleston, SC 29403 (ph) 843-329-8044 (ph) 803-253-3444 CONWAY Office: Conway Office: US Army Corps of Engineers Regulatory Office 1949 Industrial Park Road, Room 140 Conway, SC 29526 (ph) 843-365-4239 (ph) 864-909-4326				afirm that
I believe that the site may be comprised entirely of dry land. Other: Charleston Office: US Army Corps of Engineers Regulatory Division 69A Hagood Avenue Charleston, SC 29403 (ph) 843-329-8044 (ph) 803-253-3444 CONWAY Office: Conway Office: US Army Corps of Engineers Regulatory Office 1835 Assembly Street, Room 865 B-1 Columbia, SC 29201 Conway, SC 29526 (ph) 843-329-8044 (ph) 803-253-3444 (ph) 803-253-3444 (ph) 863-365-4239 (ph) 864-909-4326	jurisdiction does/does not exi	st over the aquatic resource on the	s and the request the Corps to cor	mini tiat
Charleston Office: Columbia Office: Conway Office: Greenville Office: US Army Corps of Engineers Regulatory Division 69A Hagood Avenue Charleston, SC 29403 (ph) 843-329-8044 (ph) 843-329-8044 (ph) 803-253-3444 (ph) 803-253-3444 (ph) 803-253-3444 (ph) 803-253-3444 (ph) 803-253-3444 (ph) 803-253-3444 (ph) 803-253-365-4239 (ph) 803-253-253-4239 (ph) 803-253-253-4239 (ph) 803-253-253-4239 (ph) 803	believe that the site may be	comprised entirely of dry land	ie parcei.	
Charleston Office: Columbia Office: Conway Office: Greenville Office: US Army Corps of Engineers Regulatory Division Regulatory Office Regulatory Office Regulatory Office 69A Hagood Avenue 1835 Assembly Street, Room 865 B-1 1949 Industrial Park Road, Room 140 150 Executive Center Drive, Suite 205 Charleston, SC 29403 Columbia, SC 29201 Conway, SC 29526 Greenville Office: (ph) 843-329-8044 (ph) 803-253-3444 (ph) 843-365-4239 (ph) 864-909-4326		or any land.		
US Army Corps of Engineers Regulatory Division Regulatory Office 69A Hagood Avenue Charleston, SC 29403 (ph) 843-329-8044 (ph) 803-253-3444 US Army Corps of Engineers Regulatory Office 1949 Industrial Park Road, Room 140 Conway, SC 29526 (ph) 843-329-8044 (ph) 803-253-3444 (ph) 803-253-3444 (ph) 843-365-4239 US Army Corps of Engineers Regulatory Office 1949 Industrial Park Road, Room 140 Conway, SC 29526 Greenville, SC 29615 (ph) 864-909-4326				
US Army Corps of Engineers Regulatory Division Regulatory Office 69A Hagood Avenue Charleston, SC 29403 (ph) 843-329-8044 (ph) 803-253-3444 US Army Corps of Engineers Regulatory Office 1949 Industrial Park Road, Room 140 Conway, SC 29526 (ph) 843-329-8044 (ph) 803-253-3444 (ph) 803-253-3444 (ph) 843-365-4239 US Army Corps of Engineers Regulatory Office 1949 Industrial Park Road, Room 140 Conway, SC 29526 Greenville, SC 29615 (ph) 864-909-4326				
US Army Corps of Engineers Regulatory Division 69A Hagood Avenue 1835 Assembly Street, Room 865 B-1 Charleston, SC 29403 (ph) 843-329-8044 (ph) 803-253-3444 (ph) 803-253-3444 US Army Corps of Engineers Regulatory Office Regulatory Office 1949 Industrial Park Road, Room 140 Conway, SC 29526 (ph) 843-329-8044 (ph) 843-365-4239 (ph) 863-405-4326	Charleston Office:	Columbia Office:	Conway Office:	Greenville Office
69A Hagood Avenue 1835 Assembly Street, Room 865 B-1 1949 Industrial Park Road, Room 140 150 Executive Center Drive, Suite 205 Charleston, SC 29403 (ph) 843-329-8044 (ph) 843-8044 (ph)		US Army Corps of Engineers	US Army Corps of Engineers	US Army Corps of Engineers
Charleston, SC 29403 Columbia, SC 29201 Conway, SC 29526 Greenville, SC 29615 (ph) 843-329-8044 (ph) 843-365-4239 (ph) 864-609-4326	69A Hagood Avenue			
(pii) 004-009-1320		Columbia, SC 29201	Conway, SC 29526	Greenville, SC 29615
		SAC.RD.Columbia@usace.army.mil		

*Authorities: Rivers and Harbors Act, Section 10, 33 USC 403; Clean Water Act, Section 404, 33 USC 1344; Marine Protection, Research, and Sanctuaries Act, Section 103, 33 USC 1413; Regulatory Program of the U.S. Army Corps of Engineers; Final Rule for 33 CFR Parts 320-332.

Principal Purpose: The information that you provide will be used in evaluating your request to determine whether there are any aquatic resources within the project area subject to federal jurisdiction under the regulatory authorities referenced above.

Routine Uses: This information may be shared with the Department of Justice and other federal, state, and local government agencies, and the public, and may be made available as part of a public notice as required by federal law. Your name and property location where federal jurisdiction is to be determined will be included in the approved jurisdictional determination (AJD), which will be made available to the public on the District's website and on the Headquarters USACE website.

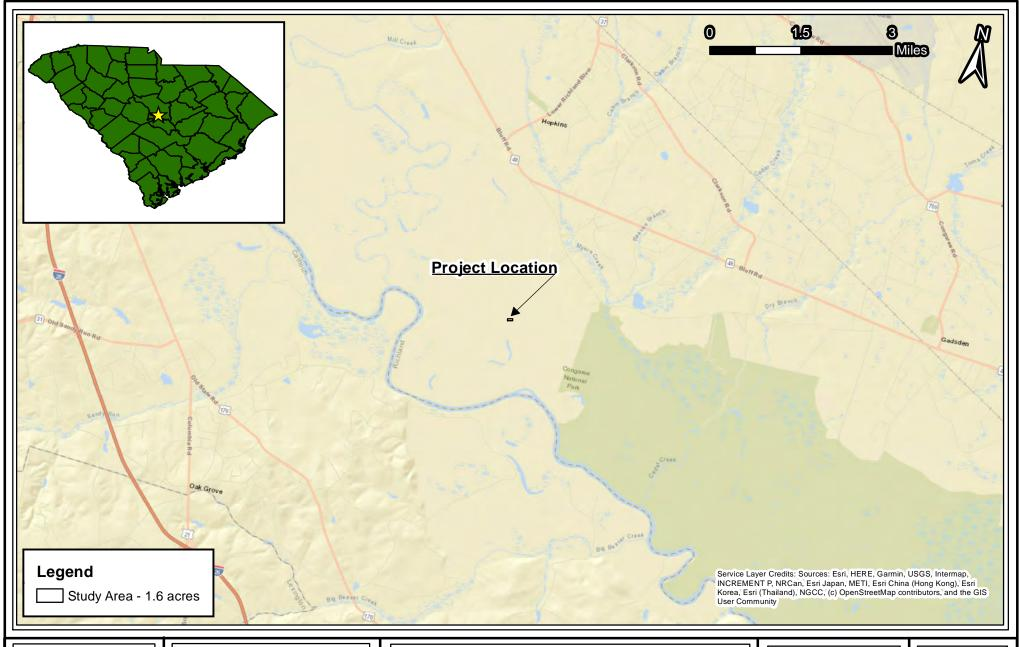
Disclosure: Submission of requested information is voluntary; however, if information is not provided, the request for an jurisdictional determination cannot be evaluated nor can a jurisdictional determination be issued. can a jurisdictional determination be issued.

III. TYPE OF REQUEST:	
Delineation Concurrence¹	
Approved ² Jurisdictional Determination (AJD) Only	
Preliminary³ Jurisdictional Determination (PJD) Only	
Approved Jurisdictional Determination (AJD) with submitted Department of the Army permit application	al of a Pre-Construction Notification or
Preliminary Jurisdictional Determination (PJD) with submit Department of the Army permit application	ital of a Pre-Construction Notification or
Delineation of Wetlands and/or Other Aquatic Resources Consultant with submittal of a Pre-Construction Notification determination requested)	Only Conducted By Agent/Environmental or Department of the Army permit application (No jurisdictional
I request that the Corps delineate the wetlands and/or other attached Pre-Construction Notification or Department of t	aquatic resources that may be present on my property with the the Army permit application
I request that the Corps delineate the wetlands and/or other Delineation Only, an AJD or PJD	aquatic resources that may be present on my property with a
"No Permit Required" (NPR) Letter as I believe my propose	d activity is not regulated ⁴
Unclear as to which jurisdictional determination I would like to information to inform my decision	request and require additional
$^{\underline{1}}$ <u>Delineation Concurrence (DC) – A DC</u> provides concurrence that the delin representation of the aquatic resources on-site. A DC does not address the	neated boundaries of wetlands on a property are a reasonable jurisdictional status of the aquatic resources.
² Approved – An AJD is defined in Corps regulations at 33 CFR 331.2. As e office has identified the presence or absence of wetlands and/or other aqua as well as their jurisdictional status. AJDs are valid for 5 years.	xplained in further detail in RGL 16-01, an AJD is used to indicate that this tic resources on a site, including their accurate location(s) and boundaries,
³ Preliminary – A PJD is defined in Corps regulations at 33 CFR 331.2. As a office has identified the approximate location(s) and boundaries of wetlands to regulatory jurisdiction of the Corps of Engineers. Unlike an AJD, a PJD of there are not, jurisdictional aquatic resources on a site, and does not have a	and/or other aquatic resources on a site that are presumed to be subject
⁴ "No Permit Required" (NPR) Letter- A NPR letter may be provided by the (authorization) from the Corps; this letter can only be used if the proposed a occur. A NPR letter cannot be used to indicate the presence or absence of witheir jurisdictional status.	ctivity is not a regulated activity, regardless of whore the potivity may
IV. <u>LEGAL RIGHT OF ENTRY</u>	
By signing below, I am indicating that I have the authority, or am act authority, to and do hereby grant U.S. Army Corps of Engineers per this request for the purposes of conducting on-site investigations (e. determination. I acknowledge that my signature is an affirmation that determination on the properties subject to this request.	sonnel right of entry to legally access the property(ies) subject to
2020 Hampton Street, Room 3063 A	R21200-01-01
Mailing Address	Property Address / TMS #(s)
epps.quinton@richlandcountysc.gov	803-576-208
Email Address	Daytime Phone Number
*Signalure:	Printed Name and Date
'Authorities: Rivers and Harbors Act, Section 10, 33 USC 403; Clean Water Act, Section 103, 33 USC 1413; Regulatory Program of the U.S. Army Corps of Engineers; Final Ru	n 404, 33 USC 1344; Marine Protection, Research, and Sanctuaries Act, Section

subject to federal jurisdiction under the regulatory authorities referenced above.

Routine Uses: This information may be shared with the Department of Justice and other federal, state, and local government agencies, and the public, and may be made available as part of a public notice as required by federal law. Your name and property location where federal jurisdiction is to be determined will be included in the approved jurisdictional determination (AJD), which will be made available to the public on the District's website and on the Headquarters USACE website.

Disclosure: Submission of requested information is voluntary; however, if information is not provided, the request for an jurisdictional determination cannot be evaluated nor can a jurisdictional determination be issued.







Project Location Map

Richland County, South Carolina 74 of 226

Date:		
Date: January	30,	2022

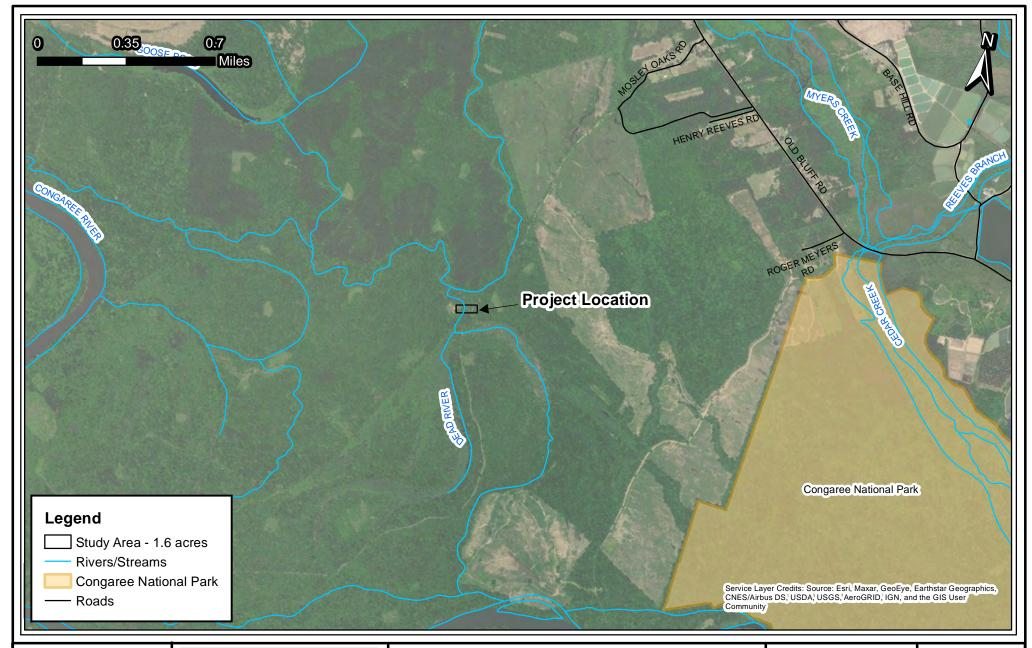
Scale:

1 in = 2 miles

Job No.:

: 21-117

Drawn By: Checked By: WCB







Project Vicinity Map

Richland County, South Carolina 75 of 226

Date:		
January	30,	2022

Scale: 1 in = 2,000 feet

Job No.:

21-117

Drawn By: CLB Checked By: WCB







Aerial Map

Richland County, South Carolina 76 of 226

Date:
January 30, 2021

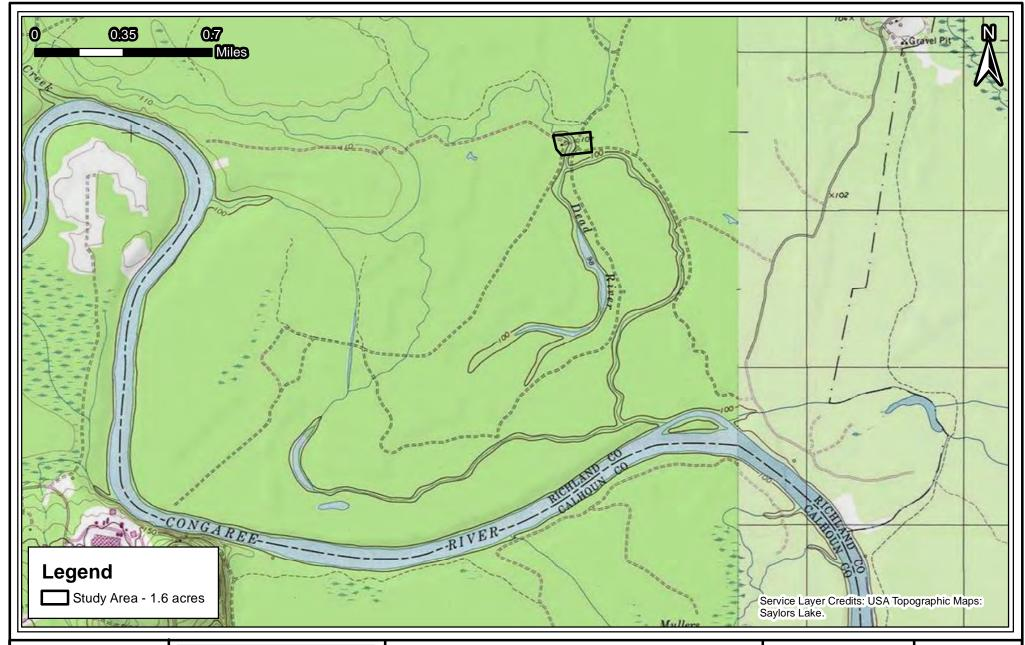
Scale:

1 in = 100 ft

Job No.:

21-117

Drawn By: Checked By: WCB







Topographic Map

Richland County, South Carolina 77 of 226

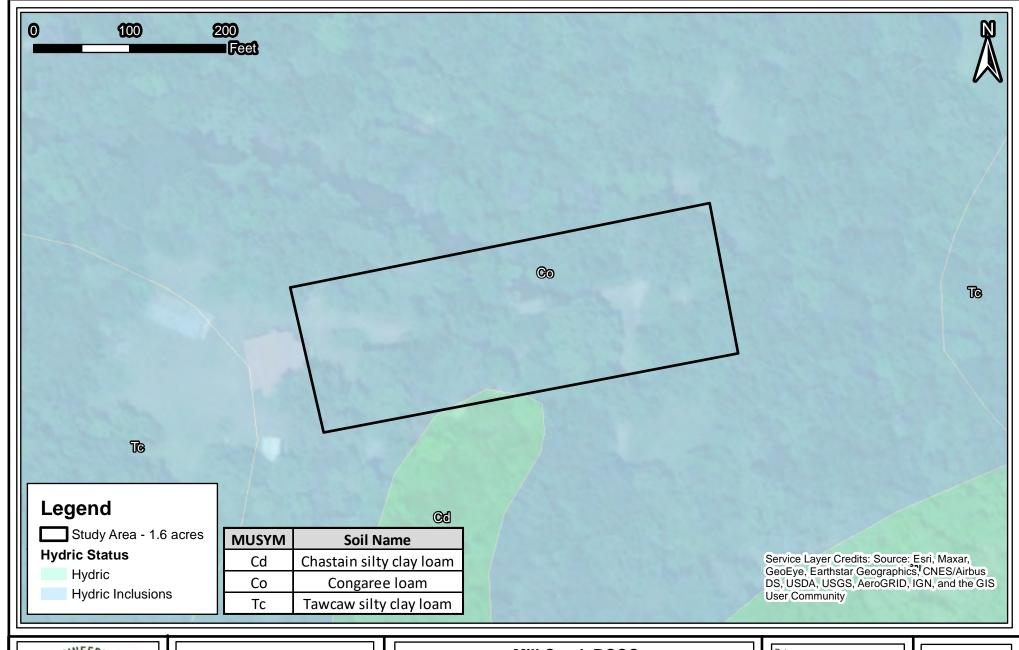
Date:	
January 30	, 2022

Scale: 1 in = 2,000 feet

1 in = 2,000 feet

21-117

Drawn By: Checked By: WCB







Soil Survey Map

Richland County, South Carolina 78 of 226

Date:	
January 30,	202

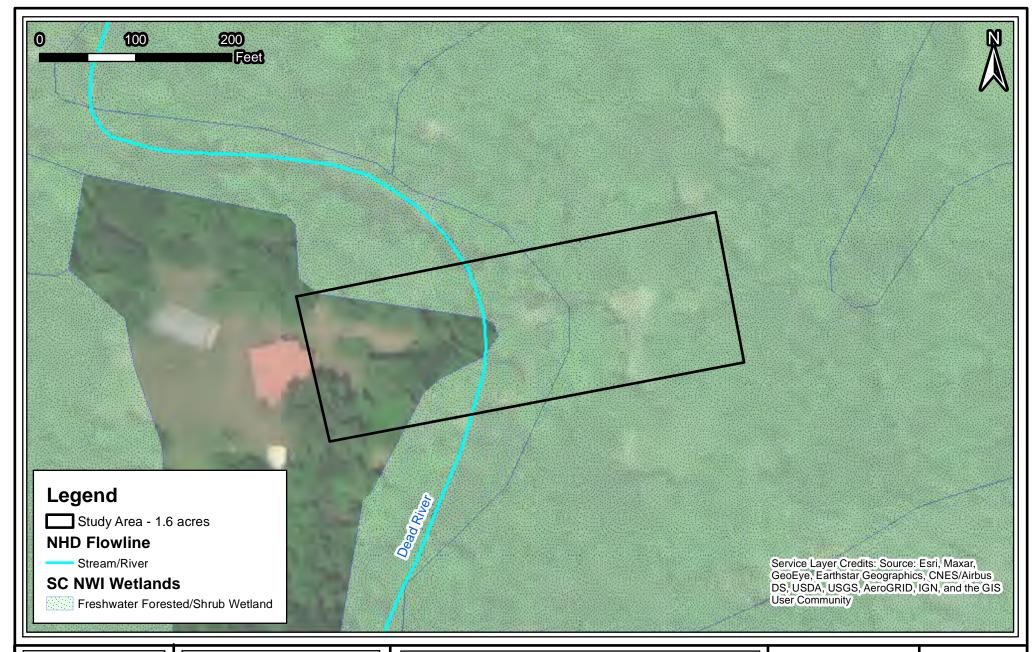
Scale:

1 in = 100 ft

Job No.:

21-117

Drawn By: Checked By: WCB







NWI & NHD Map

Richland County, South Carolina 79 of 226

Date:		
January	30,	2021

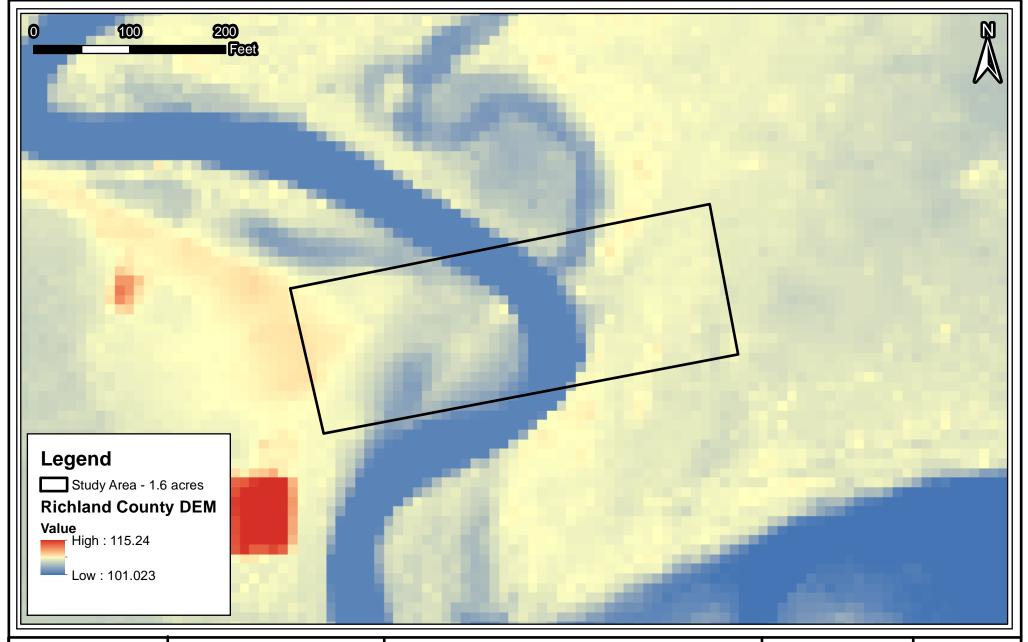
Scale:

1 in = 100 ft

Job No.:

21-117

Drawn By: Checked By: WCB







Digital Elevation Model Map

Richland County, South Carolina 80 of 226

Date:		
January	30.	2021

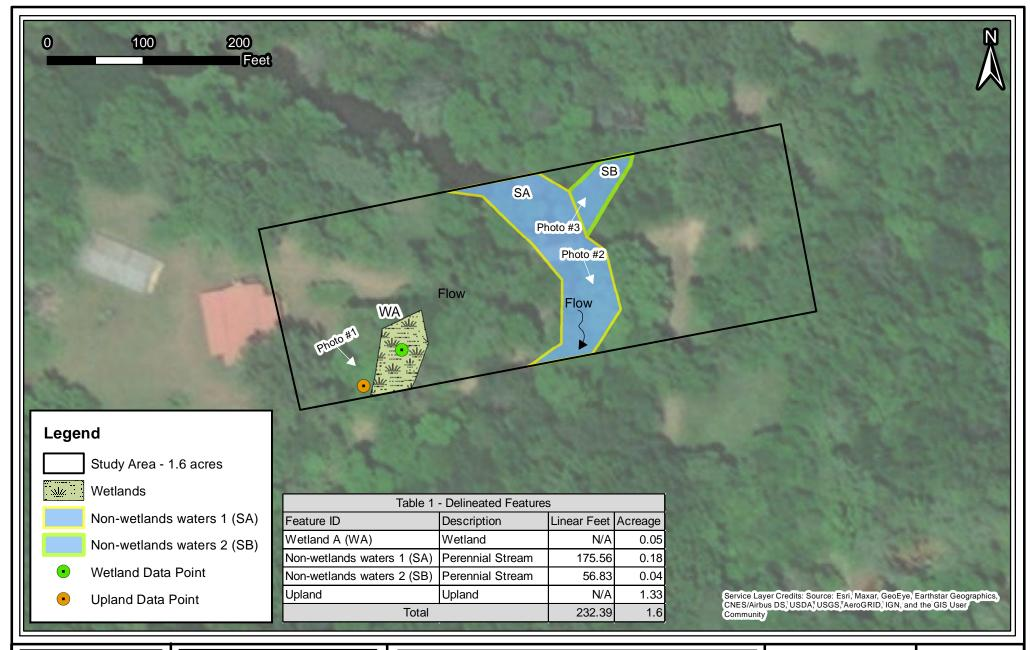
Scale:

1 in = 100 ft

Job No.:

ZCB

21-117 Checked By: WCB Drawn By:







Aquatic Resources Map

Richland County, South Carolina 81 of 226

Date:
February 3, 2022
Scale:

1 in = 80 feet

Job No.:

21-117

Drawn By: Checked By: WCB





Photo 1 WA Photo facing southeast

Photo 2 SA Photo facing south



Photo 3
SB
Photo facing northeast

U.S. Army Corps of Engineers

WETLAND DETERMINATION DATA SHEET – Atlantic and Gulf Coastal Plain Region

See ERDC/EL TR-07-24; the proponent agency is CECW-CO-R

OMB Control #: 0710-xxxx, Exp: Pending Requirement Control Symbol EXEMPT: (Authority: AR 335-15, paragraph 5-2a)

Project/Site: Mill Creek RCCC Bridge Repla	acement	City/County: Saylors La	ake/Richland	Sampling Date: 07-27-21	
Applicant/Owner: Richland County Cons	servation Commission		State: SC	Sampling Point: Up A	
Investigator(s): Three Oaks Engineering	Sec	tion, Township, Range:	Saylors Lake, SC (202		
Landform (hillside, terrace, etc.): None		relief (concave, convex,		•	
	_	Long: -		Datum: NAD83	
Soil Map Unit Name: Co - Congaree Loam	Eut. 00.002004		NWI classifica		
Are climatic / hydrologic conditions on the sit	a typical for this time of year?	Voc. V	No (If no, e		
, ,					
Are Vegetation, Soil, or Hydro				? Yes X No	
Are Vegetation, Soil, or Hydro			plain any answers in R	•	
SUMMARY OF FINDINGS – Attach	ı site map showing san	npling point locat	ions, transects, ir	mportant features, etc.	
Hydrophytic Vegetation Present?	Yes X No	Is the Sampled Area			
Hydric Soil Present?		within a Wetland?	Yes	No X	
Wetland Hydrology Present?	Yes No X				
Remarks:	•				
HADBOLOGA					
HYDROLOGY			Casandamiliadiastana	(mainings) and \$1.00 mag as since \$1.	
Wetland Hydrology Indicators: Primary Indicators (minimum of one is requi	ired: check all that apply)		·	(minimum of two required)	
			Surface Soil Crac		
Surface Water (A1)	Aquatic Fauna (B13) Marl Deposits (B15) (LR	D III		ed Concave Surface (B8)	
High Water Table (A2) Saturation (A3)	Hydrogen Sulfide Odor (Drainage Patterns (B10)		
Water Marks (B1)	Oxidized Rhizospheres				
Sediment Deposits (B2)	Presence of Reduced Iro				
Drift Deposits (B3)	Recent Iron Reduction in			on Aerial Imagery (C9)	
Algal Mat or Crust (B4)	Thin Muck Surface (C7)	` '	Geomorphic Posi	• • • •	
Iron Deposits (B5)	Other (Explain in Remark		Shallow Aquitard		
Inundation Visible on Aerial Imagery (B		,	X FAC-Neutral Test		
Water-Stained Leaves (B9)	,		Sphagnum Moss		
Field Observations:			<u> </u>	. , , , , , , , , , , , , , , , , , , ,	
	No X Depth (inches):				
Water Table Present? Yes	No X Depth (inches):				
Saturation Present? Yes	No X Depth (inches):	Wetland	Hydrology Present?	Yes No _ X	
(includes capillary fringe)					
Describe Recorded Data (stream gauge, mo	onitoring well, aerial photos, pr	revious inspections), if a	available:		
Remarks:					
Nemarks.					

VEGETATION (Five Strata) – Use scientific names of plants. Sampling Point: Up A Absolute Indicator Tree Stratum (Plot size: 30 ft) **Dominance Test worksheet:** % Cover Species? Status Quercus michauxii Yes **FACW** 1. **Number of Dominant Species** Liquidambar styraciflua FAC That Are OBL, FACW, or FAC: 2. Yes (A) 3. **Total Number of Dominant** Species Across All Strata: 4. (B) 5. Percent of Dominant Species That Are OBL, FACW, or FAC: 6. 80.0% (A/B) Prevalence Index worksheet: =Total Cover 50% of total cover: 20% of total cover: Total % Cover of: Sapling Stratum (Plot size: 30 ft) **OBL** species x 1 =Liquidambar styraciflua **FACW** species 10 x2 =2. **FAC** species 13 x 3 = 3. **FACU** species 40 x 4 = 4. **UPL** species 0 x 5 = 0 5. Column Totals: 63 219 (A) (B) Prevalence Index = B/A = 3.48 5 =Total Cover **Hydrophytic Vegetation Indicators:** 20% of total cover: 1 - Rapid Test for Hydrophytic Vegetation 50% of total cover: 30 ft) X 2 - Dominance Test is >50% Shrub Stratum (Plot size: 3 - Prevalence Index is ≤3.0¹ 1. Liquidambar styraciflua FAC 2. Problematic Hydrophytic Vegetation¹ (Explain) 3. 5. ¹Indicators of hydric soil and wetland hydrology must be present, unless disturbed or problematic. 6. **Definitions of Five Vegetation Strata:** 5 =Total Cover 20% of total cover: 50% of total cover: Tree - Woody plants, excluding woody vines, approximately 20 ft (6 m) or more in height and 3 in. Herb Stratum (Plot size: 30 ft (7.6 cm) or larger in diameter at breast height (DBH). **FACU** Pasalum notatum Yes 2. Arundinaria gigantea **FACW** Sapling - Woody plants, excluding woody vines, approximately 20 ft (6 m) or more in height and less 3. than 3 in. (7.6 cm) DBH. 5. Shrub - Woody Plants, excluding woody vines, approximately 3 to 20 ft (1 to 6 m) in height. 6. 7. Herb - All herbaceous (non-woody) plants, including herbaceous vines, regardless of size, and woody 8. plants, except woody vines, less than approximately 3 9. ft (1 m) in height. Woody Vine - All woody vines, regardless of height. 45 =Total Cover 23 20% of total cover: 50% of total cover: Woody Vine Stratum (Plot size:) 3. 4. Hydrophytic =Total Cover Vegetation 20% of total cover: 50% of total cover: Present? Yes X No

Remarks: (If observed, list morphological adaptations below.)

SOIL Sampling Point: Up A

Profile Desc Depth	cription: (Describe Matrix	to the dep		ument k Featur		cator or	confirm the absence	of indicators.)	
(inches)	Color (moist)	%	Color (moist)	%	Type ¹	Loc ²	Texture	Rer	narks
0-2	7.5yr 5/4	100			- 71		Loamy/Clayey		
2-6	7.5yr 5/4	75	7.5yr 5/6	25		M	Loamy/Clayey		
2-0	7.5yi 5/4	75	7.5yi 5/6			IVI	Loanly/Clayey		
¹ Type: C=C	oncentration, D=Dep	letion RM	=Reduced Matrix	MS=Ma	sked Sa	nd Grain	2l ocation: F	L=Pore Lining, M=	
	Indicators: (Applica					na Orani		or Problematic Hy	
Histosol			Thin Dark Su			R S, T, U)		uck (A9) (LRR O)	
Histic E	pipedon (A2)		Barrier Islan	ds 1 cm	Muck (S	312)	2 cm Mu	uck (A10) (LRR S)	
Black Hi	istic (A3)		(MLRA 15	3B, 153	3D)		Coast P	rairie Redox (A16)	
Hydroge	en Sulfide (A4)		Loamy Muck	•	, , ,	LRR O)	(outsi	de MLRA 150A)	
	d Layers (A5)		Loamy Gley		٠, ,			d Vertic (F18)	
	Bodies (A6) (LRR P		Depleted Ma	•	,		•	de MLRA 150A, 1	•
	ucky Mineral (A7) (LF							nt Floodplain Soils	
	resence (A8) (LRR U uck (A9) (LRR P, T)	')	Depleted Da					ous Bright Floodpla A 153B)	in Soils (F20)
	d Below Dark Surfac	e (A11)			(1-0)		•	rent Material (F21)	
l — ·	ark Surface (A12)	C (ATT)		Marl (F10) (LRR U) Depleted Ochric (F11) (MLRA 151)			Very Shallow Dark Surface (F22)		
	rairie Redox (A16) (N	/ILRA 150						de MLRA 138, 152	` '
	Mucky Mineral (S1) (L			Umbric Surface (F13) (LRR P, T, U)			Barrier Islands Low Chroma Matrix (TS7)		
Sandy G	Gleyed Matrix (S4)		Delta Ochric	(F17) (MLRA 1	51)	(MLR	A 153B, 153D)	
Sandy F	Redox (S5)		Reduced Ve	rtic (F18	3) (MLR 4	A 150A, 1	50B) Other (E	Explain in Remarks)
Stripped	d Matrix (S6)		Piedmont Fle	oodplair	n Soils (F	19) (MLF	RA 149A)		
	ırface (S7) (LRR P, S		Anomalous I	-			·		
	ue Below Surface (S8	3)	(MLRA 14					ors of hydrophytic v	-
(LRR	S, T, U)		Very Shallow Dark Surface (F22) (MLRA 138, 152A in FL, 154)			wetland hydrology must be present, unless disturbed or problematic.			
			(MLRA 13	8, 152A	in FL, 1	54)	unies	s disturbed or prob	lematic.
_	Layer (if observed):								
Type:							Undeia Cail Desas		No. V
Depth (i	ncnes):						Hydric Soil Prese	nt? Yes	No X
Remarks:									

U.S. Army Corps of Engineers

WETLAND DETERMINATION DATA SHEET – Atlantic and Gulf Coastal Plain Region See ERDC/EL TR-07-24; the proponent agency is CECW-CO-R OMB Control #: 0710-xxxx, Exp: Pending Requirement Control Symbol EXEMPT: (Authority: AR 335-15, paragraph 5-2a)

Project/Site: Mill Creek RCCC Bridge Repla	acement	City/County: Saylors L	.ake/Richland	Sampling Date: 07-27-21	
Applicant/Owner: Richland County Cons			State: SC	Sampling Point: WA	
Investigator(s): Three Oaks Engineering		ection, Township, Range:	Saylors Lake SC (202)	. · • <u> </u>	
Landform (hillside, terrace, etc.): None		I relief (concave, convex,		Slope (%): 2	
				' ` ` /	
Subregion (LRR or MLRA): LRR T	Lat: <u>33.832717</u>	Long: -	80.886483	Datum: NAD83	
Soil Map Unit Name: Co - Congaree Loam			NWI classificati	on: PFO1/2F	
Are climatic / hydrologic conditions on the sit	e typical for this time of year	? Yes X	No (If no, e	xplain in Remarks.)	
Are Vegetation, Soil, or Hydro	ologysignificantly distr	urbed? Are "Normal 0	Circumstances" present?	Yes X No	
Are Vegetation, Soil, or Hydro	ologynaturally problem	natic? (If needed, ex	plain any answers in Re	marks.)	
SUMMARY OF FINDINGS – Attach	n site map showing sa	ımpling point locati	ions, transects, im	portant features, etc.	
Hydrophytic Vegetation Present? Hydric Soil Present? Wetland Hydrology Present?	Yes X No Yes X No Yes X No	Is the Sampled Area within a Wetland?	Yes X	No	
Remarks:	res x NO				
HYDROLOGY					
Wetland Hydrology Indicators:			Secondary Indicators (minimum of two required)	
Primary Indicators (minimum of one is requi	ired; check all that apply)		Surface Soil Crack		
Surface Water (A1)	Aquatic Fauna (B13)		Sparsely Vegetate	d Concave Surface (B8)	
High Water Table (A2)	Marl Deposits (B15) (L	.RR U)	Drainage Patterns (B10)		
Saturation (A3)	Hydrogen Sulfide Odor				
Water Marks (B1)		s on Living Roots (C3) Dry-Season Water Table (C2)			
X Sediment Deposits (B2)	Presence of Reduced				
Drift Deposits (B3)	Recent Iron Reduction Thin Muck Surface (C7	Tilled Soils (C6) Saturation Visible on Aerial Imagery (C9) X Geomorphic Position (D2)			
Algal Mat or Crust (B4) Iron Deposits (B5)	Other (Explain in Remains	•	Shallow Aquitard (I		
Inundation Visible on Aerial Imagery (B		arko)	X FAC-Neutral Test	·	
Water-Stained Leaves (B9)	• ,		Sphagnum Moss (
Field Observations:				, (, -,	
Surface Water Present? Yes	No X Depth (inches):			
Water Table Present? Yes	No X Depth (inches				
Saturation Present? Yes	No X Depth (inches	· ——	Hydrology Present?	Yes X No	
(includes capillary fringe)					
Describe Recorded Data (stream gauge, mo	onitoring well, aerial photos,	previous inspections), if a	vailable:		
Remarks:					

2.	Liquidambar styraciflua		Yes Yes	FAC	That Are OBL, FACW, or FAC:6 (A)
3.	Carya glabra	5	Yes Yes	FACU	Total Number of Dominant
4.					Species Across All Strata: 8 (B)
5. 6.					Percent of Dominant Species That Are OBL, FACW, or FAC: 75.0% (A/B)
		2	5 =Total Cover		Prevalence Index worksheet:
	50% of total cover:	13	20% of total cover:	5	Total % Cover of: Multiply by:
Sai	oling Stratum (Plot size: 30)				OBL species 0 $x = 0$
1.	Carya glabra	1	0 Yes	FACU	FACW species 35 x 2 = 70
2.	Liquidambar styraciflua	- 5	Yes	FAC	FAC species 38 x 3 = 114
3.	,,				FACU species 15 x 4 = 60
4.					UPL species 0 x 5 = 0
5.					Column Totals: 88 (A) 244 (B)
6.					Prevalence Index = $B/A = 2.77$
0.			5 =Total Cover		Hydrophytic Vegetation Indicators:
	50% of total cover:	8	20% of total cover:	3	1 - Rapid Test for Hydrophytic Vegetation
Shi		<u> </u>	20 % Of total cover.		X 2 - Dominance Test is >50%
1.		8	3 Yes	FAC	\times 2 - Dominance Test is >50% \times 3 - Prevalence Index is $\le 3.0^1$
2.	Ligustrum sinense		165	TAC	
					Problematic Hydrophytic Vegetation ¹ (Explain)
3.					
4.					
5.					¹ Indicators of hydric soil and wetland hydrology must be
6.					present, unless disturbed or problematic.
			=Total Cover		Definitions of Five Vegetation Strata:
	50% of total cover:	4	20% of total cover:	2	Tree – Woody plants, excluding woody vines,
He	b Stratum (Plot size:)				approximately 20 ft (6 m) or more in height and 3 in. (7.6 cm) or larger in diameter at breast height (DBH).
1.	Carex sp.	2	0 Yes	FACW	(7.0 cm) of larger in diameter at breast height (BBH).
2.	Chasmanthium latifolium	2	0 Yes	FAC	Sapling – Woody plants, excluding woody vines,
3.					approximately 20 ft (6 m) or more in height and less
4.					than 3 in. (7.6 cm) DBH.
5.					Shrub - Woody Plants, excluding woody vines,
6.					approximately 3 to 20 ft (1 to 6 m) in height.
7.					Herb – All herbaceous (non-woody) plants, including
8.					herbaceous vines, regardless of size, and woody
9.					plants, except woody vines, less than approximately 3 ft (1 m) in height.
10.					
11.					Woody Vine – All woody vines, regardless of height.
		4	0 =Total Cover		
	50% of total cover:	20	20% of total cover:	8	
Wc	ody Vine Stratum (Plot size:)				
1.					
2.					
3.					
4.					
5.					1
			=Total Cover		Hydrophytic Vegetation
	50% of total cover:		20% of total cover:		Present? Yes X No
Po	marks: (If observed, list morphological adaptation	ne holo			
IV6	nairo. (ii observeu, list morphological adaptatio	טואט פוויס	·vv. <i>j</i>		

SOIL Sampling Point: WA

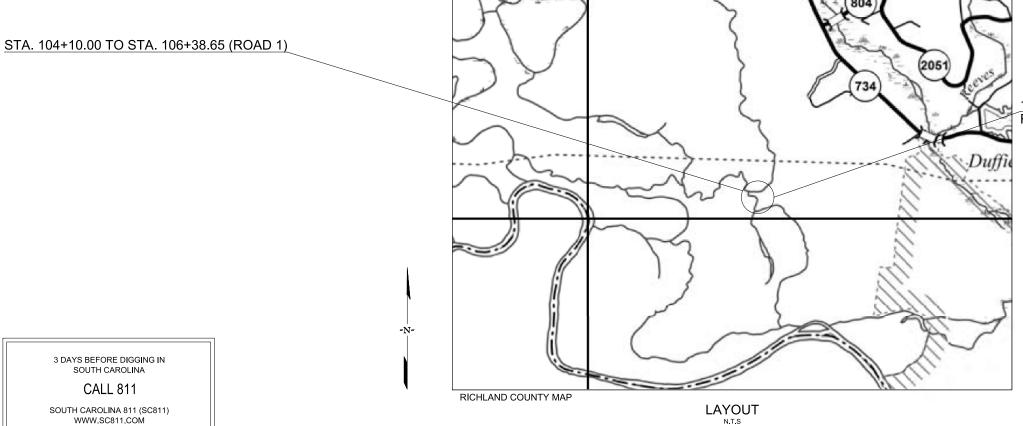
	ription: (Describe t	o the dep				ator or co	onfirm the absence	of indicators.)		
Depth (inches)	Matrix	0/		k Featur		Loc ²	Taxtura	Domo	arleo	
(inches)	Color (moist)	<u>%</u>	Color (moist)	<u>%</u>	Type ¹	LOC	Texture	Rema	arks	
0-2	7.5yr 5/4	100					Loamy/Clayey	-		
2-12	7.5yr 6/2	70	7.5yr 5/4	30		M	Loamy/Clayey		_	
								-		
								-		
1- 0.0							21			
	oncentration, D=Deple					Grains.		PL=Pore Lining, M=N		
Histosol	Indicators: (Applical	ole to all L	rks, uniess otne. Thin Dark Su		-	S T 11)		for Problematic Hyd Muck (A9) (LRR O)	ric Soils :	
	pipedon (A2)		Barrier Island			-		Muck (A3) (LRR S)		
Black His			(MLRA 15		,	12)		Prairie Redox (A16)		
	n Sulfide (A4)		Loamy Muck		-	RR O)		side MLRA 150A)		
	Layers (A5)		Loamy Gleye			,	•	ed Vertic (F18)		
Organic	Bodies (A6) (LRR P,	T, U)	X Depleted Ma	trix (F3))		(out	side MLRA 150A, 150	B)	
5 cm Mu	cky Mineral (A7) (LR	R P, T, U)	Redox Dark	Surface	(F6)		Piedm	ont Floodplain Soils (F	19) (LRR P, T)	
Muck Pro	esence (A8) (LRR U)		Depleted Da	rk Surfa	ice (F7)		Anoma	alous Bright Floodplair	Soils (F20)	
1 cm Mu	ck (A9) (LRR P, T)		Redox Depre	essions	(F8)		(MLF	RA 153B)		
	Below Dark Surface	(A11)	Marl (F10) (LRR U)				Red Parent Material (F21)			
	ark Surface (A12)		Depleted Ochric (F11) (MLRA 151)				Very Shallow Dark Surface (F22)			
	rairie Redox (A16) (M		· 					side MLRA 138, 152A		
	lucky Mineral (S1) (LI	RR (0, 5)	Umbric Surface (F13) (LRR P, T, U) Delta Ochric (F17) (MLRA 151)				Barrier Islands Low Chroma Matrix (TS7) (MLRA 153B, 153D)			
	eleyed Matrix (S4) edox (S5)		Reduced Ver			-	-	(Explain in Remarks)		
	Matrix (S6)		Piedmont Flo					(Explain in Remarks)		
	face (S7) (LRR P, S,	T. U)	Anomalous E							
	e Below Surface (S8)	-	(MLRA 14	_				tors of hydrophytic ve	getation and	
	S, T, U)		Very Shallow Dark Surface (F22)				wetland hydrology must be present,			
•			(MLRA 138, 152A in FL, 154)				unless disturbed or problematic.			
Restrictive L	_ayer (if observed):									
Type:	, , ,									
Depth (ir	nches):						Hydric Soil Pres	ent? Yes ^X	No	
Remarks:	· <u></u>									

=	INDEX OF OTTEET	<u> </u>
SHEET NO.	DESCRIPTION	SHEET
1	TITLE SHEET	1
2	QUANTITY SHEET	1
3	TYPICAL SECTION SHEET	1
5	GENERAL NOTES SHEET	1
5A	REFERENCE DATA SHEET	1
6 - 6A	PLAN AND PROFILE SHEETS	2
X1 – X3	CROSS SECTIONS	3
		TOTAL SHEETS 10





BRIDGE REPLACEMENT OVER MILL CREEK



100'-0" x 18'-0" CONCRETE BRIDGE FROM STA. 105+00.00 TO STA. 106+00.00

NPDES PERMIT INFORMATION							
Disturbed Area	a = Acre(s) = Acre(s)						
Approxii Begin Latitude Longitude	mate Location of Roadway is 33°49'59"N 80°53'11"W						
End Latitude Longitude	33°49'59"N 80°53'9"W						
Hydraulic and NPDES Design							

SEPI, Inc

3 DAYS BEFORE DIGGING IN SOUTH CAROLINA

CALL 811

SOUTH CAROLINA 811 (SC811) WWW.SC811.COM


RAILROAD INVOLVEMENT? YES (NO

	ROAD 1	ROAD 2	TOTAL (MILES)
NET LENGTH OF ROADWAY	0.024	0.013	0.037
NET LENGTH OF BRIDGES	0.019	=	0.019
NET LENGTH OF PROJECT	0.043	0.013	0.056
LENGTH OF EXCEPTIONS	-	_	_
GROSS LENGTH OF PROJECT	0.043	0.013	0.056

EQUALITIES IN STATIONING: NONE

NOTE: EXCEPT AS MAY OTHERWISE BE SPECIFIED ON THE PLANS OR IN THE SPECIAL PROVISIONS, ALL MATERIALS AND WORKMANSHIP ON THIS PROJECT SHALL CONFORM TO THE SOUTH CAROLINA DEPARTMENT OF TRANSPORTATION STANDARD SPECIFICATIONS FOR HIGHWAY CONSTRUCTION (2007 EDITION) AND THE STANDARD DRAWINGS FOR ROAD CONSTRUCTION IN EFFECT AT THE RELEASE OF THE FINAL RFP.





SCENT SUMMARY OF ESTIMATED QUANTITIES - CONSTRUCTION PLANS REVIEW

FED. RD. DIV. NO.	STATE	COUNTY	PROJECT ID	ROUTEROAD NO.	SHEET NO.
3	sc	RICHLAND	1 - 3	9	2

ITEM NO.	PAYITEM	QUANTITY	QUANTITY	PAY UNIT
1031000	MOBILIZATION	1.000		LS
2011000	CLEARING & GRUBBING WITHIN RIGHT OF WAY	1.000		LS
2031200	SITE EXCAVATION	1.000		LS
3050106	GRADED AGGREGATE BASE COURSE (6" UNIFORM)	260.000		SY
6510105	FLAT SHEET, TYPE III, FIXED SZ. & MSG. SIGN	12.000		SF
6531210	U-SECTION POST FOR SIGN SUPPORTS - 3P	52.000		LF
8100100	PERMANENT COVER	0.100		AC
8131000	SODDING	0.520		MSY
8152007	SEDIMENT TUBES FOR DITCH CHECKS	100.000		LF
8153000 8153090	SILT FENCE REPLACE/REPAIR SILT FENCE	550.000 55.000		LF LF
8154050	REMOVAL OF SILT RETAINED BY SILT FENCE	138.000		LF
				+

ГЕМ NO.	PAYITEM	COMPUTED QUANTITY	INCIDENTAL QUANTITY	PAY UNIT
			1	_
				_
				_
			1	-
			1	
				1
				+
			+	+
				+
			+	
			+	
				1
			1	1
				1
			+	+
			+	1
				1
				1
			+	1
			+	+
1			1	- 1







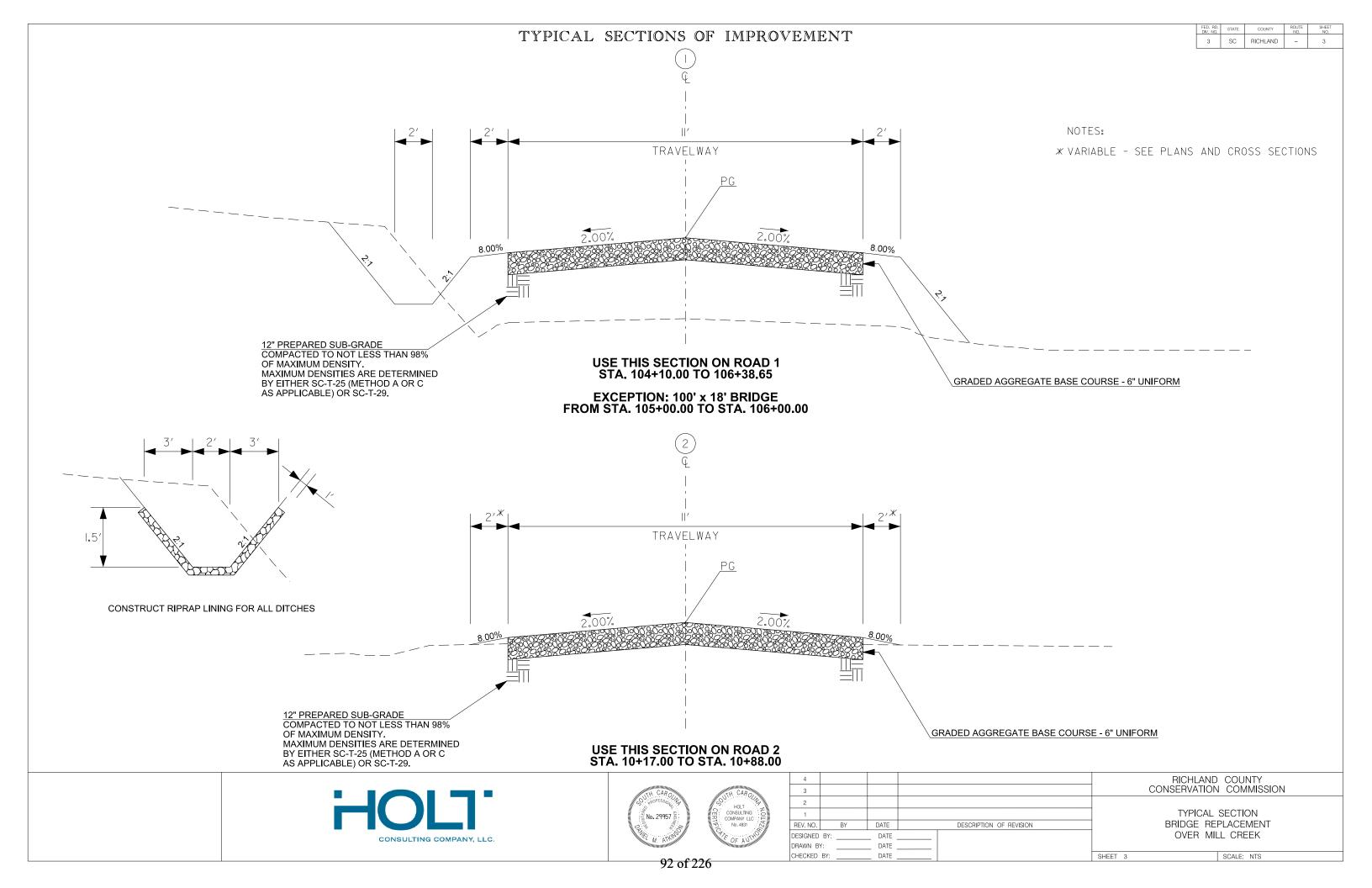
4				
3				
2				
1				
REV. NO.	BY	DATE	DESCRIPTION OF REVISION	
DESIGNED	BY:	_ DATE		
DRAWN B	Y:	_ DATE .		
CHECKED	BY:	DATE		SHEE

RICHLAND COUNTY CONSERVATION COMMISSION

> QUANTITY SHEET BRIDGE REPLACEMENT OVER MILL CREEK

SHEET 2

SCALE: NTS



GENERAL CONSTRUCTION NOTES

- THIS PROJECT WILL CONSIST OF THE GRADING, DRAINAGE AND CONSTRUCTION OF APPROXIMATELY 140 LF OF ROADWAY, LOCATED IN RICHLAND COUNTY, SOUTH CAROLINA.
- HORIZONTAL AND VERTICAL SURVEYS WERE PERFORMED BY SEPI, INC. AND ARE BASED ON NAD 83 STATE PLANE COORDINATES AND NAVD 88 ELEVATIONS SHOWN AT CONTROL POINTS AND BENCHMARKS ON THE PLANS.
- CLEARING & GRUBBING OPERATIONS WILL BE PERFORMED ONLY IN THE IMMEDIATE AREA NECESSARY FOR THE CONSTRUCTION OF THE ROADWAY AND ALL WORK ASSOCIATED WITH THE PROJECT 3.
- DISTURBED AREAS WILL BE RE-SEEDED AS SOON AS POSSIBLE FOLLOWING COMPLETION OF CONSTRUCTION ACTIVITIES IN THAT LOCATION. ALL SEEDED AREAS WILL BE FERTILIZED, RESEEDED, AND MULCHED AS NECESSARY OR AS DIRECTED BY THE ENGINEER TO ACHIEVE AN EROSION-RESISTANT VEGETATIVE COVER. METHOD "C" SHALL BE USED ON THIS PROJECT IN ACCORDANCE WITH THE STANDARD SPECIFICATIONS, SECTION, 910 4127
- CLEANING OF EXISTING OUTFALLS SHALL BE PAID FOR UNDER CLEARING AND GRUBBING.
- THE COST FOR CONSTRUCTION STAKES, LINES AND GRADES SHALL BE CONSIDERED INCIDENTAL TO THE PROJECT AND INCLUDED IN THE COST FOR OTHER ITEMS.
- THE CONTRACTOR SHALL REMOVE ALL SEDIMENT AND DEBRIS FROM ALL PIPES WITHIN THE PROJECT LIMITS UPON COMPLETION OF THE WORK.
- ALL EXISTING ROADWAY SIGNAGE AFFECTED BY CONSTRUCTION ACTIVITIES SHALL BE RELOCATED, REUSED OR REPLACED AS INDICATED ON THE PLANS OR AS DEEMED NECESSARY TO PERFORM THE WORK. IF ROADWAY REMAINS OPEN TO TRAFFIC DURING CONSTRUCTION, ALL SIGNS THAT ARE TO BE RELOCATED SHALL BE ERECTED IN A TEMPORARY MANNER THAT DOES NOT IMPEDE TRAFFIC FLOW. ANY SIGN MESSAGE THAT CONFLICTS WITH THE CONSTRUCTION TRAFFIC CONTROL SIGNAGE SHALL BE COVERED OR TEMPORARILY REMOVED.
- THE CONTRACTOR SHALL ADHERE TO THE WEIGHT LIMITS PRESCRIBED ON SCDOT/COUNTY MAINTAINED ROADS
 FOR HAULING EQUIPMENT AND/OR MATERIALS TO AND FROM THIS SITE. THE CONTRACTOR SHALL BE HELD RESPONSIBLE FOR ANY DAMAGES TO
 THE ROADS AND/OR UTILITIES DUE TO NONCOMPLIANCE OF WEIGHT LIMIT REGULATIONS.
- THE RICHLAND COUNTY DEPARTMENT OF TRANSPORTATION AND/OR THEIR CONSULTANT MUST SPECIFICALLY AUTHORIZE CHANGES INVOLVING INCREASED COST OF PROJECT OR CHANGES IN ALIGNMENT
- THE CONTRACTOR SHALL GRADE FOR POSITIVE DRAINAGE IN CONFORMANCE WITH THE PROPOSED DRAINAGE PATTERNS ON THE PLANS.
- THE CONTRACTOR MUST NOT OCCUPY ANY NON-PERMITTED WETLAND AREAS

UTILITY INFORMATION

- THE LOCATIONS OF EXISTING UTILITIES SHOWN ON THE PLANS HAVE BEEN DETERMINED FROM AVAILABLE INFORMATION AND ARE PROVIDED FOR THE CONVENIENCE OF THE CONTRACTOR. THE ENGINEER ASSUMES NO RESPONSIBILITY FOR THE ACCURACY OR COMPLETENESS OF THE UTILITIES INFORMATION SHOWN ON THE DRAWINGS. IT IS THEREFORE THE CONTRACTOR'S RESPONSIBILITY TO CONFIRM THAT THE PROPER COORDINATION WITH THE VARIOUS UTILITY OWNERS HAS BEEN PERFORMED.
- THE CONTRACTOR SHALL COOPERATE WITH THE UTILITY OWNERS DURING RELOCATION OPERATIONS. THE CONTRACTOR SHALL EXERCISE CAUTION WHEN CROSSING AN UNDERGROUND UTILITY WHETHER SHOWN ON THE DRAWINGS OR LOCATED BY THE UTILITY COMPANY. COST OF DAMAGES TO ANY UTILITIES AS A RESULT OF CONSTRUCTION SHALL BE THE RESPONSIBILITY OF THE CONTRACTOR.



3 SC RICHLAND

- IF NECESSARY, SLOPES, WHICH EXCEED EIGHT (8) VERTICAL FEET SHOULD BE STABILIZED WITH SYNTHETIC OR VEGETATIVE MATS, IN ADDITION TO HYDROSEDING. IT MAY BE NECESSARY TO INSTALL TEMPORARY SLOPE DRAINS DURING CONSTRUCTION. TEMPORARY BERMS MAY BE NEEDED UNTIL THE SLOPE IS BROUGHT TO GRADE.
- STABILIZATION MEASURES SHALL BE INITIATED AS SOON AS PRACTICABLE IN PORTIONS OF THE SITE WHERE CONSTRUCTION ACTIVITIES HAVE TEMPORARILY OR PERMANENTLY CEASED, BUT IN NO CASE MORE THAN FOURTEEN (14) DAYS AFTER WORK HAS CEASED, EXCEPT AS STATED BELOW.
 -WHERE STABILIZATION BY THE 14TH DAY IS PRECLUDED BY SNOW COVER OR FROZEN GROUND CONDITIONS STABILIZATION MEASURES MUST BE INITIATED AS SOON AS PRACTICABLE.
 -WHERE CONSTRUCTION ACTIVITY ON A PORTION OF THE SITE IS TEMPORARILY CEASED, AND EARTH-DISTURBING ACTIVITIES WILL BE RESUMED WITHIN 14 DAYS, TEMPORARY STABILIZATION MEASURES DO NOT HAVE TO BE INITIATED ON THAT PORTION OF THE SITE.
- ALL SEDIMENT AND EROSION CONTROL DEVICES SHALL BE INSPECTED ONCE EYERY CALENDAR WEEK. IF PERIODIC INSPECTION OR OTHER INFORMATION INDICATES THAT A BMP HAS BEEN INAPPROPRIATELY OR INCORRECTLY INSTALLED, THE PERMITTEE MUST ADDRESS THE NECESSARY REPLACEMENT OR MODIFICATION REQUIRED TO CORRECT THE BMP WITHIN 48 HOURS OF IDENTIFICATION.
- PROVIDE SILT FENCE AND/OR OTHER CONTROL DEVICES, AS MAY BE REQUIRED. TO CONTROL SOIL EROSION DURING UTILITY CONSTRUCTION. ALL DISTURBED AREAS SHALL BE CLEANED, GRADED, AND STABILIZED WITH GRASSING IMMEDIATELY AFTER THE UTILITY INSTALLATION, FILL, COVER, AND TEMPORARY SEEDING AT THE END OF EACH DAY ARE RECOMMENDED. IF WATER IS ENCOUNTERED WHILE TRENCHING, THE WATER SHOULD BE FILTERED TO REMOVE SEDIMENT BEFORE BEING PUMPED BACK INTO ANY WATERS OF THE STATE.
- ALL EROSION CONTROL DEVICES SHALL BE PROPERLY MAINTAINED DURING ALL PHASES OF CONSTRUCTION UNTIL THE COMPLETION OF ALL CONSTRUCTION ACTIVITIES AND ALL DISTURBED AREAS HAVE BEEN STABILIZED. ADDITIONAL CONTROL DEVICES MAY BE REQUIRED DURING CONSTRUCTION IN ORDER TO CONTROL EROSION AND/OR OFFSITE SEDIMENTATION. ALL TEMPORARY CONTROL DEVICES SHALL BE REMOVED ONCE CONSTRUCTION IS COMPLETE AND THE SITE IS STABILIZED.
- THE CONTRACTOR MUST TAKE NECESSARY ACTION TO MINIMIZE THE TRACKING OF MUD ONTO PAVED ROADWAY(S) FROM CONSTRUCTION AREAS AND THE GENERATION OF DUST. THE CONTRACTOR SHALL DAILY REMOVE MUD/SOIL FROM PAVEMENT, AS MAY BE REQUIRED.
- RESIDENTIAL SUBDIVISIONS REQUIRE EROSION CONTROL FEATURES FOR INFRASTRUCTURE AS WELL AS FOR INDIVIDUAL LOT CONSTRUCTION. INDIVIDUAL PROPERTY OWNERS SHALL FOLLOW THESE PLANS DURING CONSTRUCTION OR OBTAIN APPROVAL OF AN INDIVIDUAL PLAN IN ACCORDANCE WITH S.C REG. 72-300 ET SEQ. AND SCRIO0000.
- TEMPORARY DIVERSION BERMS AND/OR DITCHES WILL BE PROVIDED AS NEEDED DURING CONSTRUCTION TO PROTECT WORK AREAS FROM UPSLOPE RUNOFF AND/OR TO DIVERT SEDIMENT-LADEN WATER TO APPROPRIATE TRAPS OR STABLE OUTLETS.
- WATERS OF THE STATE (WOS), INCLUDING WETLANDS, ARE TO BE FLAGGED OR OTHERWISE CLEARLY MARKED IN THE FIELD. A DOUBLE ROW OF FENCE IS TO BE INSTALLED IN ALL AREAS WHERE A SO-FOOT BUFFER CAN'T BE MAINTAINED BETWEEN THE DISTURBED AREA AND ALL WAS. A DOT BUFFER SHOULD BE MAINTAINED BETWEEN THE LAST ROW OF SILT FENCE AND ALL WAS.
- LITTER CONSTRUCTION DEBRIS, OILS FUELS, AND BUILDING PRODUCTS WITH SIGNIFICANT POTENTIAL FOR IMPACT (SUCH AS STOCKPILES OF FRESHLY TREATED LUMBER) AND CONSTRUCTION CHEMICALS THAT COULD BE EXPOSED TO STORM WATER MUST BE PREVENTED FROM BECOMING A POLLUTANT SOURCE IN STORM WATER DISCHARGES.
- A COPY OF THE SWPPP, INSPECTIONS RECORDS, AND RAINFALL DATA MUST BE RETAINED AT THE CONSTRUCTION SITE OR A NEARBY LOCATION EASILY ACCESSIBLE DURING NORMAL BUSINESS HOURS, FROM THE DATE OF COMMENCEMENT OF CONSTRUCTION ACTIVITIES TO THE DATE THAT FINAL STABILIZATION IS REACHED.
- INITIATE STABILIZATION MEASURES ON ANY EXPOSED STEEP SLOPE (3H:IV OR GREATER) WHERE LAND-DISTURBING ACTIVITIES HAVE PERMANENTLY OR TEMPORARILY CEASED, AND WILL NOT RESUME FOR A PERIOD OF 7 CALENDAR DAYS.
- MINIMIZE SOIL COMPACTION AND, UNLESS INFEASIBLE, PRESERVE TOPSOIL.
- MINIMIZE THE DISCHARGE OF POLLUTANTS FROM EQUIPMENT AND VEHICLE WASHING, WHEEL WASH WATER, AND OTHER WASH WATERS. WASH WATERS MUST BE TREATED IN A SEDIMENT BASIN OR ALTERNATIVE CONTROL THAT PROVIDES EQUIVALENT OR BETTER TREATMENT PRIOR TO DISCHARGE;
- MINIMIZE THE DISCHARGE OF POLLUTANTS FROM DEWATERING OF TRENCHES AND EXCAVATED AREAS. THESE DISCHARGES ARE TO BE ROUTED THROUGH APPROPRIATE RMPS
- THE FOLLOWING DISCHARGES FROM SITES ARE PROHIBITED:
 -WASTEWATER FROM WASHOUT OF CONCRETE, UNLESS MANAGED BY AN APPROPRIATE CONTROL; FOR THIS PROJECT, NO CONCRETE WASHOUTS TO BE ALLOWED WITHIN PROJECT LIMITS; CONTRACTOR TO COORDINATE FOR APPROPRIATE OFFSITE LOCATION.
 -WASTEWATER FROM WASHOUT AND CLEANOUT OF STUCCO, PAINT, FORM RELEASE OILS, CURING COMPOUNDS AND OTHER CONSTRUCTION MATERIALS;
 -FUELS, OILS, OR OTHER POLLUTANTS USED IN VEHICLE AND EQUIPMENT OPERATION AND MAINTENANCE; AND
 -SOAPS OR SOLVENTS USED IN VEHICLE AND EQUIPMENT WASHING.
- AFTER CONSTRUCTION ACTIVITIES BEGIN, INSPECTIONS MUST BE CONDUCTED AT A MINIMUM OF AT LEAST ONCE EVERY CALENDAR WEEK AND MUST BE CONDUCTED UNTIL FINAL STABILIZATION IS REACHED ON ALL AREAS OF THE CONSTRUCTION SITE.
- IF EXISTING BMPS NEED TO BE MODIFIED OR IF ADDITIONAL BMPS ARE NECESSARY TO COMPLY WITH THE REQUIREMENTS OF THIS PERMIT AND/OR SC'S WATER QUALITY STANDARDS, IMPLEMENTATION MUST BE COMPLETED BEFORE THE NEXT STORM EVENT WHENEVER PRACTICABLE. IF IMPLEMENTATION BEFORE THE NEXT STORM EVENT IS IMPRACTICABLE, THE SITUATION MUST BE DOCUMENTED IN THE SWPPP AND ALTERNATIVE BMPS MUST BE IMPLEMENTED AS SOON AS REASONABLY POSSIBLE.
- A PRE-CONSTRUCTION CONFERENCE MUST BE HELD FOR EACH CONSTRUCTION SITE WITH AN APPROVED ON-SITE SWPPP PRIOR TO THE IMPLEMENTATION OF CONSTRUCTION ACTIVITES. FOR NON-LINEAR PROJECTS THAT DISTURB 10 ACRES OR MORE THIS CONFERECE MUST BE HELD ON-SITE UNLESS THE DEPARTMENT HAS APPROVED OTHERWISE.

CONSTRUCTION SEQUENCE

RECEIVE NPDES COVERAGE FROM DHEC.
PRE-CONSTRUCTION MEETING (ON SITE IF MORE THAN 10 ACRES DISTURBED AND NON-LINEAR).
NOTITY RICHLAND COUNTY PUBLIC WORKS 48 HOURS PRIOR TO BEGINNING LAND-DISTURBING ACTIVITIES.
INSTALLATION OF CONSTRUCTION ENTRANCES.
CLEARING AND GRUBBING ONLY AS NECESSARY FOR INSTALLATION OF PERIMETER CONTROLS.
INSTALLATION OF PERIMETER CONTROLS (E.G. SILT FENCE).
CLEARING AND GRUBBING ONLY IN AREAS OF BASINS/TRAPS/PONDS.
INSTALLED AS SHOWN ON THE DETAILS BEFORE PROCEEDING TO NEXT STEP; AREAS DRAINING TO THESES STRUCTURES MUST BE COMPLETELY
INSTALLED AS SHOWN ON THE DETAILS BEFORE PROCEEDING TO NEXT STEP; AREAS DRAINING TO THESE STRUCTURES CANNOT BE DISTURBED UNTIL
THE STRUCTURES AND DIVERSIONS TO THE STRUCTURES ARE COMPLETELY INSTALLED).
CLEARING AND GRUBBING OF SITE OR DEMOLITION (SEDIMENT AND EROSION CONTROL MEASURES FOR THESE AREAS MUST ALREADY BE INSTALLED).
ROUGH GRADING.
FINE GRADING, PAVING, ETC.
PERMANENT/FINAL STABILIZATION.
CLEAN-OUT OF DETENTION BASINS THAT WERE USED AS SEDIMENT CONTROL STRUCTURES AND RE-GRADING OF DETENTIONS; IF NECESSARY, MODIFICATION
OF SEDIMENT BASIN RISER TO CONVERT TO DETENTION BASIN OUTLET STRUCTURE.
REMOVAL OF TEMPORARY SEDIMENT AND EROSION CONTROL MEASURES AFTER ENTIRE AREA DRAINING TO THE STRUCTURE IS FINALLY STABILIZED (THE
DEPARTMENT RECOMMENDS THAT THE PROJECT OWNER/OPERATOR HAVE THE SWPPP PREPARER OR REGISTRATION EQUIVALENT APPROVE THE REMOVAL
OF TEMPORARY STRUCTURES MAINTENANCE OF ALL SEDIMENT AND EROSION CONTROL MEASURES MUST CONTINUE UNTIL THE SITE IS PERMANENTLY
STABILIZED AND THE CONTROLS ARE REMOVED.
PERFORM AS-BUILT SURVEYS OF ALL DETENTION STRUCTURES AND SUBMIT TO DHEC OR MS4 FOR ACCEPTANCE.
SUBMIT NOTICE OF TERMINATION (NOT) TO DHEC AS APPROPRIATE.

CONSULTING COMPANY, LLC.





4				
3				
2				
1				
REV. NO.	BY	DATE	DESCRIPTION OF REVISION	
DESIGNED	BY:	DATE		
DRAWN B	Y:	DATE _		
CHECKED	BY:	DATE		SHEE

RICHLAND COUNTY CONSERVATION COMMISSION

> GENERAL NOTES BRIDGE REPLACEMENT OVER MILL CREEK

SCALE: NTS

93 of 226

Beginning chain ROAD_1 description Point CL10 N 727,508.7434 E 2,034,460.5248 Sta 104+00.00 Course from CL10 to PC ROAD1_1 N 81° 26' 39.16" E Dist 34.3953 Curve Data Curve ROAD1 1 P.I. Station 104+43.40 N 727,515.1996 E 2,034,503.4384 Delta = 10° 17' 12.94" (LT) Degree = 57° 17' 44.81" Tangent = 9.0012 Length = Radius = 100.0000 External = 0.4043 Long Chord = 17.9300 Mid. Ord. = 0.4027 104+34.40 N 727,513.8605 E 2,034,494.5374 P.C. Station P.T. Station 104+52.35 N 727,518.1067 E 2,034,511.9573 C.C. N 727,612.7476 E 2,034,479.6601 Back = N 81° 26' 39.16" E Ahead = N 71° 09' 26.23" E Chord Bear = N 76° 18' 02.70" E Course from PT ROAD1_1 to PC ROAD1_2 N 71° 09' 26.23" E Dist 36.4812 Curve Data Curve ROAD1_2 P.I. Station 104+94.43 N 727,531.6966 E 2,034,551.7799 Delta = 9° 05' 14.26" (RT) Degree = 81° 21' 31.31" Tangent = Length = 11.1694 Radius = 70.4237 External = 0.2220 Long Chord = 11.1577 Mid. Ord. = 0.2213 104+88.83 N 727,529.8891 E 2,034,546.4834 P.C. Station P.T. Station 105+00.00 N 727,532.6449 E 2,034,557.2955 C.C. N 727,463.2395 E 2,034,569.2282 Back = N 71° 09' 26.23" E Ahead = N 80° 14' 40.49" E Chord Bear = N 75° 42' 03.36" E Course from PT ROAD1_2 to PC ROAD1_3 N 80° 14' 40.49" E Dist 100.0000 Curve ROAD1_3 P.I. Station 106+11.41 N 727,551.5232 E 2,034,667.0984 Delta = 9° 50' 05.35" (RT) Degree = 43° 11' 17.79" Tangent = 11.4140 Length = 22,7720 Radius = 132.6651 External = 0.4901 Long Chord = 22.7440 Mid. Ord. = 0.4883 P.C. Station 106+00.00 N 727,549.5892 E 2,034,655.8495 P.T. Station 106+22.77 N 727,551.5074 E 2,034,678.5124 C.C. N 727,418.8424 E 2,034,678.3286 Back = N 80° 14' 40.49" E Ahead = S 89° 55' 14.16" E Chord Bear = N 85° 09' 43.16" E Course from PT ROAD1_3 to CL11 S 89° 55' 14.16" E Dist 28.0403 Point CL11 N 727,551.4685 E 2,034,706.5527 Sta 106+50.81 Ending chain ROAD_1 description

Beginning chain ROAD_2 description _____ Point CL20 N 727,500.1328 E 2,034,691.3183 Sta 10+00.00 Course from CL20 to PC ROAD2 N 7° 07' 14.16" E Dist 30.0000 Curve Data Curve ROAD2 P.I. Station 10+45.17 N 727,544.9545 E 2,034,696.9176 Delta = 17° 15' 07.81" (RT) Degree = 57° 17' 44.81" Tangent = 15.1701 30.1107 Length = 100.0000 Radius = External = 1.1441 29.9971 Long Chord = Mid. Ord. = 1.1312 P.C. Station 10+30.00 N 727,529.9014 E 2,034,695.0371 P.T. Station 10+60.11 N 727,558.7727 E 2,034,703.1778 C.C. N 727,517.5056 E 2,034,794.2658 Back = N 7° 07' 14.16" E Ahead = N 24° 22' 21.97" E Chord Bear = N $15^{\circ} 44' 48.07'' E$ Course from PT ROAD2 to CL21 N 24° 22' 21.97" E Dist 59.8893 Point CL21 N 727,613.3247 E 2,034,727.8925 Sta 11+20.00 ______ Ending chain ROAD_2 description 104+00

CURVE ROAD1_3 PI = 106+11.41 $\Delta = 9^{5}0' 05'' (RT)$ $D = 43^{11} 18''$ T = 11.41' L = 22.77'E = 0.49'105 + 00R = 132.67'106+00PI ROAD_I ROAD_2 CURVE ROADI_ N 81 26 39 E 34.40 ft. CURVE ROADIJ CURVE ROAD2 PI = 10+45.17 $\Delta = 17^{\circ} 15^{\circ} 08'' (RT)$ $D = 57^{\circ} 17^{\prime} 45'''$ $T = 15.17^{\prime}$ $L = 30.11^{\prime}$ 106+00.00





CURVE ROAD1 1 $PI = 104+43.40^{-}$ $\Delta = 10^{\circ} 17' 13'' (LT)$ $D = 57^{\circ} 17' 45''$ T = 9.00' L = 17.95'

E = 0.40'

R = 100.00'



 $\frac{1}{104 + 88.83}$

CURVE ROAD1_2

 $\Delta = 9^{\circ} 05' 14'' (RT)$

 $PI = 104 + 94.43^{-}$

 $D = 81^{\circ} 21' 31'$ $T = 5.60^{7}$ L = 11.17'

					4
L					3
					2
					1
]	DESCRIPTION OF REVISION	DATE	DATE	BY	REV. NO.
		DATE	DATE		ESIGNED E
		DATE	DATE		RAWN BY:
SI		DATE	DATE		CHECKED B

RICHLAND COUNTY CONSERVATION COMMISSION

SC

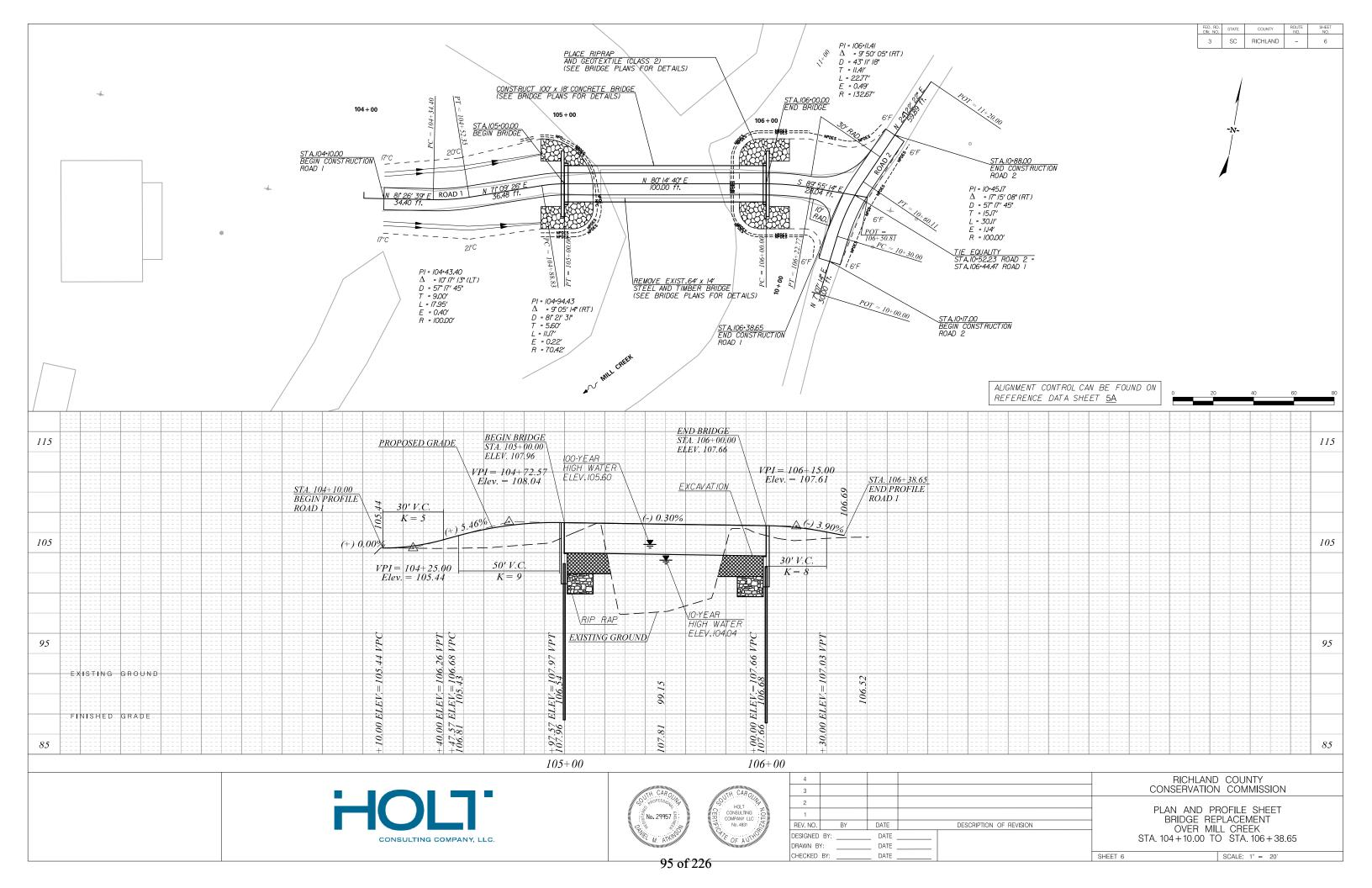
RICHLAND

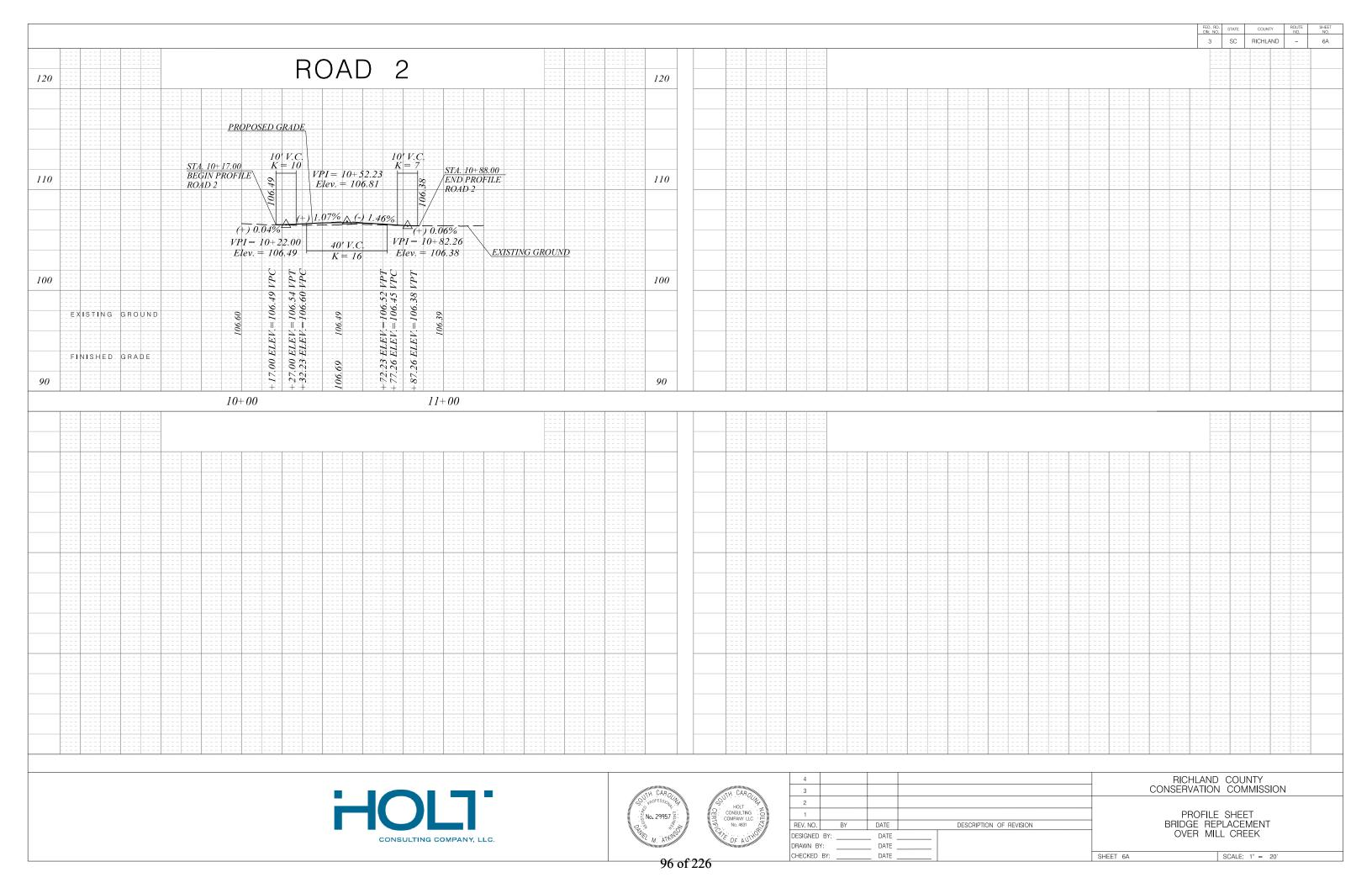
REFERENCE DATA SHEET BRIDGE REPLACEMENT OVER MILL CREEK

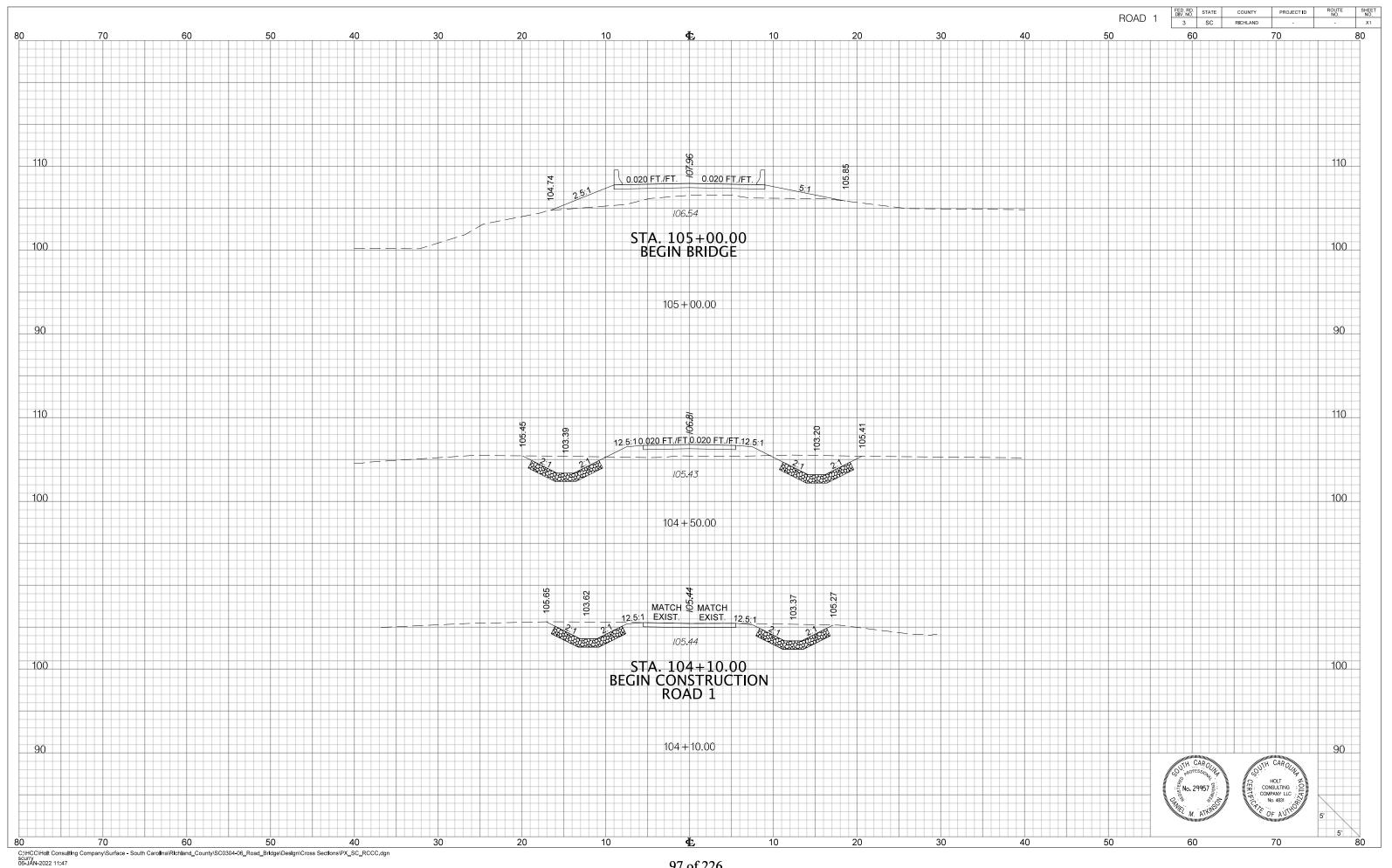
94 of 226

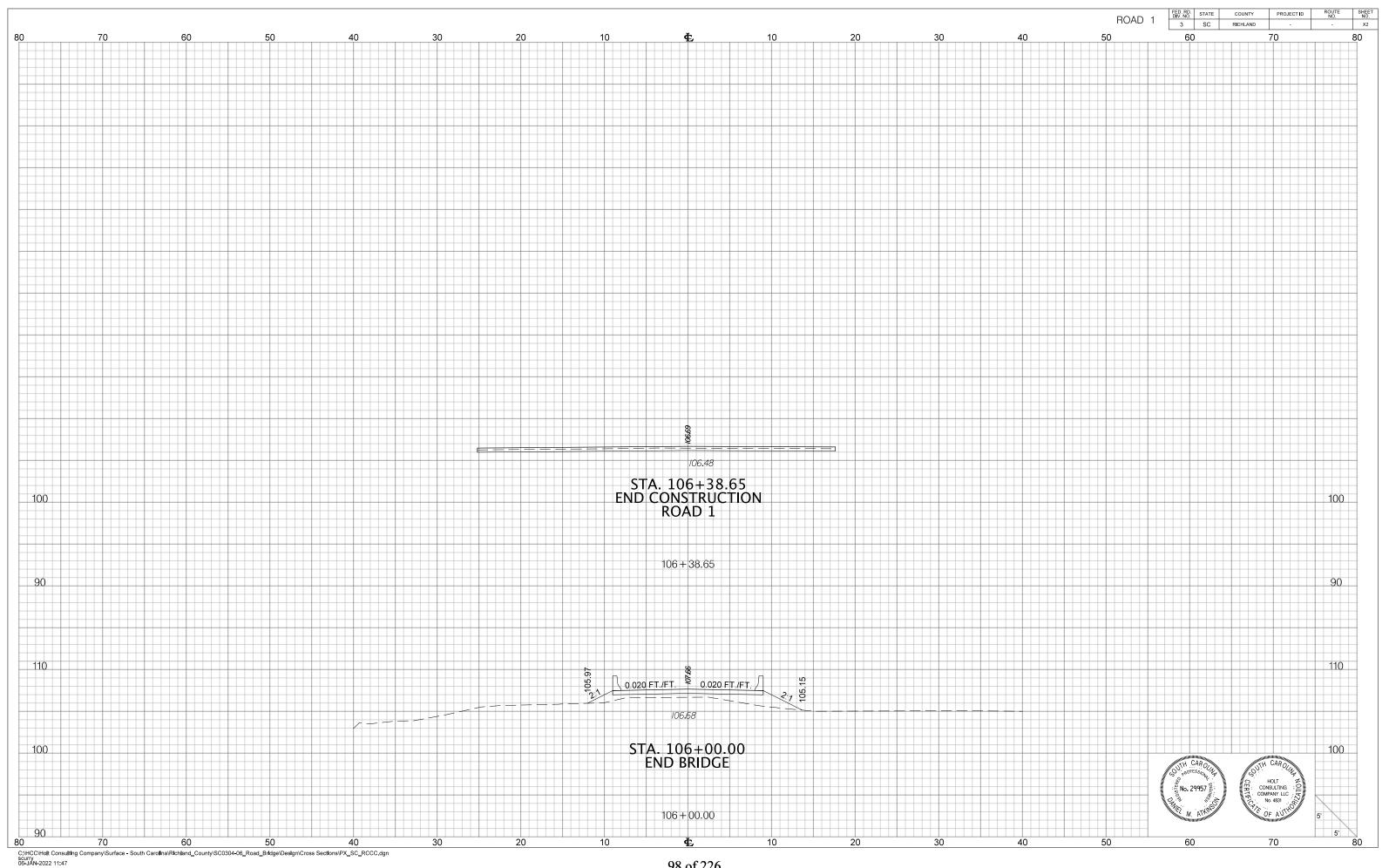
SHEET 5A SCALE: 1" = 20'

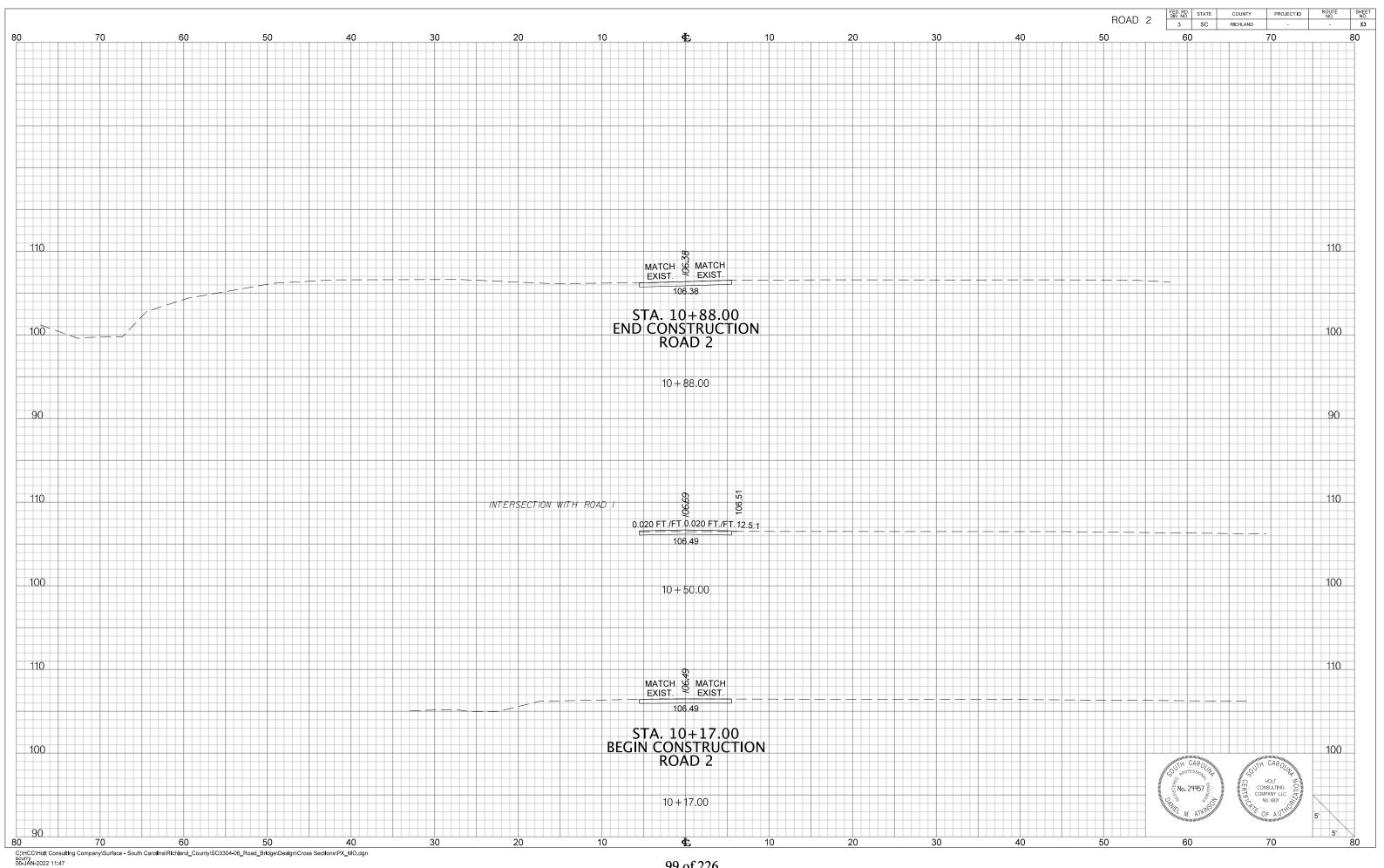
R = 100.00'











BIOLOGICAL EVALUATION RICHLAND COUNTY CONSERVATION COMMISION BRIDGE REPLACEMENT RICHLAND COUNTY, SC



Prepared For:



Prepared By:



Prepared on behalf of:



February 2022

Table of Contents

SECTION 1.0 INTRODUCTION	5
1.1 Project Description	5
SECTION 2.0 AGENCY CONSULTATION HISTORY	6
SECTION 3.0 FEDERALLY LISTED SPECIES AND CRITICAL HABITAT	7
3.1 Birds	8
American wood stork (<i>Mycteria americana</i>) – Threatened	8
Bald eagle (Haliaeetus leucocephalus) – BGEPA	8
Red-cockaded woodpecker (Picoides borealis) – Threatened	9
3.2 Fish	9
Shortnose sturgeon (Acipenser brevirostrum) – Endangered	9
3.3 Insects	10
Monarch butterfly (Danaus plexippus) – Candidate	10
3.4 Plants	10
Canby's dropwort (Oxypolis canbyi) – Endangered	10
Rough-leaved loosestrife (Lysimachia asperulaefolia) - Endangered	11
Smooth coneflower (<i>Echinacea laevigata</i>) – Endangered	11
SECTION 4.0 ENVIRONMENTAL BASELINE	12
4.1 Upland Habitats	12
Forested Uplands	12
4.2 Wetland and Open Water Habitats	13
Riverine Systems	13
Palustrine Forested Wetlands	13
4.2 WATER QUALITY	13
SECTION 5.0 ALTERNATIVES ANALYSIS	14
SECTION 6.0 PROPOSED ACTION	15
6.1 Construction Activities and Potential Impacts or Effects	15
6.1.1 Site Preparation	15
Potential Habitat Impacts	15
6.1.2 Borrow Pits and Disposal Areas	15
Potential Habitat Impacts	15
6.1.3 Bridge Removal	16

Potential Habitat Impacts	. 16
6.1.4 Bridge Construction	. 16
Potential Habitat Impacts	. 16
SECTION 7.0 EFFECTS ANALYSIS	. 17
7.1 Birds	. 17
7.1.1 American wood stork (<i>Mycteria americana</i>) – Threatened	. 17
Effect Determination	. 17
7.1.2 Bald eagle (Haliaeetus leucocephalus) – BGEPA	. 17
Effect Determination	. 17
7.1.3 Red-cockaded woodpecker (<i>Picoides borealis</i>) – Threatened	. 17
Effect Determination	. 18
7.2 Fish	. 18
7.2.1 Shortnose sturgeon (Acipenser brevirostrum) – Endangered	. 18
Effect Determination	. 18
7.3 Insects	. 18
7.3.1 Monarch butterfly (<i>Danaus plexippus</i>) – Candidate	. 18
Effect Determination	. 18
7.4 Plants	. 18
7.4.1 Canby's dropwort (Oxypolis canbyi) - Endangered	. 18
Effect Determination	. 18
7.4.2 Rough-leaved loosestrife (Lysimachia asperulaefolia) – Endangered	. 18
Effect Determination	. 19
7.4.3 Smooth coneflower (<i>Echinacea laevigata</i>) – Endangered	. 19
Effect Determination	. 19
SECTION 8.0 CONSERVATION MEASURES	. 20
8.1 Erosion, Sediment, and Turbidity Control	. 20
8.2 Permitting Requirements	. 20
8.3 Recommended Environmental Commitments	. 20
SECTION 9.0 CONCLUSIONS	. 21
SECTION 10.0 REFERENCES CITED	. 22
APPENDIX A	. 25
APPENDIX B	. 26
ADDENDIY C	27

APPENDIX D	28
APPENDIX E	29

SECTION 1.0 INTRODUCTION

The Richland County Conservation Commission proposes to replace a deficient bridge over an un-named tributary (UT) to Dead River that is a tributary to the Congaree River (Figure 1, Appendix A). The proposed project will be funded by Richland County. The purpose of this Biological Evaluation (BE) is to identify the presence, or potential presence, and document potential project related effects to federally protected species known to occur in Richland County, within or adjacent to the project study area (PSA) and the construction footprint associated with the proposed project.

The existing bridge is located entirely on property owned by Richland County and provides access to the Mill Creek Mitigation Bank. The PSA that is being evaluated is rectangular in shape and encompasses approximately 1.6 acres (Figure 2, Appendix A). The PSA is 450 feet long and 160 feet wide.

1.1 Project Description

The proposed project will remove the existing bridge that consists of wooden piles driven into the UT substrate with four timber bents, steel girders, and a wooden deck (refer to site photographs in Appendix B). The approach road is unpaved.

The replacement bridge will consist of a concrete flat-slab bridge that spans the stream, and minor approach road improvements will be made.

SECTION 2.0 AGENCY CONSULTATION HISTORY

The purpose of this document is to satisfy the consultation requirements under the NEPA and Section 7 of the Endangered Species Act (ESA). No direct coordination or consultation with either the US Fish and Wildlife Service (USFWS) or the National Marine Fisheries Service (NMFS) has taken place to date.

SECTION 3.0 FEDERALLY LISTED SPECIES AND CRITICAL HABITAT

A list of protected species known to occur in Richland County was obtained from the Charleston Field Office of the USFWS website (USFWS 2022a). The list was last updated by the USFWS on August 31, 2021 (Appendix C). A literature review was completed for each of the listed species to determine their description and habitat requirements. The South Carolina Department of Natural Resources (SCDNR) and USFWS species descriptions and articles were referenced. SCDNR's SC Natural Heritage Species Reviewer (SCDNR 2022), and the Mill Creek Mitigation Bank banking instrument document were utilized to determine known occurrences of the listed species near the PSA.

Federally protected species known to occur in Richland County are presented in Table 3.1.

Table 3.1 Richland County Federally Protected Species				
Common Name	Federal Protection Status	Scientific Name		
Amphibians				
Chamberlain's dwarf salamander	At-Risk-Species	Eurycea chamberlaini		
Bird Species				
American wood stork	Threatened	Mycteria americana		
Bald eagle	BGEPA	Haliaeetus leucocephalus		
Red-cockaded woodpecker	Threatened	Picoides borealis		
Crustaceans				
Broad River spiny crayfish	At-Risk-Species	Cambarus spictus		
Fish Species				
Robust redhorse	At-Risk-Species	Moxostoma robustum		
Shortnose sturgeon	Endangered	Acipenser brevirostrum		
Insect Species				
Monarch butterfly	Candidate	Danaus plexippus		
Mammal Species				
Little brown bat	At-Risk-Species	Myotis lucifugus		
Tri-colored bat	At-Risk-Species	Perimyotis subflavus		
Plant Species				
Bog spicebush	At-Risk-Species	Lindera subcoriacea		
Canby's dropwort	Endangered	Oxypolis canbyi		
Carolina-birds-in-a-nest	At-Risk-Species	Macbridea caroliniana		
Ciliate-leaf tickseed	At-Risk-Species	Coreopsis integrifolia		
Georgia aster	At-Risk-Species	Symphyotricum georgianum		
Purple balduina	At-Risk-Species	Balduina atropurpurea		
Rough-leaved loosestrife	Endangered	Lysimachia asperulaefolia		
Smooth coneflower	Endangered	Echinacea laevigata		

3.1 Birds

American wood stork (Mycteria americana) – Threatened

American wood storks are large wading birds standing about 45 inches tall with white plumage except on the black trailing edges of the wings. The head and neck are unfeathered and dark gray. They have a large dark bill that is heavy at the base and decurved and pointed at the tip. They soar on thermals with neck outstretched and a wingspan of 60-65 inches. Wood storks feed by moving the bill through shallow (6-10 inches deep) water slightly open until it touches a small fish when they snap the bill shut. They feed in both freshwater and estuarine waters including marshes, tidal creeks, and swamps especially



Photo by Gordon Murphy (Charleston County, SC)

during periods of falling water levels when the pools are more concentrated. They build nests in colonies in swamps primarily using medium to tall trees. They can be found nesting and feeding in South Carolina from mid-February until September (USFWS 2013).

Wood stork populations declined due to the loss of wetland habitat and a change in water regimes due to water level controls. This loss of habitat reduced the amount of cypress (*Taxodium distichum* and *T. ascendens*) trees that wood storks utilize for nesting, which is critical for the growth of the population. The loss of habitat also reduced their foraging areas and food supplies. Wood storks forage in shallow water with little vegetation where the fish can be congregated into dense schools. According to the USFWS Wood Stork Recovery Plan, it is recommended that human activity should not occur within 300 feet of foraging habitat to the maximum extent possible (USFWS 1997).

Bald eagle (Haliaeetus leucocephalus) – BGEPA

Bald eagles are large raptors (six-foot wingspan) which are mottled brown and white until they reach maturity at 4-5 years old when they develop a brown body with a white head and tail. They primarily feed on fish, but also feed on waterfowl, and carrion. When prime food options are absent, they will also eat small terrestrial animals. They hunt by sight and are often seen soaring or perched high in a tree near water. Fresh, brackish and marine habitats provide suitable foraging sites and include open water, marsh and riverine types. Prime habitats are characterized by having shallow, slow moving water with abundant fish and waterfowl (SCDNR 2015b). It nests in canopies of large trees usually within half of a mile from coastlines, rivers,



Photo by Steven Mlodinow (Macaulay Library)

and lakes. Nests are usually around four to six feet across and three feet deep. Nests are constructed out of large limbs and lined with soft plant fibers. They typically return to the same areas each year and reuse the same nest. They can be found nesting and rearing young in South Carolina from October until May (USFWS 2020a). Eagle nest locations are required to have a buffer zone ranging from 330-660 feet around nests, depending on site-specific conditions (USFWS 2007).

Bald eagle populations declined due to a series of human-caused events such as habitat degradation and loss, shooting, and the use of chemical compounds as pesticides (USFWS 1989). Bald eagles were listed on the ESA in 1973 and were delisted in 2007 due to their strong recovery (USFWS 2007). Bald eagles remain under federal protection by the Bald and Golden Eagle Protection Act which protects eagles from "take." Take is defined as "pursue, shoot, shoot at, poison, wound, kill, capture, trap, collect, destroy, molest or disturb" (USFWS 2020b).

Red-cockaded woodpecker (Picoides borealis) – Threatened

Red-cockaded woodpeckers (RCW) are small (seven inches long) colonially nesting woodpeckers. They are black with white horizontal stripes on the body, a large white cheek patch on the face, and a black cap and nape. The males have a small patch of red feathers (the cockade) which can be found in the upper corner of the cheek patch but are only exposed when agitated. They only nest in cavities of living, mature (at least 70-year-old) pine trees. They prefer long-leaf pines (*Pinus palustris*) that have been maintained by a frequent (less than five year) fire regimen. They nest colonially in clusters of 1-20 nests over 3-60 acres. Maintained, in-use cavity trees are obvious due to sap drips around the cavity hole that turn white when hardened. They forage for insects in the bark of pine trees which at least 30 years



Photo by Gordon Murphy (Berkeley County, SC)

old and over 10 inches in diameter at breast height (USFWS 2020c). Threats to red-cockaded woodpeckers are predominantly the suppression of fire which has resulted in the loss of adequate habitat (USFWS 2003).

3.2 Fish

Shortnose sturgeon (Acipenser brevirostrum) – Endangered

Shortnose sturgeon are four feet long at maturity with rows of bony plates called scutes along the length of their body and have a dark back with a pale belly. They have short, wide, rounded snouts with four whisker-like barbels for detecting prey. Their tail fin is longer at the top than at the bottom. They are benthic feeders using their large mouths to feed on insects, crustaceans, mollusks, and benthic fish by crushing them with their mouth plates. Shortnose sturgeon spawn in



Illustration by NOAA

freshwater and forage in mesohaline habitat (salinities of 5-18 ppt). They do venture into the ocean to undergo coastal migrations but are typically estuarine. Males mature at two to three years and may spawn annually, while females mature by six years and spawn every three to five years. Spawning occurs in late winter, typically before Atlantic sturgeon, in water temperatures from 46.4-59 degrees Fahrenheit and water velocities 9.4-51.2 inches/second in gravel substrate. They require similar foraging habitat and resources to the Atlantic sturgeon but can be found farther upriver (NOAA 2022).

3.3 Insects

Monarch butterfly (Danaus plexippus) – Candidate

Monarchs are large butterflies with orange wings that are bordered by a black band (USFWS 2020b). The black band contains many white spots; however, the spots do not occur on the black veins of the wing. Their wingspan ranges from 3.5 to 4.0 inches (Daniels 2003). The typical habitat consists of open areas with sun exposure where they feed on nectar of flowering plants and lay eggs on their host plant (Daniels 2003). The Monarch host plant consists of members of the milkweed family (*Asclepias* ssp., USFWS 2022b). Small white eggs are deposited on the underside of milkweed leaves and the growing



Photo by Kenneth Dwain Harrelson. CC BY-SA 3.0, https://commons.wikimedia.org

caterpillars forage on the leaves. The caterpillars ingest and retain a toxic substance contained in the milkweed leaves which deters predators when they reach adulthood (USFWS 2020b). Some areas of the United States have resident populations while many Monarchs migrate as much as 1,864 miles to their overwintering locations (USFWS 2020b).

3.4 Plants

Canby's dropwort (Oxypolis canbyi) – Endangered

Canby's dropwort is a thin perennial herb that grows to be 2.6-3.9 feet tall. It has a round stem with stiff, slender, hollow leaves. The inflorescence is made of compound umbels of small, five-parted, white flowers. They bloom from mid-July to September. The seed is a small (0.16-0.24 inch) compressed elliptical schizocarp. They seed as early as October. Canby's dropwort suitable soil is sandy loam or acidic peat mucks underlain with clay. They grow in "natural ponds dominated by pond cypress, grass-sedge dominated Carolina bays, wet pine savannas, shallow pineland ponds and cypress-pine swamps or sloughs." They grow best with little or no canopy cover (USFWS 2011a). The largest threat to Canby's dropwort is loss or degradation of wetland habitats (USFWS 2011a). This may have



Photo by Gordon Murphy (Florence County, SC)

been worsened by herbicides, insect predation, and ineffective seed dispersal (USFWS 2011a).

Rough-leaved loosestrife (Lysimachia asperulaefolia) - Endangered

Rough-leaf loosestrife is a perennial herb, 11.8-23.6 inches tall, with whorled, triangular, smooth leaves arranged in threes or fours. They flower from mid-May through July with yellow petals and yellow-orange anthers and are about 0.6 inches across. They seed from July to October with capsules. Only a few plants bloom each year, so look for pinkish stems instead of flowers. They typically grow between pocosins and pine forests on moist to seasonally saturated sands and on shallow organic soils overlaying sand. They prefer to grow fire-maintained grass-shrub ecotone. There are some populations that grow in maintained roadsides and power line rights-of-way (USFWS 2011b).



Photo by Dale Suiter. (USFWS)

Smooth coneflower (*Echinacea laevigata*) – Endangered

Smooth coneflower is a perennial wildflower that can grow up to five feet tall with smooth stems and few leaves. The basal leaves can be eight inches long and three inches wide. They are elliptical, rough to the touch, and have long petioles. The stem leaves are smaller and have shorter petioles. (Beacham 2001). Smooth coneflower has purple rays and blooms from late May through October. It is found in the Piedmont and mountain physiographic provinces in open woods, on roadsides, and in utility easements (USFWS 2011c).



Photo by Gordon Murphy. Oconee County, SC.

SECTION 4.0 ENVIRONMENTAL BASELINE

The project is situated in the Southeastern Floodplains and Terraces Level IV ecoregion as defined by the US Environmental Protection Agency (EPA). "Southeastern Floodplains and Low Terraces comprise a riverine ecoregion that provides important wildlife corridors and habitat. Composed of alluvium and terrace deposits of sand, clay, and gravel, the region includes large sluggish rivers and backwaters with ponds, swamps, and oxbow lakes. It includes oak-dominated bottomland hardwood forests, and some river swamp forests of bald cypress and water tupelo.the floodprone region includes brownwater floodplains and blackwater floodplains. The brownwater floodplains originate in or cross the Piedmont and the sediments contain more weatherable and mixed minerals than the blackwater floodplains that have their watersheds entirely within the coastal plain. The low terraces are mostly forested, although some cropland or pasture occurs in some areas that are better drained" (Griffith et al. 2002). The project is located within the Congaree River Basin (hydrologic unit 03050110) (SCDHEC 2022a).

The overall terrain is relatively flat within the PSA with elevations ranging from approximately 100 feet above mean sea level (MSL) along the UT to 107 feet above MSL on the floodplain (US Geological Survey, Saylors Lake, SC 7.5 Minute Quadrangle. Figure 3, Appendix A, presents the LIDAR site elevations.

Biotic communities were initially identified within the PSA using remote sensing data, reviewing recent aerial imagery and digital elevation models for Richland County (SCDNR 2015a), and USFWS National Wetland Inventory mapping (USFWS 2022c). The communities were then confirmed during the field studies during the field delineation of WOTUS, conducted on February 8, 2021. Three basic habitat types were identified (see site photographs in Appendix B). Additional habitat assessments were conducted on August 23, 2021. WOTUS in the PSA were identified using the methods outlined by the 1987 Corps of Engineers Wetland Delineation Manual and the 2010 Atlantic and Gulf Coastal Plain Region (Version 2.0) supplement (USACE 2010). Jurisdictional WOTUS boundaries were mapped using a Global Positioning System (GPS) unit. The uplands within the PSA include hardwood forest typical of floodplain habitat. WOTUS habitat types were classified using the Cowardin naming convention (USFWS 1979). Non-wetland habitat types are described based on the dominant vegetation observed during the field studies.

4.1 Upland Habitats

Forested Uplands

Forested uplands in the PSA consist of those on the floodplain of the Congaree River and UTs to the river. Trees observed in floodplain uplands include swamp chestnut oak (*Quercus michauxii*), boxelder (*Acer negundo*), and sweetgum (*Liquidambar stryraciflua*). The shrub layer is dominated by common pawpaw (*Asimina triloba*) and Chinese privet (*Ligustrum sinense*). Woody vines observed include poison ivy (*Toxicodendron radicans*), Virginia creeper (*Parthenocissus quinquefolia*), cross vine (*Bignonia capreolata*), and muscadine (*Vitus rotundifolia*). The herbaceous layer was sparse and included partridge berry (*Mitchella repens*), giant cane (*Arundinaria gigantea*), and blackberry (*Rubus* sp.).

4.2 Wetland and Open Water Habitats

Riverine Systems

Two streams were identified within the PSA. These are the UT to Dead River that the bridge crosses and a smaller UT that converges with the main channel at the northeast corner of the bridge (Figure 4, Appendix A). These are classified as a lower perennial stream (USFWS 1979).

Palustrine Forested Wetlands

Palustrine forested wetlands are seasonally flooded freshwater forests (USFWS 1979). One wetland, approximately 0.04 acres, was identified within the PSA. Tree and shrub species observed in this habitat include swamp chestnut oak, sweetgum, and Chinese privet. Herbaceous species include river oats (*Chasmanthium latifolium*), sallow sedge (*Carex lurida*), false nettle (*Boehmeria cylindrica*), and Carolina sedge (*Carex caroliniana*).

4.2 WATER QUALITY

The South Carolina Department of Health and Environmental Control (SCDHEC) develops a priority list of waterbodies that do not currently meet state water quality standards pursuant to Section 303(d) of the Clean Water Act (CWA) and 40 CFR § 130.7. It is commonly referred to as the 303(d) List of Impaired Waters.

SCDHEC monitors the water quality of South Carolina with ambient water quality monitoring stations. These stations are used for "assessment of current conditions, assessment of long-term trends, determination of priority waterbodies, determination of waterbody designated use attainment or nonsupport, and identification of continuing or emerging problem areas" (SCDHEC 2020). A review of the SCDHEC online SC Watershed Atlas indicated there are two monitoring stations located in the Congaree River, and it is not listed on the 2018 303(d) list (SCDHEC 2022a). The SC Watershed Atlas indicates that the proposed project is in a Municipal Separate Storm Sewer System (MS4) watershed.

SECTION 5.0 ALTERNATIVES ANALYSIS

Because the proposed bridge replacement project is not on a public roadway and can be closed during construction, the only alternative analyzed is removing the existing bridge and constructing the new bridge in the same location.

SECTION 6.0 PROPOSED ACTION

6.1 Construction Activities and Potential Impacts or Effects

6.1.1 Site Preparation

The contractor will obtain a National Pollutant Discharge Elimination System (NPDES) permit from the SCDHEC before construction can commence. The contractor will be required to properly install the required erosion, turbidity, and sediment control devices prior to all other construction activities. The contractor will be required to install these measures around the perimeter of the active construction site, including any off-site staging areas. After the installation of erosion, turbidity, and sediment control measures, the contractor will begin the staging area preparation and general site preparation.

To prepare the general project area for construction and establish staging areas, the contractor may need to clear vegetation and remove stumps, roots, or debris. Clearing may occur in uplands or palustrine forested wetlands in the project area. The contractor may also grade portions of the project area to establish a suitable work environment. Staging areas will be selected by the contractor to establish a construction site office and will also include materials, equipment, and fuel storage. Staging areas are expected to be in uplands to the extent practicable.

Potential Habitat Impacts

The contractor will use Best Management Practices (BMPs) for soil and erosion control during construction. Impacts associated with construction site preparation will be temporary in nature. Construction site preparation and maintenance will continue during the different phases of construction and may result in permanent impacts to suitable habitat for protected species. Construction site preparation is not expected to result in the mortality of any protected species.

Clearing, grading, or placement of fill in jurisdictional WOTUS will require authorization from the USACE and SCDHEC. The limits of any clearing, grading, or fill in wetlands will be delineated and shown on approved permitted plans by the USACE and SCDHEC. Richland County and the contractor will comply with all applicable permits and permit conditions for the placement of fill in wetlands.

6.1.2 Borrow Pits and Disposal Areas

Waste and borrow areas landfills will likely be required to dispose of and obtain materials for earthwork and are also subject to clearing and grubbing excavated soil and bridge debris. According to SCDHEC's online SC Active Mines Viewer, there are two permitted borrow sites within a ten-mile radius of the proposed construction site (SCDHEC 2022b). Additionally, SCDHEC's March 2021 list of Solid Waste Facilities indicates that there are five active Construction and Demolition Debris Recyclers located in Richland and Lexington Counties (SCDHEC 2021).

Potential Habitat Impacts

No habitat impacts are anticipated if the contractor uses permitted borrow sites or landfills. If the contractor decides not to utilize the permitted borrow sites or landfills, the contractor will be responsible for addressing the potential effects to federally listed threatened and endangered species for any new borrow or disposal sites.

6.1.3 Bridge Removal

The wooden deck of the existing bridge will be dismantled, and the steel girders cut and lifted away using a crane. The timber piles will likely be cut off two feet below the mudline if they cannot be pulled out.

Potential Habitat Impacts

Removal of the existing bridge is not expected to result habitat loss but is expected to improve the aquatic habitat with the permanent removal of the timber piles. Increased levels of turbidity may be temporarily present during the removal of existing piers.

6.1.4 Bridge Construction

The proposed new bridge will completely span the creek; therefore, no in water work will be necessary. A floodplain bench will be excavated above the ordinary high-water mark to facilitate water flow during flood events (see the conceptual plan and profile in Appendix D). Riprap will be keyed in along the base of the end bents to protect the bridge from scour damage. The riprap will not be placed in the stream itself.

Potential Habitat Impacts

As described above, the construction of the bridge only has impacts to the currently disturbed uplands, and no piles will be installed in the creek.

SECTION 7.0 EFFECTS ANALYSIS

The USFWS (1998) defines "take" as: to harass, harm, pursue, hunt, shoot, wound, kill, trap capture, or collect or attempt to engage in any such conduct. [ESA §3(19)] Harm is further defined by USFWS to include significant habitat modification or degradation that results in death or injury to listed species by significantly impairing behavioral patterns such as breeding, feeding, or sheltering. Harass is defined by USFWS as actions that create the likelihood of injury to listed species to such an extent as to significantly disrupt normal behaviour patterns which include, but are not limited to, breeding, feeding, or sheltering. [50 CFR §17.3]

The initial evaluation for the presence of listed species in the PSA was based on the presence or absence of species-specific suitable habitat. Online databases such as SCDNR's SC Natural Heritage Species Reviewer (SCDNR 2021b), and SCDNR's 2021 bald eagle nest Google Earth data layer were utilized to determine previous observations of the listed species in close proximity to the PSA.

7.1 Birds

7.1.1 American wood stork (*Mycteria americana*) – Threatened

The wetlands and stream habitats identified within the PSA are not suitable nesting or foraging habitat, and no American wood storks were observed during the field surveys. According to the SC Natural Heritage Reviewer there are no known occurrences near the PSA. According to the Mill Creek Mitigation Bank document, wood storks were observed on the bank site during the mitigation site assessment and eBird Mapper Tool (Cornell Lab of Ornithology 2021) indicates multiple sightings approximately two miles northeast of the PSA near Old Bluff Road.

Effect Determination

The proposed project is anticipated to have **no effect** to the American wood stork.

7.1.2 Bald eagle (Haliaeetus leucocephalus) – BGEPA

The Congaree River, located approximately 1.5 miles from the PSA, provides suitable foraging habitat for Bald eagles; however, no nests or eagles were observed within or adjacent to the PSA during the field surveys. According to SCDNR's Natural Heritage Reviewer, there is a nest located approximately 4.7 miles southeast of the PSA at Congaree National Park.

Effect Determination

Effect conclusions for the bald eagle are not required under the ESA. However, the project is not anticipated to result in the mortality of any bald eagles or limit the ability of the species to adequately breed, feed, or shelter.

7.1.3 Red-cockaded woodpecker (Picoides borealis) – Threatened

Neither loblolly pines (*Pinus taeda*) or long-leaf pines (*Pinus palustris*) are present within the PSA; therefore, no suitable foraging or nesting habitat for RCWs was identified within or adjacent to the PSA. According to SCDNR's online SC Natural Heritage Species Reviewer, there are no known occurrences of RCWs within a three-mile radius of the PSA (SCDNR 2022).

Effect Determination

The proposed project will have **no effect** on the red-cockaded woodpecker.

7.2 Fish

7.2.1 Shortnose sturgeon (Acipenser brevirostrum) – Endangered

The proposed bridge replacement project is located approximately two river miles from the confluence of Dead River and the Congaree River. Approximately 23 river miles upstream of the confluence is the Congaree River reach where Shortnose sturgeon are known to spawn. According to SCDNR's online SC Natural Heritage Species Reviewer, there is one known occurrence within a three-mile radius of the PSA in a UT to the Congaree River, within Congaree National Park. However, according to the species inventory list at the park obtained on the park's website, the only Shortnose sturgeon sighting listed is marked as "unconfirmed" (NPS 2021). The SC Natural Heritage Species Reviewer does not indicate any other occurrences of Shortnose sturgeon in tributaries of the Congaree River on the floodplain; therefore, it is not likely that they are present in the PSA.

Effect Determination

It is anticipated that the project will have **no effect** on the Shortnose sturgeon.

7.3 Insects

7.3.1 Monarch butterfly (*Danaus plexippus*) – Candidate

According to SCDNR's online SC Natural Heritage Species Reviewer, there are no known occurrences of Monarch butterflies within a three-mile radius of the PSA (SCDNR 2022).

Effect Determination

Effect conclusions for the Monarch butterfly are not required under the ESA. However, the project is not anticipated to result in the mortality of any monarchs or limit the ability of the species to adequately breed, feed, or shelter.

7.4 Plants

7.4.1 Canby's dropwort (Oxypolis canbyi) - Endangered

Suitable habitat for the Canby's dropwort was not observed within the PSA during the field survey. According to SCDNR's online SC Natural Heritage Species Reviewer, there are no known occurrences within a three-mile radius of the PSA.

Effect Determination

It is anticipated that project will have **no effect** on the Canby's dropwort.

7.4.2 Rough-leaved loosestrife (*Lysimachia asperulaefolia*) – Endangered

Suitable habitat for the Rough-leaved loosestrife was not observed within the PSA during the field survey. According to SCDNR's online SC Natural Heritage Species Reviewer, there are no known occurrences within a three-mile radius of the PSA.

Effect Determination

It is anticipated that project will have no effect on the Rough-leaved loosestrife.

7.4.3 Smooth coneflower (*Echinacea laevigata*) — Endangered

Suitable habitat for the Smooth coneflower was not observed within the PSA. According to SCDNR's online SC Natural Heritage Species Reviewer, there are no known occurrences within a three-mile radius of the PSA.

Effect Determination

It is anticipated that project will have **no effect** on the Smooth coneflower.

SECTION 8.0 CONSERVATION MEASURES

A list of recommended Environmental Commitments specific to the federally protected species that may be indirectly affected by the project can be found at the end of this section.

8.1 Erosion, Sediment, and Turbidity Control

The contractor will obtain a National Pollutant Discharge Elimination System (NPDES) permit from the SCDHEC before construction can commence. Temporary silt/turbidity curtains will be installed prior to commencement of in-water work, where practicable. The contractor will be required to utilize BMPs for soil and erosion control during construction.

8.2 Permitting Requirements

The contractor will be required to adhere to all Special Conditions associated with federal, state, and local permits required to construct the project. It is anticipated that no Section 404 permit or Section 401 water quality certification will be required since no impacts to WOTUS will occur.

8.3 Recommended Environmental Commitments

Table 8-1 summarizes the effect minimization commitments listed in the previous sections of the document. These commitments are recommended to either avoid or minimize habitat impacts. Richland County and the contractor will be required to stay in compliance with any special conditions established in the required permit authorizations.

Table 8-1 Effect Minimization Commitments

- The contractor will obtain a NPDES permit from the SCDHEC before construction can commence.
- If existing permitted borrow sites are not available, the contractor will be responsible for addressing the potential effects to federally listed threatened and endangered species for any new borrow or disposal sites.
- Richland County and the contractor will be required to stay in compliance with any special conditions established in the required permit authorizations.

As coordination with resource and regulatory agencies progresses, Environmental Commitments will be developed. The contractor will be required to honor/implement SCDOT standard Environmental Commitments, and those project specific conditions developed through resource and regulatory agency coordination and the permitting process.

SECTION 9.0 CONCLUSIONS

After completing a literature search, a field surveys, and a habitat assessment, it was determined proposed project will have **no effect** on the American wood stork, Red-cockaded woodpecker, Shortnose sturgeon, Canby's dropwort, Rough-leaved loosestrife, or Smooth coneflower. The mortality of any bald eagles is not anticipated.

Since it has been determined that neither suitable habitat for the protected species listed in Richland County, nor the species themselves, will not be affected by the proposed project, this document meets the consultation requirements for both USFWS and NMFS under Section 7 of the ESA. See guidance letters from the respective agencies in Appendix E.

SECTION 10.0 REFERENCES CITED

- The Cornell Lab of Ornithology. 2021. eBird Mapper Tool. https://ebird.org/home. Accessed January 31, 2022.
- Daniels, Jaret C. 2003. *Butterflies of the Carolinas Field Guide*. Adventure Publications, Inc., Cambridge, MN
- Griffith, G., J. Omernik and J. Comstock. 2002. Ecoregions of South Carolina. https://www.nrc.gov/docs/ML1127/ML112710639.pdf. Accessed January 31, 2022.
- National Oceanic and Atmospheric Association (NOAA). 2022. Shortnose Sturgeon Species Directory. https://www.fisheries.noaa.gov/species/shortnose-sturgeon. Accessed January 27, 2022.
- National Park Service (NPS), Congaree National Park (CNP). 2021. Species Database. https://www.nps.gov/cong/learn/nature/index.htm. Accessed January 31, 2022.
- South Carolina Department of Health and Environmental Control (SCDHEC). 2022b. SC Active Mines Viewer. https://gis.dhec.sc.gov/activeminesviewer/. Accessed January 27, 2022.
- South Carolina Department of Health and Environmental Control (SCDHEC). 2021. Solid Waste Facilities. https://scdhec.gov/environment/land-management/solid-waste/solid-waste-facilities. Accessed January 27, 2022.
- South Carolina Department of Health and Environmental Control (SCDHEC). 2022a. SC Watershed Atlas. https://gis.dhec.sc.gov/watersheds/ Accessed January 27, 2022.
- South Carolina Department of Health and Environmental Control (SCDHEC). *Technical Report No. 1008-19: State of South Carolina Monitory Strategy for Calendar Year 2020.* 2020. https://scdhec.gov/sites/default/files/media/document/SC%20Monitoring%20Strategy%20CY%20200%20%281%29.pdf. Accessed January 27, 2022.
- South Carolina Department of Natural Resources (SCDNR). 2015a. South Carolina GIS Data. https://www.dnr.sc.gov/GIS/gisdownload.html. Accessed January 27, 2022.
- South Carolina Department of Natural Resources (SCDNR). 2015b. SC State Wildlife Action Plan. https://www.dnr.sc.gov/swap/supplemental/birds/baldeagle2015.pdf Accessed January 31, 2022.
- South Carolina Department of Natural Resources (SCDNR). 2022. SC Natural Heritage Species Reviewer. https://schtportal.dnr.sc.gov/portal/apps/sites/#/natural-heritage-program. Accessed January 31, 2022.
- US Army Corps of Engineers (USACE). 2010. Regional Supplement to the Corps of Engineers Wetland Delineation Manual: Atlantic and Gulf Coastal Plain Region (Version 2.0). U.S. Army Engineer Research and Development Center. Vicksburg, MS.

- United States Fish and Wildlife Service (USFWS). 1979. Cowardin, L. M., V. Carter, F. C. Golet, E. T. LaRoe. Classification of wetlands and deepwater habitats of the United States. U. S. Department of the Interior, Fish and Wildlife Service, Washington, D.C.
- United States Fish and Wildlife Service (USFWS). 2020b. Bald Eagles and Golden Eagles. https://www.fws.gov/southeast/our-services/permits/eagles/. Accessed on January 27, 2022.
- United States Fish and Wildlife Service (USFWS). 2020a. Bald Eagle Natural History and Sensitivity to Human Activity Information.

 www.fws.gov/midwest/eagle/Nhistory/humanact.html Accessed January 27, 2022.
- United States Fish and Wildlife Service (USFWS). 2011a. Canby's dropwort (Oxypolis canbyi). https://www.fws.gov/raleigh/species/es canbys dropwort.html Accessed January 27, 2022.
- United States Fish and Wildlife Service (USFWS). 2022b. Environmental Conservation Online System (ECOS). <u>Species Profile for monarch butterfly(Danaus plexippus)</u> (fws.gov). accessed January 27, 2022.
- United States Fish and Wildlife Service (USFWS). 2020b. Monarch (*Danaus plexippus*) Species Status Assessment Report, version 2.1 September 2020. https://ecos.fws.gov/ServCat/DownloadFile/191345. Accessed January 27, 2022.
- United States Fish and Wildlife Service (USFWS). 2007. National Bald Eagle Management Guidelines.

 https://www.fws.gov/migratorybirds/pdf/management/nationalbaldeaglenanagementguidelines.pdf. Accessed February 17, 2022.
- United States Fish and Wildlife Service (USFWS). 2022c. National Wetland Inventory. https://www.fws.gov/wetlands/. Accessed January 27, 2022.
- United States Fish and Wildlife Service (USFWS). 2020c. Red-cockaded Woodpecker Ecology. https://www.fws.gov/rcwrecovery/rcw.html. Accessed January 27, 2022.
- United States Fish and Wildlife Service (USFWS). 2011b. Rough-leaf Loosestrife (*Lysimachia asperulaefolia*). https://www.fws.gov/raleigh/species/es-rough-leaf-loosestrife.html. Accessed January 27, 2022.
- United States Fish and Wildlife Service (USFWS). 2003. Red-cockaded Woodpecker Recovery Plan. https://www.fws.gov/rcwrecovery/recovery plan.html. Accessed January 17, 2022.
- United States Fish and Wildlife Service (USFWS). 2011c. Smooth Coneflower (*Echinacea laevigata*). 5-YearReview: Summary and Evaluation. https://www.nrc.gov/docs/ML1128/ML112800311.pdf. Accessed January 27, 2022.
- United States Fish and Wildlife Service (USFWS). 2022a. South Carolina List of At-Risk, Candidate, Endangered, and Threatened Species by County. Charleston, SC.

- https://www.fws.gov/southeast/pdf/fact-sheet/south-carolina-species-list-by-county.pdf. Accessed on January 27, 2022.
- United States Fish and Wildlife Service (USFWS). 1989. Southeastern States Bald Eagle Recovery Plan. Atlanta, GA. https://ecos.fws.gov/docs/recovery plan/0604194.pdf. Accessed on January 27, 2022.
- United States Fish and Wildlife Service (USFWS). 2013. Wood stork (*Mycteria americana*). https://www.fws.gov/northflorida/Species-Accounts/PDFVersions/Wood-stork-2005.pdf Accessed January 27, 2022.
- United States Fish and Wildlife Service (USFWS). 1997. Wood Stork Recovery Plan. https://www.fws.gov/northflorida/WoodStorks/Documents/19970127 rpp Woodstork-recovery-plan-1997.pdf Accessed January 27, 2022.

APPENDIX A

FIGURES

APPENDIX B

SITE PHOTOGRAPHS

APPENDIX C

RICHLAND COUNTY PROTECTED SPECIES

APPENDIX D

CONCEPTUAL PLANS

APPENDIX E

USFWS AND NMFS GUIDANCE

Project Narrative and Supporting Documentation


FOR

SEPI Project #: SE21.196.00 No-Rise Flood Study for

Richland County Conservation Commission Richland County, South Carolina

Latitude: 33.83296 Longitude: -80.88602

January 2022



Andrew M. Howell, PE, CFM

Prepared by:



1 Glenwood Avenue Raleigh, NC 27603 Tel:919.789.9977 Fax:919.789.9591 SC COA: C02316

TABLE OF CONTENTS

PROJECT DESCRIPTION	1
EXISTING CONDITIONS MODEL	2
BASE GEOMETRY DEVELOPMENT	2
HYDROLOGY	3
RESULTS	3
GENERAL MODEL ASSUMPTIONS	4
REVISED MODEL	5
RESULTS	5

APPENDICES

APPENDIX A: PROJECT AREA OVERVIEW

APPENDIX B: PROJECT PHOTOS

APPENDIX C: USGS STREAMSTATS DRAINAGE AREA REPORTS

APPENDIX D: WSEL COMPARISON TABLES

APPENDIX E: HEC-RAS OUTPUT

APPENDIX F: CONTRACTION SCOUR ESTIMATE

APPENDIX G: NO-RISE / NO-IMPACT CERTIFICATIONS

APPENDIX H: STRUCTURE DESIGN DRAWINGS

ATTACHED

CERTIFIED TOPOGRAPHIC WORKMAP HEC-RAS MODEL (ELECTRONIC) No-Rise Model Narrative for Richland County Conservation Commission Mill Creek Tributary Richland County, South Carolina FIRM Panel 510 of 650 (Revised December 21, 2017)

Report Date: January 2022

PROJECT DESCRIPTION

The purpose of this study is to evaluate the potential floodplain impacts of the proposed replacement of an existing bridge structure on the Richland County Conservation Commission property over Mill Creek Tributary in Richland County, South Carolina. This study demonstrates a "No-Rise" condition, i.e. no increase in 100-year "Base Flood" Water Surface Elevations (WSEL) due to the project as proposed. The coordinates of the structure are as follows:

Latitude: 33.83296 Longitude: -80.88602

The existing structure is a six (6) span, 64'-0" timber bridge. Based upon field measurements, the elevation difference from creek bed to roadway crown is +/- 10 feet. The existing bridge open area is roughly 399 square feet. The existing bridge open area below the 100-year WSEL is roughly 379 square feet with the downstream face being most restrictive.

The proposed replacement structure a single span, 100-foot pre-stressed concrete box beam bridge, 39" deep and 18-feet wide on the approximate existing horizontal profile. The proposed bridge will be located at the approximate existing location with a skew angle of 90°. The proposed bridge open area is roughly 427 square feet. The hydraulic analysis described in this document demonstrates that the proposed bridge design will result in no increase in Base Flood Elevations for flooding originating in the Mill Creek Tributary drainage area.

The bridge crossing over Mill Creek Tributary is located within an area designated as a Special Flood Hazard Area (SFHA), Zone A. The SFHA is the result of backwater from the Congaree River located downstream of the existing bridge and tributaries. Mill Creek Tributary is <u>not</u> currently within a Federal Emergency Management Agency (FEMA) Effective Flood Study. The crossing is located on Flood Insurance Rate Map (FIRM) number 45079C0510L, dated as Revised December 21, 2017.

All surveys and proposed design data are referenced to North American Vertical Datum (NAVD) 88.

An overview of the project site may be viewed in <u>Appendix A</u> and on the attached Certified Topographic Workmap (No-Rise Flood Study Figure).

No-Rise Flood Study Richland County Conservation Commission

EXISTING CONDITIONS MODEL

An Existing Conditions Hydraulic Model was developed using the United States Army Corps of Engineers (USACE) one-dimensional river analysis software, HEC-RAS version 5.0.7. The model was built utilizing best available geographic and hydrologic data for Richland County, South Carolina.

Base Geometry Development

Various source data was utilized in the development of base geometry for the bridge crossing and adjacent floodplain. A conventional, ground survey event was conducted in August 2021 to obtain existing roadway, floodplain, and stream data. Publicly available LiDAR surface data from the South Carolina Department of Natural Resources (SCDNR) was used outside the limits of conventional and aerial survey. LiDAR data in ".tif" depth raster format was used to develop the base surface data in HECRAS, and the same data in "was used in ".shp" GIS shapefile format to develop the flood study figures.

A streamline representing the run of Mill Creek Tributary was developed using aerial imagery, LiDAR contour data, field observation, and the United States Geologic Survey (USGS) National Hydrography Dataset (NHD). The flow path used in hydraulic modeling reflects the field verified condition. Once finalized, the flow path was used to determine River Stationing, or distance along the run of the creek from the mouth at the confluence with Dead River.

A total of eight (8) cross sections were developed along the run of Mill Creek Tributary. Three (3) cross sections were located from the mouth to the downstream face of the existing bridge, and five (5) cross sections were located from the upstream face of existing bridge to the limit of study. The cross sections are described below:

309	Downstream Limit of Study (309 feet above mouth / confluence)
513	Downstream Limit of Expansion Reach (Bridge Exit Section #1)
624	Downstream Toe of Fill (Bridge Section #2)
662	Upstream Toe of Fill (Bridge Section #3)
744	Upstream Limit of Contraction Reach (Bridge Approach Section #4)
1016	Section along run of creek (1,016 feet above mouth / confluence)
1444	Section along run of creek (1,444 feet above mouth / confluence)
2286	Upstream Limit of Study (2,286 feet above mouth / confluence)

Existing roadway profile and bridge geometric data were developed from the results of conventional field survey. The highest high chord, and lowest low chords at each point along the roadway profile and bridge were used. Existing timber bents are generally 1 foot in diameter and circular. Sloping abutments were not present based upon field observation and survey of the existing structure.

Based upon field inspection and historical aerial photography, Manning's roughness values were determined to be 0.120 for the left and right floodplain, and 0.045 for the main channel. The project site, drainage area and floodplain all reside within a heavily forested region surrounded by primarily

agricultural (timber) and conservation land uses. The floodplain may be described as a heavy stand of timber, few down trees, moderate undergrowth with flood stage reaching branches.

Ineffective flow areas have been set upstream and downstream of the existing bridge based upon expansion and contraction ratios of 1:1, both sides. A contraction coefficient of 0.3 and an expansion coefficient of 0.5 was used for cross sections at the Approach, Upstream Face and Downstream Face.

Photographs of the existing bridge crossing and adjacent floodplain may be viewed in **Appendix B**.

Hydrology

Contributing drainage areas for Mill Creek Tributary were delineated at the mouth / confluence with Dead River, roughly 309 feet downstream of the bridge crossing, and at a point downstream of the Approach cross section, approximately 744 feet upstream of the mouth. Multiple flow change locations were used for this analysis due to the presence of a large tributary connection downstream of the Approach cross section which may be seen on the flood study figure in this report. Discharges were computed using USGS regional regression equations developed in Scientific Investigations Report (SIR) 2009-5156, Magnitude and Frequency of Rural Floods in the Southeastern United States, through 2006, Volume 3, South Carolina. The site is located within Hydrologic Region 4. A peak discharge summary for the site is shown below.

		Peak Discharge (cfs)					
Flooding Source	Location	Drainage Area (sq. mi.)	5-year	10-year	25-year	100-year	500-year
Mill Creek Tributary	Bridge Approach Section 744 feet above Mouth	1.84	180	253	355	546	784
Mill Creek Tributary	Mouth of Creek	4.12	299	416	579	882	1,250

Results

The 100-year WSEL, computed at a point 12 feet upstream of the face of the existing bridge is 105.60 feet, and produces 0.03 feet of backwater. For this report, "backwater" is defined as the increase in WSEL as compared to a "natural" condition, in which no bridge or fill existed within the natural floodplain. Flood profile comparison tables may be viewed in **Appendix D** of this report. Raw HEC-RAS output has been included in **Appendix E**.

General Model Assumptions

Mill Creek Tributary is located within the Congaree River Floodplain. This area is depicted on FIRM Panels as Zone A with no base flood elevations established. Multiple minor tributaries existing within this floodplain which are all subject to backwater flooding from the Congaree River. Due to the difference in scale of drainage areas of the Congaree and Mill Creek Tributary, the analysis for this project considers flooding resulting from the Mill Creek Tributary drainage area only. Per FHWA guidance, hydrograph peaks are assumed coincident when the drainage area of the larger flood source is roughly three times the drainage area of the tributary or smaller.

Further, flooding on minor tributaries within the larger Congaree River floodplain appears to cross drainage area boundaries regularly due to the very small difference in floodplain elevations. Therefore, for the purpose of developing a model for the bridge replacement site, we have assumed an effective flow boundary exists along the drainage area boundary for the project prior to spilling over to the drainage area for adjacent minor tributaries. Drainage area boundaries were estimated using the USGS StreamStats web application. An overview of the drainage areas and regression analyses used for this project have been included in **Appendix C**.

REVISED MODEL

The design criteria for the proposed replacement structure is for the design to maintain or improve the existing condition water surface profile at all points along the run of Mill Creek Tributary during a 100-year design peak discharge. In other words, the structure must be designed to produce "No-Rise" and no adverse impact to the surrounding property, as compared to the Existing Conditions discussed in the previous section.

A Revised Model was developed utilizing the base geometry and hydrology from the Existing Conditions Model. The proposed crossing was modified to reflect the proposed replacement structure as described herein, and as detailed in the attached structure design. **See Appendix H**.

As discussed in the Project Description, the proposed replacement structure is a single span, 100-foot pre-stressed concrete box beam bridge, 39" deep and 18-feet wide on the approximate existing horizontal profile. The proposed bridge will be located at the approximate existing location with a skew angle of 90° .

Results

The 100-year WSEL, computed at a point 12 feet upstream of the face of the proposed bridge is 105.60 feet, and produces 0.03 feet of backwater, as defined in the Existing Conditions Model section above. Compared to Existing Conditions, the proposed culvert produces 0.00-foot increase in the 100- year WSEL at the upstream toe of fill. Flood profile comparison tables may be viewed in <u>Appendix D</u> of this report. Raw HEC-RAS output has been included in <u>Appendix E</u>.

Scour due to flooding which originates within the Mill Creek Tributary drainage area is not anticipated to present a substantial issue. The bridge crossing does not represent a significant obstruction to the floodplain. For informational purposes only, an estimate of contraction scour using USGS SIR 2016-5121 has been provided in **Appendix F**.

The "No-Rise" and "No-Impact" Certification Statements have been included in Appendix G.

APPENDIX A PROJECT AREA OVERVIEW



<u>Latitude: 33.83296</u> <u>Longitude: -80.88602</u>

Project is located on USGS **Saylors Lake Quadrangle**, South Carolina, 7.5 Minute Series

Nearest Intersection: Old Bluff Road and Mosely Oaks Road (Lat: 33.85069 Long: -80.87366)

Bridge is located immediately west of Mosely Oaks Road.

APPENDIX B PROJECT PHOTOS



Existing Bridge Crossing – Facing West – Flow Direction from RT to LT



Existing Bridge Crossing Facing Upstream Showing Superstructure and Pile Bents



Mill Creek Tributary Facing Upstream



Mill Creek Tributary Facing Downstream



Typical Land Use within Drainage Area – Timberland and Conservation Areas in Winter



Existing Dirt Road Access to Bridge with Typical Wooded Floodplain in Winter

APPENDIX C USGS STREAMSTATS DRAINAGE AREA REPORTS

RCCC Basin 1 StreamStats Report

Region ID: SC

Workspace ID: SC20211013171221674000

Clicked Point (Latitude, Longitude): 33.83302, -80.88620

Time: 2021-10-13 13:12:40 -0400



Basin Characte	ristics		
Parameter Code	Parameter Description	Value	Unit
DRNAREA	Area that drains to a point on a stream	1.84	square miles
PCTREG1	Percentage of drainage area located in Region 1 - Piedmont / Ridge and Valley	0	percent
PCTREG2	Percentage of drainage area located in Region 2 - Blue Ridge	0	percent
PCTREG3	Percentage of drainage area located in Region 3 - Sandhills	0	percent
PCTREG4	Percentage of drainage area located in Region 4 - Coastal Plains	100	percent

Parameter Code	Parameter Description	Value	Unit
PCTREG5	Percentage of drainage area located in Region 5 - Lower Tifton Uplands	0	percent
LC06IMP	Percentage of impervious area determined from NLCD 2006 impervious dataset	0.02	percent
I24H50Y	Maximum 24-hour precipitation that occurs on average once in 50 years	7.6	inches

Peak-Flow Statistics Parameters [Peak Southeast US over 1 sqmi 2009 5156]

Parameter Code	Parameter Name	Value	Units	Min Limit	Max Limit
DRNAREA	Drainage Area	1.84	square miles	1	9000
PCTREG1	Percent Area in Region 1	0	percent	0	100
PCTREG2	Percent Area in Region 2	0	percent	0	100
PCTREG3	Percent Area in Region 3	0	percent	0	100
PCTREG4	Percent Area in Region 4	100	percent	0	100
PCTREG5	Percent Area in Region 5	0	percent	0	100

Peak-Flow Statistics Flow Report [Peak Southeast US over 1 sqmi 2009 5156]

PII: Prediction Interval-Lower, Plu: Prediction Interval-Upper, ASEp: Average Standard Error of Prediction, SE: Standard Error (other -- see report)

Statistic	Value	Unit	PII	Plu	ASEp
50-percent AEP flood	89.5	ft^3/s	51.4	156	34.5
20-percent AEP flood	180	ft^3/s	104	311	34
10-percent AEP flood	253	ft^3/s	144	445	35.1
4-percent AEP flood	355	ft^3/s	195	647	37.5
2-percent AEP flood	446	ft^3/s	237	839	39.6
1-percent AEP flood	546	ft^3/s	280	1060	41.9
0.5-percent AEP flood	640	ft^3/s	317	1290	44.3
0.2-percent AEP flood	784	ft^3/s	370	1660	47.7

Peak-Flow Statistics Citations

Feaster, T.D., Gotvald, A.J., and Weaver, J.C.,2009, Magnitude and Frequency of Rural Floods in the Southeastern United States, 2006: Volume 3, South Carolina: U.S. Geological Survey Scientific Investigations Report 2009-5156, 226 p.

(http://pubs.usgs.gov/sir/2009/5156/)

USGS Data Disclaimer: Unless otherwise stated, all data, metadata and related materials are considered to satisfy the quality standards relative to the purpose for which the data were collected. Although these data and associated metadata have been reviewed for accuracy and completeness and approved for release by the U.S. Geological Survey (USGS), no warranty expressed or implied is made regarding the display or utility of the data for other purposes, nor on all computer systems, nor shall the act of distribution constitute any such warranty.

USGS Software Disclaimer: This software has been approved for release by the U.S. Geological Survey (USGS). Although the software has been subjected to rigorous review, the USGS reserves the right to update the software as needed pursuant to further analysis and review. No warranty, expressed or implied, is made by the USGS or the U.S. Government as to the functionality of the software and related material nor shall the fact of release constitute any such warranty. Furthermore, the software is released on condition that neither the USGS nor the U.S. Government shall be held liable for any damages resulting from its authorized or unauthorized use.

USGS Product Names Disclaimer: Any use of trade, firm, or product names is for descriptive purposes only and does not imply endorsement by the U.S. Government.

Application Version: 4.6.2

StreamStats Services Version: 1.2.22

NSS Services Version: 2.1.2

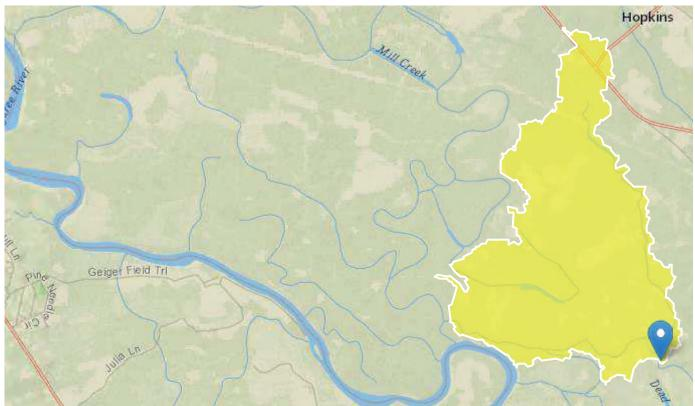
RCCC Basin Combined StreamStats Report

Region ID: SC

Workspace ID: SC20211013172603030000

Clicked Point (Latitude, Longitude): 33.83254, -80.88639

Time: 2021-10-13 13:26:23 -0400



Basin Characte	ristics		
Parameter Code	Parameter Description	Value	Unit
DRNAREA	Area that drains to a point on a stream	4.12	square miles
PCTREG1	Percentage of drainage area located in Region 1 - Piedmont / Ridge and Valley	0	percent
PCTREG2	Percentage of drainage area located in Region 2 - Blue Ridge	0	percent
PCTREG3	Percentage of drainage area located in Region 3 - Sandhills	0	percent
PCTREG4	Percentage of drainage area located in Region 4 - Coastal Plains	100	percent

Parameter Code	Parameter Description	Value	Unit
PCTREG5	Percentage of drainage area located in Region 5 - Lower Tifton Uplands	0	percent
LC06IMP	Percentage of impervious area determined from NLCD 2006 impervious dataset	0.16	percent
124H50Y	Maximum 24-hour precipitation that occurs on average once in 50 years	7.6	inches

Peak-Flow Statistics Parameters [Peak Southeast US over 1 sqmi 2009 5156]

Parameter Code	Parameter Name	Value	Units	Min Limit	Max Limit
DRNAREA	Drainage Area	4.12	square miles	1	9000
PCTREG1	Percent Area in Region 1	0	percent	0	100
PCTREG2	Percent Area in Region 2	0	percent	0	100
PCTREG3	Percent Area in Region 3	0	percent	0	100
PCTREG4	Percent Area in Region 4	100	percent	0	100
PCTREG5	Percent Area in Region 5	0	percent	0	100

Peak-Flow Statistics Flow Report [Peak Southeast US over 1 sqmi 2009 5156]

PII: Prediction Interval-Lower, Plu: Prediction Interval-Upper, ASEp: Average Standard Error of Prediction, SE: Standard Error (other -- see report)

Statistic	Value	Unit	PII	Plu	ASEp
50-percent AEP flood	151	ft^3/s	86.8	263	34.5
20-percent AEP flood	299	ft^3/s	173	516	34
10-percent AEP flood	416	ft^3/s	237	731	35.1
4-percent AEP flood	579	ft^3/s	318	1050	37.5
2-percent AEP flood	723	ft^3/s	385	1360	39.6
1-percent AEP flood	882	ft^3/s	454	1710	41.9
0.5-percent AEP flood	1030	ft^3/s	512	2070	44.3
0.2-percent AEP flood	1250	ft^3/s	591	2640	47.7

Peak-Flow Statistics Citations

Feaster, T.D., Gotvald, A.J., and Weaver, J.C., 2009, Magnitude and Frequency of Rural Floods in the Southeastern United States, 2006: Volume 3, South Carolina: U.S. Geological Survey Scientific Investigations Report 2009-5156, 226 p.

(http://pubs.usgs.gov/sir/2009/5156/)

USGS Data Disclaimer: Unless otherwise stated, all data, metadata and related materials are considered to satisfy the quality standards relative to the purpose for which the data were collected. Although these data and associated metadata have been reviewed for accuracy and completeness and approved for release by the U.S. Geological Survey (USGS), no warranty expressed or implied is made regarding the display or utility of the data for other purposes, nor on all computer systems, nor shall the act of distribution constitute any such warranty.

USGS Software Disclaimer: This software has been approved for release by the U.S. Geological Survey (USGS). Although the software has been subjected to rigorous review, the USGS reserves the right to update the software as needed pursuant to further analysis and review. No warranty, expressed or implied, is made by the USGS or the U.S. Government as to the functionality of the software and related material nor shall the fact of release constitute any such warranty. Furthermore, the software is released on condition that neither the USGS nor the U.S. Government shall be held liable for any damages resulting from its authorized or unauthorized use.

USGS Product Names Disclaimer: Any use of trade, firm, or product names is for descriptive purposes only and does not imply endorsement by the U.S. Government.

Application Version: 4.6.2

StreamStats Services Version: 1.2.22

NSS Services Version: 2.1.2

APPENDIX D WSEL COMPARISON TABLES

	River Station			5-Year Wat	е		
Natural	Existing	Proposed	River Station Info	Natural Condition WSEL	Existing Condition WSEL	Proposed Condition WSEL	Project Impact WSEL Change Proposed vs. Existing
2286	2286	2286	Upstream Limit of Study	103.82	103.83	103.83	0.00
1444	1444	1444		103.52	103.54	103.53	-0.01
1016	1016	1016		103.40	103.42	103.41	-0.01
744	744	744	Bridge Approach Section #4	103.35	103.37	103.37	0.00
662	662	662	Bridge U/S Toe of Fill Section #3	103.35	103.36	103.36	0.00
	643	643	RCCC Bridge Crossing				
624	624	624	Bridge D/S Toe of Fill Section #2	103.34	103.35	103.35	0.00
513	513	513	Bridge Exit Section #1	103.23	103.23	103.23	0.00
309	309	309	Downstream Limit of Study	102.88	102.88	102.88	0.00

	River Station				10-Year Wat	er Surface Profi	le
Natural	Existing	Proposed	River Station Info	Natural Condition WSEL	Existing Condition WSEL	Proposed Condition WSEL	Project Impact WSEL Change Proposed vs. Existing
2286	2286	2286	Upstream Limit of Study	104.52	105.32	104.53	-0.79
1444	1444	1444		104.23	105.05	104.24	-0.81
1016	1016	1016		104.10	104.91	104.11	-0.80
744	744	744	Bridge Approach Section #4	104.03	104.84	104.05	-0.79
662	662	662	Bridge U/S Toe of Fill Section #3	104.02	104.82	104.04	-0.78
	643	643	RCCC Bridge Crossing				
624	624	624	Bridge D/S Toe of Fill Section #2	104.01	104.79	104.02	-0.77
513	513	513	Bridge Exit Section #1	103.89	104.66	103.89	-0.77
309	309	309	Downstream Limit of Study	103.50	104.23	103.50	-0.73

	River Station				25-Year Wat	ter Surface Profi	ile
Natural	Existing	Proposed	River Station Info	Natural Condition WSEL	Existing Condition WSEL	Proposed Condition WSEL	Project Impact WSEL Change Proposed vs. Existing
2286	2286	2286	Upstream Limit of Study	105.31	105.32	105.31	-0.01
1444	1444	1444		105.02	105.05	105.03	-0.02
1016	1016	1016		104.89	104.91	104.89	-0.02
744	744	744	Bridge Approach Section #4	104.81	104.84	104.82	-0.02
662	662	662	Bridge U/S Toe of Fill Section #3	104.80	104.82	104.80	-0.02
	643	643	RCCC Bridge Crossing				
624	624	624	Bridge D/S Toe of Fill Section #2	104.78	104.79	104.79	0.00
513	513	513	Bridge Exit Section #1	104.66	104.66	104.66	0.00
309	309	309	Downstream Limit of Study	104.23	104.23	104.23	0.00

	River Station			100-Year Water Surface Pro					
Natural	Existing	Proposed	River Station Info	Natural Condition WSEL	Existing Condition WSEL	Proposed Condition WSEL	Project Impact WSEL Change Proposed vs. Existing		
2286	2286	2286	Upstream Limit of Study	106.18	106.20	106.20	0.00		
1444	1444	1444		105.88	105.90	105.90	0.00		
1016	1016	1016		105.70	105.73	105.73	0.00		
744	744	744	Bridge Approach Section #4	105.59	105.62	105.62	0.00		
662	662	662	Bridge U/S Toe of Fill Section #3	105.57	105.60	105.60	0.00		
	643	643	RCCC Bridge Crossing						
624	624	624	Bridge D/S Toe of Fill Section #2	105.54	105.54	105.54	0.00		
513	513	513	Bridge Exit Section #1	105.48	105.48	105.48	0.00		
309	309	309	Downstream Limit of Study	105.08	105.08	105.08	0.00		

	River Station				500-Year Wa	ter Surface Prof	ile
Natural	Existing	Proposed	River Station Info	Natural Condition WSEL	Existing Condition WSEL	Proposed Condition WSEL	Project Impact WSEL Change Proposed vs. Existing
2286	2286	2286	Upstream Limit of Study	106.71	106.74	106.73	-0.01
1444	1444	1444		106.45	106.50	106.48	-0.02
1016	1016	1016		106.24	106.31	106.28	-0.03
744	744	744	Bridge Approach Section #4	106.08	106.16	106.12	-0.04
662	662	662	Bridge U/S Toe of Fill Section #3	106.04	106.12	106.08	-0.04
	643	643	RCCC Bridge Crossing				
624	624	624	Bridge D/S Toe of Fill Section #2	105.99	106.00	106.00	0.00
513	513	513	Bridge Exit Section #1	105.97	105.97	105.97	0.00
309	309	309	Downstream Limit of Study	105.58	105.58	105.58	0.00

APPENDIX E HEC-RAS OUTPUT

NATURAL RUN

HEC-RAS Plan: Natural River: Mill Creek Trib Reach: Reach-1

HEC-RAS P	rian: Naturai F	River: Mill Cree	k Trib Reach	: Reach-1								
Reach	River Sta	Profile	Q Total	Min Ch El	W.S. Elev	Crit W.S.	E.G. Elev	E.G. Slope	Vel Chnl	Flow Area	Top Width	Froude # Chl
			(cfs)	(ft)	(ft)	(ft)	(ft)	(ft/ft)	(ft/s)	(sq ft)	(ft)	
Reach-1	2286	2yr	89.50	100.70	102.71	101.54	102.75	0.001535	1.56	57.26	42.70	0.24
Reach-1	2286	5yr	180.00	100.70	103.82	101.99	103.86	0.000910	1.65	108.95	506.88	0.20
Reach-1	2286	10yr	253.00	100.70	104.52	102.33	104.56	0.000765	1.74	145.61	2029.55	0.19
Reach-1	2286	25yr	355.00	100.70	105.31	102.65	105.36	0.000700	1.86	190.57	3135.58	0.18
Reach-1	2286	50yr	446.00	100.70	105.81	102.89	105.87	0.000676	1.99	271.70	3844.21	0.18
Reach-1	2286	100yr	546.00	100.70	106.18	103.12	106.25	0.000640	2.07	486.18	4584.16	0.18
Reach-1	2286	200yr	640.00	100.70	106.45	103.32	106.51	0.000607	2.10	713.76	5025.96	0.18
Reach-1	2286	500yr	784.00	100.70	106.71	103.59	106.73	0.000309	1.56	1764.13	5501.04	0.13
Reach-1	1444	2yr	89.50	100.07	102.38	100.55	102.39	0.000192	0.73	123.21	60.64	0.09
Reach-1	1444	5yr	180.00	100.07	103.52	100.83	103.53	0.000204	0.91	198.68	179.05	0.10
Reach-1	1444	10yr	253.00	100.07	104.23	101.02	104.24	0.000220	0.99	254.57	1222.78	0.10
Reach-1	1444	25yr	355.00	100.07	105.02	101.25	105.04	0.000222	1.07	330.96	2727.28	0.10
Reach-1	1444	50yr	446.00	100.07	105.53	101.44	105.55	0.000236	1.16	395.80	3350.95	0.11
Reach-1	1444	100yr	546.00	100.07	105.88	101.63	105.90	0.000264	1.27	533.61	4171.89	0.12
Reach-1	1444	200yr	640.00	100.07	106.14	101.80	106.17	0.000276	1.35	734.01	5029.92	0.12
Reach-1	1444	500yr	784.00	100.07	106.45	102.05	106.48	0.000282	1.43	1112.36	5845.70	0.12
Reach-1	1016	2yr	89.50	99.75	102.27	100.36	102.28	0.000326	0.96	93.48	44.46	0.12
Reach-1	1016	5yr	180.00	99.75	103.40	100.70	103.42	0.000355	1.19	151.42	144.06	0.13
Reach-1	1016	10yr	253.00	99.75	104.10	100.95	104.12	0.000354	1.32	191.55	898.35	0.13
Reach-1	1016	25yr	355.00	99.75	104.89	101.24	104.92	0.000362	1.47	240.75	2608.14	0.13
Reach-1	1016	50yr	446.00	99.75	105.38	101.48	105.42	0.000391	1.63	273.72	3004.22	0.14
Reach-1	1016	100yr	546.00	99.75	105.70	101.73	105.76	0.000450	1.85	319.83	3617.56	0.15
Reach-1	1016	200yr	640.00	99.75	105.94	101.94	106.01	0.000504	2.02	421.19	4449.56	0.16
Reach-1	1016	500yr	784.00	99.75	106.24	102.30	106.31	0.000546	2.19	725.00	5445.02	0.17
Reach-1	744	2yr	151.00	97.33	102.25	98.07	102.25	0.000065	0.68	220.67	48.70	0.06
Reach-1	744	5yr	299.00	97.33	103.35	98.50	103.37	0.000131	1.09	275.46	113.42	0.08
Reach-1	744	10yr	416.00	97.33	104.03	98.79	104.06	0.000181	1.34	322.37	1184.24	0.10
Reach-1	744	25yr	579.00	97.33	104.81	99.14	104.85	0.000229	1.62	441.46	2834.70	0.11
Reach-1	744	50yr	723.00	97.33	105.29	99.43	105.33	0.000266	1.82	582.12	3565.73	0.12
Reach-1	744	100yr	882.00	97.33	105.59	99.73	105.66	0.000325	2.07	683.54	4153.19	0.13
Reach-1	744	200yr	1030.00	97.33	105.81	99.98	105.89	0.000385	2.30	766.18	4435.48	0.15
Reach-1	744	500yr	1250.00	97.33	106.08	100.33	106.17	0.000472	2.61	940.72	5084.21	0.16
Reach-1	662	2yr	151.00	97.70	102.24	98.36	102.25	0.000057	0.62	243.86	58.32	0.05
Reach-1	662	5yr	299.00	97.70	103.35	98.73	103.36	0.000110	0.97	309.83	140.65	0.08

HEC-RAS Plan: Natural River: Mill Creek Trib Reach: Reach-1 (Continued)

Reach	River Sta	Profile	Q Total	Min Ch El	W.S. Elev	Crit W.S.	E.G. Elev	E.G. Slope	Vel Chnl	Flow Area	Top Width	Froude # Chl
			(cfs)	(ft)	(ft)	(ft)	(ft)	(ft/ft)	(ft/s)	(sq ft)	(ft)	
Reach-1	662	10yr	416.00	97.70	104.02	98.99	104.05	0.000145	1.18	352.37	1214.20	0.09
Reach-1	662	25yr	579.00	97.70	104.80	99.30	104.83	0.000183	1.44	414.67	2645.28	0.10
Reach-1	662	50yr	723.00	97.70	105.27	99.56	105.31	0.000222	1.66	466.59	3551.33	0.11
Reach-1	662	100yr	882.00	97.70	105.57	99.81	105.63	0.000283	1.93	520.42	3918.99	0.13
Reach-1	662	200yr	1030.00	97.70	105.79	100.04	105.86	0.000345	2.18	572.27	4252.77	0.14
Reach-1	662	500yr	1250.00	97.70	106.04	100.36	106.13	0.000442	2.52	706.26	4995.98	0.16
Reach-1	624	2yr	151.00	98.07	102.24	98.75	102.25	0.000087	0.72	209.04	54.17	0.06
Reach-1	624	5yr	299.00	98.07	103.34	99.15	103.35	0.000156	1.11	269.71	217.95	0.09
Reach-1	624	10yr	416.00	98.07	104.01	99.41	104.04	0.000203	1.35	308.53	1207.02	0.10
Reach-1	624	25yr	579.00	98.07	104.78	99.75	104.82	0.000251	1.64	360.27	2761.87	0.12
Reach-1	624	50yr	723.00	98.07	105.25	100.01	105.30	0.000303	1.89	399.64	3528.54	0.13
Reach-1	624	100yr	882.00	98.07	105.54	100.28	105.62	0.000386	2.20	437.92	3959.57	0.15
Reach-1	624	200yr	1030.00	98.07	105.75	100.52	105.84	0.000472	2.48	483.70	4401.80	0.17
Reach-1	624	500yr	1250.00	98.07	105.99	100.84	106.11	0.000603	2.87	624.88	5099.06	0.19
Reach-1	513	2yr	151.00	99.75	102.18	100.58	102.22	0.000924	1.68	90.07	39.71	0.20
Reach-1	513	5yr	299.00	99.75	103.23	101.06	103.31	0.001224	2.22	134.72	95.15	0.23
Reach-1	513	10yr	416.00	99.75	103.89	101.37	103.98	0.001452	2.46	169.35	1106.96	0.26
Reach-1	513	25yr	579.00	99.75	104.66	101.76	104.76	0.001563	2.58	272.72	2977.60	0.27
Reach-1	513	50yr	723.00	99.75	105.16	102.08	105.24	0.001193	2.44	605.84	3886.61	0.24
Reach-1	513	100yr	882.00	99.75	105.48	102.40	105.55	0.000982	2.36	1019.09	4479.70	0.22
Reach-1	513	200yr	1030.00	99.75	105.70	102.68	105.76	0.000916	2.37	1400.70	5124.95	0.21
Reach-1	513	500yr	1250.00	99.75	105.97	103.17	106.01	0.000775	2.28	2098.51	5944.05	0.20
Reach-1	309	2yr	151.00	99.60	101.88	100.65	101.95	0.002002	2.17	69.74	38.66	0.28
Reach-1	309	5yr	299.00	99.60	102.88	101.21	102.99	0.002001	2.67	111.91	45.03	0.30
Reach-1	309	10yr	416.00	99.60	103.50	101.56	103.63	0.002002	2.95	140.80	159.59	0.31
Reach-1	309	25yr	579.00	99.60	104.23	102.00	104.39	0.002003	3.26	177.66	2207.92	0.31
Reach-1	309	50yr	723.00	99.60	104.74	102.33	104.92	0.002002	3.46	273.60	3206.89	0.32
Reach-1	309	100yr	882.00	99.60	105.08	102.65	105.26	0.002004	3.59	467.83	3782.29	0.32
Reach-1	309	200yr	1030.00	99.60	105.30	102.94	105.48	0.002004	3.68	625.55	4109.84	0.32
Reach-1	309	500yr	1250.00	99.60	105.58	103.32	105.76	0.002004	3.85	875.95	4803.78	0.33

EXISTING CONDITIONS RUN

HEC-RAS Plan: Existing River: Mill Creek Trib Reach: Reach-1

HEC-RAS P	'lan: Existing	River: Mill Cree	ek Trib Reach	: Reach-1								
Reach	River Sta	Profile	Q Total	Min Ch El	W.S. Elev	Crit W.S.	E.G. Elev	E.G. Slope	Vel Chnl	Flow Area	Top Width	Froude # Chl
			(cfs)	(ft)	(ft)	(ft)	(ft)	(ft/ft)	(ft/s)	(sq ft)	(ft)	
Reach-1	2286	2yr	89.50	100.70	102.72	101.54	102.76	0.001520	1.56	57.47	42.76	0.24
Reach-1	2286	5yr	180.00	100.70	103.83	101.99	103.87	0.000896	1.64	109.52	517.33	0.20
Reach-1	2286	10yr	253.00	100.70	104.53	102.33	104.58	0.000751	1.73	146.50	2085.33	0.19
Reach-1	2286	25yr	355.00	100.70	105.32	102.65	105.38	0.000689	1.85	191.66	3143.29	0.18
Reach-1	2286	50yr	446.00	100.70	105.83	102.89	105.89	0.000663	1.98	278.59	3870.19	0.18
Reach-1	2286	100yr	546.00	100.70	106.20	103.12	106.26	0.000627	2.05	497.92	4606.33	0.18
Reach-1	2286	200yr	640.00	100.70	106.47	103.32	106.52	0.000590	2.08	730.61	5038.89	0.18
Reach-1	2286	500yr	784.00	100.70	106.74	103.59	106.76	0.000289	1.52	1830.46	5576.07	0.13
Reach-1	1444	2yr	89.50	100.07	102.39	100.55	102.40	0.000189	0.72	123.74	60.72	0.09
Reach-1	1444	5yr	180.00	100.07	103.54	100.83	103.55	0.000201	0.90	199.86	181.31	0.10
Reach-1	1444	10yr	253.00	100.07	104.25	101.02	104.26	0.000216	0.99	256.39	1298.42	0.10
Reach-1	1444	25yr	355.00	100.07	105.05	101.25	105.07	0.000218	1.06	333.37	2749.44	0.10
Reach-1	1444	50yr	446.00	100.07	105.55	101.44	105.57	0.000232	1.15	400.41	3380.04	0.11
Reach-1	1444	100yr	546.00	100.07	105.90	101.63	105.93	0.000258	1.26	546.97	4240.79	0.12
Reach-1	1444	200yr	640.00	100.07	106.17	101.80	106.19	0.000267	1.33	760.78	5100.90	0.12
Reach-1	1444	500yr	784.00	100.07	106.50	102.05	106.53	0.000262	1.39	1196.51	5957.32	0.12
Reach-1	1016	2yr	89.50	99.75	102.28	100.36	102.29	0.000323	0.95	93.93	44.63	0.12
Reach-1	1016	5yr	180.00	99.75	103.42	100.70	103.44	0.000348	1.18	152.42	147.26	0.13
Reach-1	1016	10yr	253.00	99.75	104.12	100.95	104.15	0.000347	1.31	192.94	985.38	0.13
Reach-1	1016	25yr	355.00	99.75	104.91	101.24	104.95	0.000355	1.46	242.46	2647.64	0.13
Reach-1	1016	50yr	446.00	99.75	105.40	101.48	105.44	0.000384	1.62	275.77	3034.75	0.14
Reach-1	1016	100yr	546.00	99.75	105.73	101.73	105.78	0.000441	1.83	325.60	3675.67	0.15
Reach-1	1016	200yr	640.00	99.75	105.98	101.94	106.04	0.000489	2.00	445.59	4609.18	0.16
Reach-1	1016	500yr	784.00	99.75	106.31	102.30	106.38	0.000497	2.11	819.85	5661.26	0.17
Reach-1	744	2yr	151.00	97.33	102.26	98.07	102.26	0.000065	0.68	221.17	48.71	0.06
Reach-1	744	5yr	299.00	97.33	103.37	98.50	103.39	0.000130	1.08	276.41	115.00	0.08
Reach-1	744	10yr	416.00	97.33	104.06	98.79	104.08	0.000179	1.33	324.54	1267.33	0.10
Reach-1	744	25yr	579.00	97.33	104.84	99.14	104.87	0.000226	1.61	448.44	2865.51	0.11
Reach-1	744	50yr	723.00	97.33	105.31	99.43	105.36	0.000261	1.81	590.39	3637.15	0.12
Reach-1	744	100yr	882.00	97.33	105.62	99.73	105.68	0.000319	2.06	693.05	4187.49	0.13
Reach-1	744	200yr	1030.00	97.33	105.85	99.98	105.92	0.000377	2.28	782.23	4516.28	0.15
Reach-1	744	500yr	1250.00	97.33	106.16	100.33	106.25	0.000444	2.55	1012.94	5233.24	0.16
Reach-1	662	2yr	151.00	97.70	102.25	98.35	102.26	0.000057	0.62	244.44	58.34	0.05
Reach-1	662	5yr	299.00	97.70	103.36	98.73	103.38	0.000109	0.96	310.93	141.26	0.08

HEC-RAS Plan: Existing River: Mill Creek Trib Reach: Reach-1 (Continued)

Reach	River Sta	Profile	Q Total	Min Ch El	W.S. Elev	Crit W.S.	E.G. Elev	E.G. Slope	Vel Chnl	Flow Area	Top Width	Froude # Chl
			(cfs)	(ft)	(ft)	(ft)	(ft)	(ft/ft)	(ft/s)	(sq ft)	(ft)	
Reach-1	662	10yr	416.00	97.70	104.05	98.98	104.07	0.000144	1.18	353.87	1306.28	0.09
Reach-1	662	25yr	579.00	97.70	104.82	99.30	104.85	0.000181	1.43	415.50	2668.55	0.10
Reach-1	662	50yr	723.00	97.70	105.30	99.55	105.34	0.000220	1.66	457.07	3584.87	0.11
Reach-1	662	100yr	882.00	97.70	105.60	99.81	105.66	0.000280	1.93	508.12	3963.21	0.13
Reach-1	662	200yr	1030.00	97.70	105.82	100.04	105.89	0.000341	2.17	548.54	4328.64	0.14
Reach-1	662	500yr	1250.00	97.70	106.12	100.35	106.21	0.000428	2.50	671.86	5202.95	0.16
Reach-1	643		Bridge									
Reach-1	624	2yr	151.00	98.07	102.25	98.75	102.25	0.000086	0.72	209.42	54.18	0.06
Reach-1	624	5yr	299.00	98.07	103.35	99.15	103.37	0.000155	1.11	270.35	218.27	0.09
Reach-1	624	10yr	416.00	98.07	104.02	99.41	104.05	0.000201	1.35	309.31	1241.58	0.10
Reach-1	624	25yr	579.00	98.07	104.79	99.74	104.83	0.000249	1.63	361.06	2775.59	0.12
Reach-1	624	50yr	723.00	98.07	105.25	100.00	105.31	0.000302	1.89	398.25	3535.31	0.13
Reach-1	624	100yr	882.00	98.07	105.54	100.28	105.62	0.000385	2.20	434.39	3961.82	0.15
Reach-1	624	200yr	1030.00	98.07	105.75	100.52	105.85	0.000471	2.48	473.86	4419.43	0.17
Reach-1	624	500yr	1250.00	98.07	106.00	100.85	106.13	0.000597	2.86	638.26	5135.84	0.19
Reach-1	513	2yr	151.00	99.75	102.18	100.58	102.22	0.000924	1.68	90.07	39.71	0.20
Reach-1	513	5yr	299.00	99.75	103.23	101.06	103.31	0.001224	2.22	134.72	95.15	0.23
Reach-1	513	10yr	416.00	99.75	103.89	101.37	103.98	0.001452	2.46	169.35	1106.96	0.26
Reach-1	513	25yr	579.00	99.75	104.66	101.76	104.76	0.001563	2.58	272.72	2977.60	0.27
Reach-1	513	50yr	723.00	99.75	105.16	102.08	105.24	0.001193	2.44	605.84	3886.61	0.24
Reach-1	513	100yr	882.00	99.75	105.48	102.40	105.55	0.000982	2.36	1019.09	4479.70	0.22
Reach-1	513	200yr	1030.00	99.75	105.70	102.68	105.76	0.000916	2.37	1400.70	5124.95	0.21
Reach-1	513	500yr	1250.00	99.75	105.97	103.17	106.01	0.000775	2.28	2098.51	5944.05	0.20
Reach-1	309	2yr	151.00	99.60	101.88	100.65	101.95	0.002002	2.17	69.74	38.66	0.28
Reach-1	309	5yr	299.00	99.60	102.88	101.21	102.99	0.002001	2.67	111.91	45.03	0.30
Reach-1	309	10yr	416.00	99.60	103.50	101.56	103.63	0.002002	2.95	140.80	159.59	0.31
Reach-1	309	25yr	579.00	99.60	104.23	102.00	104.39	0.002003	3.26	177.66	2207.92	0.31
Reach-1	309	50yr	723.00	99.60	104.74	102.33	104.92	0.002002	3.46	273.60	3206.89	0.32
Reach-1	309	100yr	882.00	99.60	105.08	102.65	105.26	0.002004	3.59	467.83	3782.29	0.32
Reach-1	309	200yr	1030.00	99.60	105.30	102.94	105.48	0.002004	3.68	625.55	4109.84	0.32
Reach-1	309	500yr	1250.00	99.60	105.58	103.32	105.76	0.002004	3.85	875.95	4803.78	0.33

REVISED CONDITIONS RUN

HEC-RAS Plan: Revised River: Mill Creek Trib Reach: Reach-1

HEC-RAS F	lan: Revised	River: Mill Cree	ek Trib Reach	n: Reach-1								
Reach	River Sta	Profile	Q Total	Min Ch El	W.S. Elev	Crit W.S.	E.G. Elev	E.G. Slope	Vel Chnl	Flow Area	Top Width	Froude # Chl
			(cfs)	(ft)	(ft)	(ft)	(ft)	(ft/ft)	(ft/s)	(sq ft)	(ft)	
Reach-1	2286	2yr	89.50	100.70	102.72	101.54	102.76	0.001524	1.56	57.42	42.75	0.24
Reach-1	2286	5yr	180.00	100.70	103.83	101.99	103.87	0.000900	1.65	109.36	514.45	0.20
Reach-1	2286	10yr	253.00	100.70	104.53	102.33	104.58	0.000755	1.73	146.23	2068.19	0.19
Reach-1	2286	25yr	355.00	100.70	105.31	102.65	105.36	0.000697	1.86	190.86	3138.35	0.18
Reach-1	2286	50yr	446.00	100.70	105.82	102.89	105.88	0.000671	1.99	274.27	3854.10	0.18
Reach-1	2286	100yr	546.00	100.70	106.20	103.12	106.26	0.000628	2.05	497.50	4605.55	0.18
Reach-1	2286	200yr	640.00	100.70	106.47	103.32	106.52	0.000590	2.08	731.27	5039.40	0.18
Reach-1	2286	500yr	784.00	100.70	106.73	103.59	106.75	0.000298	1.54	1799.82	5544.88	0.13
Reach-1	1444	2yr	89.50	100.07	102.39	100.55	102.40	0.000190	0.72	123.61	60.70	0.09
Reach-1	1444	5yr	180.00	100.07	103.53	100.83	103.55	0.000202	0.90	199.53	180.87	0.10
Reach-1	1444	10yr	253.00	100.07	104.24	101.02	104.26	0.000217	0.99	255.84	1274.84	0.10
Reach-1	1444	25yr	355.00	100.07	105.03	101.25	105.05	0.000221	1.07	331.61	2732.05	0.10
Reach-1	1444	50yr	446.00	100.07	105.54	101.44	105.56	0.000234	1.16	397.50	3360.74	0.11
Reach-1	1444	100yr	546.00	100.07	105.90	101.63	105.93	0.000258	1.26	546.49	4238.29	0.12
Reach-1	1444	200yr	640.00	100.07	106.17	101.80	106.19	0.000267	1.33	761.86	5103.74	0.12
Reach-1	1444	500yr	784.00	100.07	106.48	102.05	106.51	0.000271	1.41	1157.74	5905.04	0.12
Reach-1	1016	2yr	89.50	99.75	102.28	100.36	102.29	0.000323	0.95	93.82	44.59	0.12
Reach-1	1016	5yr	180.00	99.75	103.41	100.70	103.43	0.000350	1.18	152.14	146.38	0.13
Reach-1	1016	10yr	253.00	99.75	104.11	100.95	104.14	0.000349	1.31	192.52	959.39	0.13
Reach-1	1016	25yr	355.00	99.75	104.89	101.24	104.93	0.000360	1.47	241.22	2619.86	0.13
Reach-1	1016	50yr	446.00	99.75	105.39	101.48	105.43	0.000388	1.63	274.48	3015.50	0.14
Reach-1	1016	100yr	546.00	99.75	105.73	101.73	105.78	0.000442	1.83	325.38	3673.60	0.15
Reach-1	1016	200yr	640.00	99.75	105.98	101.94	106.04	0.000488	2.00	446.62	4618.15	0.16
Reach-1	1016	500yr	784.00	99.75	106.28	102.30	106.35	0.000519	2.15	776.08	5571.32	0.17
D 1.4	744	0	454.00	07.00	100.05	00.07	100.00	0.000005	0.00	004.05	10.74	0.00
Reach-1	744	2yr	151.00	97.33	102.25	98.07	102.26	0.000065	0.68	221.05	48.71	0.06
Reach-1	744	5yr	299.00	97.33	103.37	98.50	103.38	0.000130	1.08	276.15	114.57	0.08
Reach-1	744	10yr	416.00	97.33	104.05	98.79	104.08	0.000180	1.33	323.88	1243.17	0.10 0.11
Reach-1	744	25yr	579.00	97.33	104.82	99.14	104.85	0.000228	1.61	443.34	2841.86	
Reach-1	744	50yr	723.00	97.33	105.30	99.43	105.34	0.000264	1.82	585.22	3585.36	0.12
Reach-1	744	100yr	882.00	97.33	105.62	99.73	105.68	0.000319	2.06	692.72	4186.29	0.13
Reach-1	744	200yr	1030.00	97.33	105.85	99.98	105.92	0.000376	2.28	782.89	4520.22	0.15
Reach-1	744	500yr	1250.00	97.33	106.12	100.33	106.21	0.000457	2.58	979.73	5167.15	0.16
Danah 4	000	0	454.00	07.70	400.05	00.05	400.00	0.000057	0.00	044.00	50.04	0.05
Reach-1	662	2yr	151.00	97.70	102.25	98.35	102.26	0.000057	0.62	244.30	58.34	0.05
Reach-1	662	5yr	299.00	97.70	103.36	98.73	103.37	0.000109	0.96	310.61	141.09	0.08

HEC-RAS Plan: Revised River: Mill Creek Trib Reach: Reach-1 (Continued)

Reach	River Sta	Profile	Q Total	Min Ch El	W.S. Elev	Crit W.S.	E.G. Elev	E.G. Slope	Vel Chnl	Flow Area	Top Width	Froude # Chl
			(cfs)	(ft)	(ft)	(ft)	(ft)	(ft/ft)	(ft/s)	(sq ft)	(ft)	
Reach-1	662	10yr	416.00	97.70	104.04	98.98	104.06	0.000144	1.18	353.40	1275.96	0.09
Reach-1	662	25yr	579.00	97.70	104.80	99.30	104.83	0.000183	1.44	415.26	2650.63	0.10
Reach-1	662	50yr	723.00	97.70	105.28	99.55	105.32	0.000222	1.66	464.87	3563.16	0.11
Reach-1	662	100yr	882.00	97.70	105.60	99.81	105.65	0.000280	1.92	515.89	3961.50	0.13
Reach-1	662	200yr	1030.00	97.70	105.82	100.04	105.89	0.000340	2.17	560.25	4332.05	0.14
Reach-1	662	500yr	1250.00	97.70	106.08	100.35	106.17	0.000435	2.51	667.11	5101.32	0.16
Reach-1	643		Bridge									
Reach-1	624	2yr	151.00	98.07	102.25	98.75	102.25	0.000086	0.72	209.42	54.18	0.06
Reach-1	624	5yr	299.00	98.07	103.35	99.15	103.37	0.000155	1.11	270.35	218.27	0.09
Reach-1	624	10yr	416.00	98.07	104.02	99.41	104.05	0.000201	1.35	309.31	1241.58	0.10
Reach-1	624	25yr	579.00	98.07	104.79	99.74	104.83	0.000249	1.63	361.06	2775.59	0.12
Reach-1	624	50yr	723.00	98.07	105.25	100.00	105.31	0.000302	1.89	398.93	3535.26	0.13
Reach-1	624	100yr	882.00	98.07	105.54	100.28	105.62	0.000386	2.20	437.60	3961.80	0.15
Reach-1	624	200yr	1030.00	98.07	105.75	100.52	105.85	0.000471	2.48	479.81	4419.43	0.17
Reach-1	624	500yr	1250.00	98.07	106.00	100.85	106.13	0.000597	2.86	638.26	5135.84	0.19
Reach-1	513	2yr	151.00	99.75	102.18	100.58	102.22	0.000924	1.68	90.07	39.71	0.20
Reach-1	513	5yr	299.00	99.75	103.23	101.06	103.31	0.001224	2.22	134.72	95.15	0.23
Reach-1	513	10yr	416.00	99.75	103.89	101.37	103.98	0.001452	2.46	169.35	1106.96	0.26
Reach-1	513	25yr	579.00	99.75	104.66	101.76	104.76	0.001563	2.58	272.72	2977.60	0.27
Reach-1	513	50yr	723.00	99.75	105.16	102.08	105.24	0.001193	2.44	605.84	3886.61	0.24
Reach-1	513	100yr	882.00	99.75	105.48	102.40	105.55	0.000982	2.36	1019.09	4479.70	0.22
Reach-1	513	200yr	1030.00	99.75	105.70	102.68	105.76	0.000916	2.37	1400.70	5124.95	0.21
Reach-1	513	500yr	1250.00	99.75	105.97	103.17	106.01	0.000775	2.28	2098.51	5944.05	0.20
Reach-1	309	2yr	151.00	99.60	101.88	100.65	101.95	0.002002	2.17	69.74	38.66	0.28
Reach-1	309	5yr	299.00	99.60	102.88	101.21	102.99	0.002001	2.67	111.91	45.03	0.30
Reach-1	309	10yr	416.00	99.60	103.50	101.56	103.63	0.002002	2.95	140.80	159.59	0.31
Reach-1	309	25yr	579.00	99.60	104.23	102.00	104.39	0.002003	3.26	177.66	2207.92	0.31
Reach-1	309	50yr	723.00	99.60	104.74	102.33	104.92	0.002002	3.46	273.60	3206.89	0.32
Reach-1	309	100yr	882.00	99.60	105.08	102.65	105.26	0.002004	3.59	467.83	3782.29	0.32
Reach-1	309	200yr	1030.00	99.60	105.30	102.94	105.48	0.002004	3.68	625.55	4109.84	0.32
Reach-1	309	500yr	1250.00	99.60	105.58	103.32	105.76	0.002004	3.85	875.95	4803.78	0.33

APPENDIX F CONTRACTION SCOUR ESTIMATE

Live-Bed Contraction-Scour Estimate

(occurs in the channel region)

(Option to fill in/modify gray shaded cells. Other cells are selected/calculated automatically.)

Bridge Number: County:

Physiographic Region:

N/A Stream:

Mill Creek Tributary County Dirt Road

Multiple Bridge?

Relief Bridge?

Swampy, Poorly

Defined Channel?

Date of Analysis: 1/5/22

Bridge Length:

100 **ft**

Drainage Area:

4.12 sq mi

Latitude: Longitude: 33 34 36 DMS 81 30 59 DMS

Coastal Plain

Drainage Area Check -- Original Curve (Benedict and others, 2016; Benedict and Caldwell, 2009): Drainage Area Check -- Modified Curve (Benedict and others, 2016; Benedict and Caldwell, 2012):

No

No

No

DA OUTSIDE RANGE (Below)
DA OUTSIDE RANGE (Below)

Comparison of Geometric-Contraction Ratios [m]

m from model:

m from road plans:

m from topographic map:

m from FEMA/Other map:

USE m: (from "Site Info" Sheet)

m range check -- Original Curve (Benedict and Caldwell, 2009) (m <=0.82): m range check -- Modified Curve (Benedict and Caldwell, 2012) (m <=0.90):

m Value	Quality of Source Data
0.22	Fair
No Data	No Data
0.50	Not Usable
No Data	No Data
0.22	

OK	
OK	

**NOTE: The "USE m" value is automatically pulled from the Site Info Sheet.

Guidance:

Original Live-Bed Contraction-Scour Curve:

(Benedict and others, 2016; Benedict and Caldwell, 2009)

NOTE: Only the field envelope curve for live-bed contraction scour is used in the spreadsheet template. The user may refer to Benedict and others (2016) for application of the dimensionless envelope curve, if deemed appropriate.

imite.

- 1) For Piedmont and Coastal Plain sites the maximum m =0.82.
- 2) Limited clear-water scour data suggests that it may be appropriate to extend the live-bed curve beyond a value of 0.82; however caution and judgment must be used.
- 3) Drainage area should fall within range of the measured data and caution should be used as drainage area approaches limits of data.
- 4) Because of uncertainty associated with the live-bed contraction-scour data, caution and judgment must be used in the final estimate of live-bed contraction scour.

Modified Live-Bed Contraction-Scour Curve:

(Benedict and others, 2016; Benedict and Caldwell, 2012)

l imite:

- 1) For Piedmont and Coastal Plain sites the maximum m =0.9.
- 2) Drainage area should be 200 square miles or less.
- 3) Because of uncertainty associated with the live-bed contraction-scour data, caution and judgment must be used in the final estimate of live-bed contraction scour.

LB Contraction Scour Page 1 of 2

Live-Bed Contraction-Scour Depth from Envelope Curves (NOTE: Only the Field Envelope Curves are Used) **Scour Depth** Original Field Envelope Curve for Live-Bed Contraction-Scour Curve (Benedict and others, 2016; Benedict and Caldwell, 2009): Live-bed contraction-scour depth: 1.5 Modified Field Envelope Curve for Live-Bed Contraction-Scour Curve (Benedict and others, 2016; Benedict and Caldwell, 2012): Live-bed contraction-scour depth: 8.0 **Final Selected Live-Bed Contraction-Scour Depth:** Final live-bed contraction-scour curve selection: **Automatic Selection** Final selected live-bed contraction-scour depth: 8.0 Relative Increase in Theoretical Live-Bed Contraction Scour from the 100- to 500-Year Flows (Benedict and others, 2016): 500-yr flow coefficient: 1.32 Live-bed contraction-scour by 500-year flow coefficient: **Guidance:** Original and Modified Live-Bed Contraction-Scour Curve (Benedict and others, 2016; Benedict and Caldwell, 2012; Benedict and Caldwell, 2009) NOTE: Only the field envelope curve for live-bed contraction scour is used in the spreadsheet template. The user may refer to Benedict and others (2016) for application of the dimensionless envelope curve, if deemed appropriate. 1) If drainage area is 200 square miles or less, then use the live-bed contraction-scour estimate based on the modified envelope curve (Benedict and Caldwell, 2012). Otherwise, use the estimate based on the original envelope curve (Benedict and others, 2016; Benedict and Caldwell, 2009). 2) If site is a relief bridge or is swampy with a poorly defined channel, it will be assumed that live-bed contraction scour will not occur and the scour depths in the above cells will be set to "N/A." Relative Increase in Theoretical Live-Bed Contraction-Scour from the 100- to 500-Year Flows (Benedict and others, 2016) 1) The 500-year flow adjustment coefficient (K_{500}) is used to calculate the relative abutment scour increase from 100- to 500-year flows. 2) The K₅₀₀ is a helpful tool for gaining perspective on the relative increase of theoretical scour associated with the 100- to 500-year live-bed contraction-scour depth. However, the adjusted envelope curve values should not be considered a definitive estimate of the scour associated with the 500-year flow. **Comments:** These and other limitations should be kept in mind when using the envelope curves to assess scour potential. The envelope curves are empirical methods that are based on limited field samples; it is possible that scour could exceed the envelope curves; therefore, application of a safety factor may be prudent. Application of the envelope curves is constrained to the range of data and site characteristics used to develop the envelope curves. The uncertainty associated with the envelope curves increases near the limits of the data range. The live-bed scour data have the largest uncertainty. The envelope curves do not account for unusual site conditions such as: debris; channel bank failures; pressure flow; unusual flow patterns created by unique site conditions; unusual pier geometries; and washout of 2 approach road embankments. The field data generally represent scour associated with flows approaching the 100-year flow magnitude but should not be considered a definitive estimate of the scour depth associated with the 100-year flow. 3 Similarly, the 500-year flow adjustment coefficients can be used to provide perspective on the relative increase in theoretical scour associated with the 100- to 500-year flow condition, but should not be considered a definitive estimate of the scour depth associated with the 500-year flow. Subsurface soils can impede or promote scour. Therefore, assessing the potential effect of subsurface soils on scour is important.

LB Contraction Scour Page 2 of 2

APPENDIX G NO-RISE / NO-IMPACT CERTIFICATIONS

NO-RISE CERTIFICATION

This document is to certify that I am duly qualified engineer licensed to practice in the State of South Carolina. It is to further certify that the attached technical data supports the fact that the proposed Richland County Conservation Commission Bridge Replacement at Latitude: 33.83296 Longitude: -80.88602 will not increase the existing base flood elevations on Mill Creek Tributary at unpublished cross-sections in the area of the proposed development.

	Provided Across Seal Below
	(Signature)
Jan. 5, 2022	Hydraulic Engineer
(Date)	(Title)

Seal:



Structure No-Impact Certification


This is to certify that I am a duly qualified engineer licensed to practice in the State of South Carolina. This further certifies that no structures* are located in the areas that would be affected by base flood elevation increases for Mill Creek Tributary in Richland County, South Carolina, associated with the replacement of an existing bridge located at <u>Latitude: 33.83296 Longitude: -80.88602</u> near Hopkins, SC.

*A structure, as defined by FEMA 44 CFR 59.1, is a walled and roofed building, including a gas or liquid storage tank that is principally above ground, as well as a manufactured home. Structure, for insurance purposes, means:

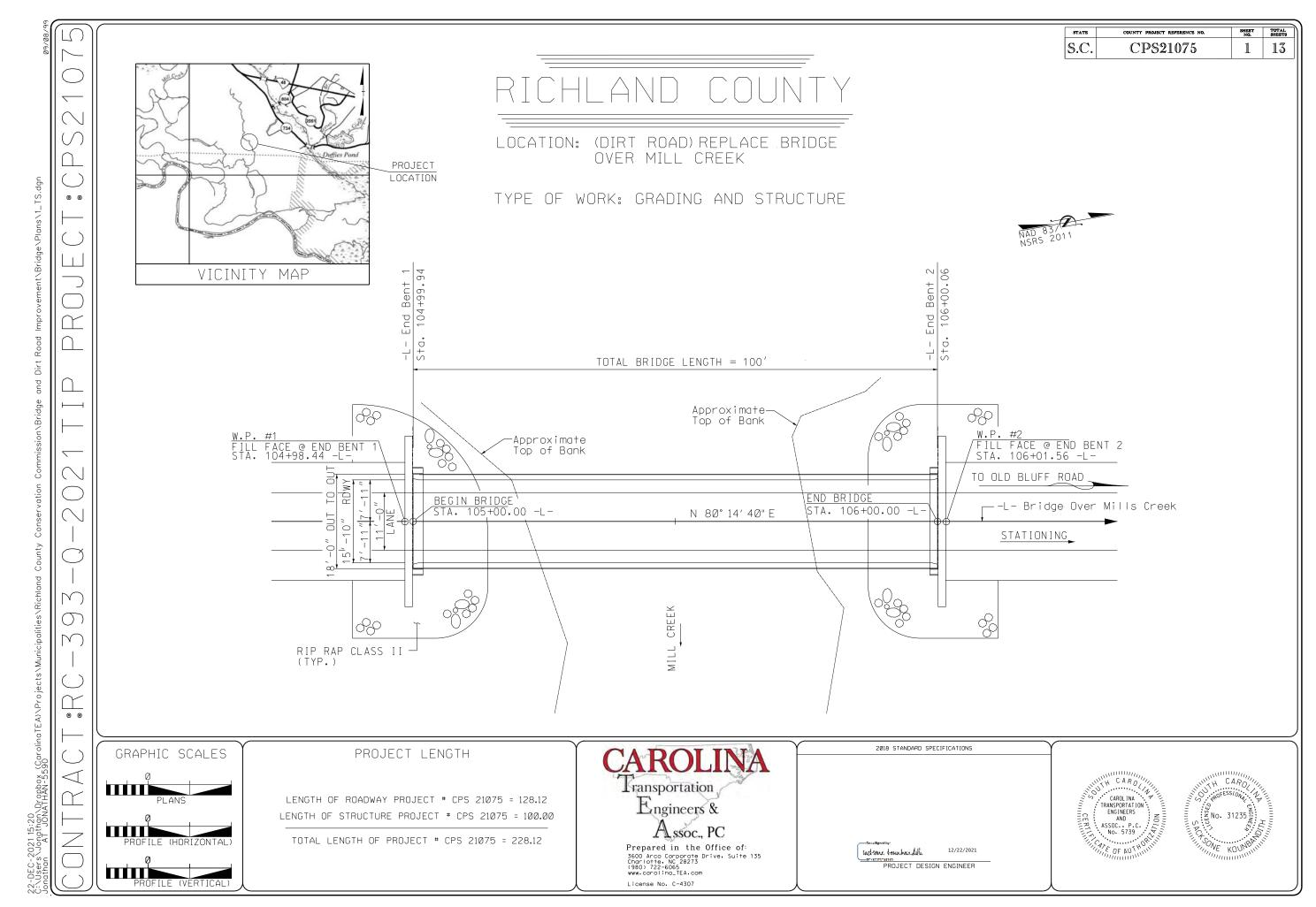
- (1) A building with two or more outside rigid walls and a fully secured roof that is affixed to a permanent site;
- (2) A manufactured home ("a manufactured home," also known as a mobile home, is a structure: built on a permanent chassis, transported to its site in one or more sections, and affixed to a permanent foundation); or
- (3) A travel trailer without wheels, built on a chassis and affixed to a permanent foundation, that is regulated under the community's floodplain management and building ordinances or laws.

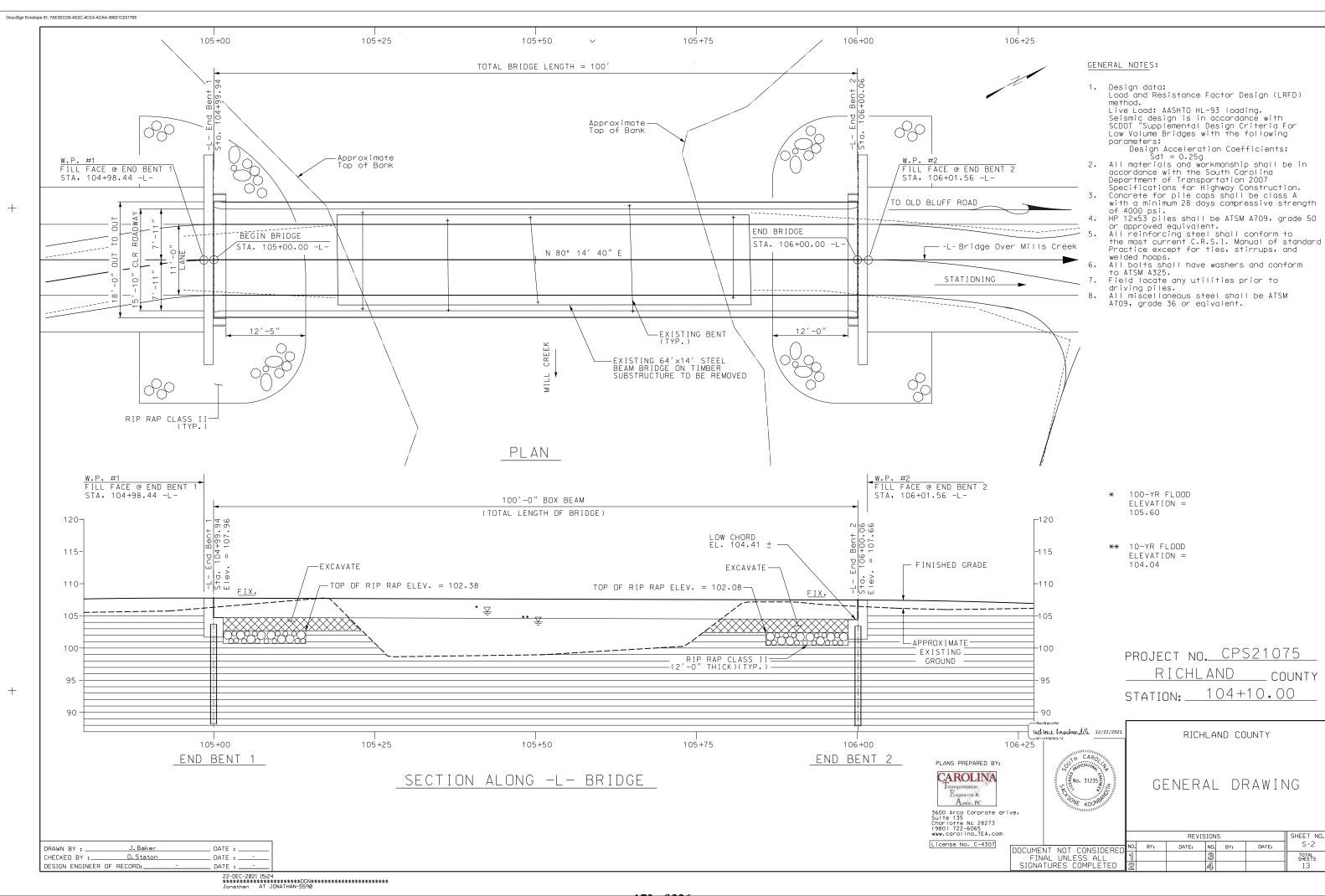
	Provided Across Seal Below
	(Signature)
Jan. 5, 2022	Hydraulic Engineer
(Date)	(Title)

Seal:



APPENDIX H STRUCTURE DESIGN DRAWINGS





DocuSign Envelope ID: 7AE3ECD0-AE2C-4CC4-ACAA-36621C23176E

+

GENERAL NOTES

FOR OTHER DESIGN DATA AND GENERAL AND STANDARD NOTES, SEE SHEET 2 AND 13.

FOR EROSION CONTROL MEASURES, SEE ROADWAY PLANS.

FOR SUBMITAL OF WORKING DRAWINGS, SEE SPECIAL PROVISIONS.

FOR FALSEWORK AND FORMWORK, SEE SPECIAL PROVISIONS.

FOR CRANE SAFETY, SEE SPECIAL PROVISIONS.

FOR GROUT FOR STRUCURES, SEE SPECIAL PROVISIONS.

FOUNDATION NOTES

STANDARD SPECIFICATIONS REFERENCED BELOW ARE USDOT FHA STANDARD SPECIFICATIONS FP-14.

FOR PILES, SEE SECTION 711 OF THE STANDARD SPECIFICATIONS.

PILES AT END BENT NO. 1 AND END BENT NO. 2 ARE DESIGNED FOR A FACTORED DRIVING RESISTANCE OF 79 TONS PER PILE.

DRIVE PILES AT END BENT NO. 1 AND END BENT NO. 2 TO A REQUIRED DRIVING RESISTANCE OF 122 TONS PER PILE.

STEEL H-PILE POINTS ARE REQUIRED FOR STEEL H-PILES AT END BENT NO. 1. AND END BENT NO. 2 FOR STEEL PILE POINTS, SEE SECTION 771 OF THE STANDARD SPECIFICATIONS.

IT HAS BEEN ESTIMATED THAT A HAMMER WITH AN EQUIVALENT RATED ENERGY IN THE RANGE OF 30 TO 50 FT-KIPS PER BLOW WILL BE REQUIRED TO DRIVE PILES AT END BENT NO. 1 AND END BENT NO. 2. THIS ESTIMATED ENERGY DOES NOT RELEASE THE CONTRACTOR FROM PROVIDING DRIVING EQUIPMENT IN ACCORDANCE WITH SECTION 711 OF THE STANDARD SPECIFICATIONS.

TESTING THE FIRST PRODUCTION PILE ON EITHER END BENT 1 OR END BENT 2 WITH THE PDA DURING DRIVING, RESTRIKING, OR REDRIVING IS REQUIRED. FOR PDA TESTING, SEE SECTION 711 OF THE STANDARD SPECIFICATIONS.

DRIVE PILES OF END BENTS 1 AND 2 TO A FINAL EMBEDMENT OF NO LESS THAN 15 FEET BELOW BOTTOM OF PILE CAP.

					TOT	AL BILL	OF MA	TERIAL				
	PRES CON	X 3'-3" TRESSED NCRETE BEAMS	ELASTOMERIC BEARINGS	CONCRETE PARAPET		12 X 53 EEL PILES	CLASS A CONCRETE	REINFORCING STEEL	RIP RAP (CLASS II)	PILE DRIVING EQUIPMENT SETUP FOR HP 12×53 STEEL PILES	PILE POINTS	PDA
	NO.	LIN. FT.	EACH	LIN. FT.	NO.	LIN. FT	CU. YARDS	LBS.	TON	EACH	EACH	
SUPERSTRUCTURE	6	600		200								
END BENT 1			6		4	280	12.6	2298	14	4	4	1
END BENT 2			6		4	280	12.6	2298	17	4	4	
TOTAL	6	600	12	200	8	560	25.2	4596	31	8	8	1

PROJECT NO. CPS21075

RICHLAND COUNTY

STATION: 104+10.00

PLANS PREPARED BY:

CAROLINA
Transportation
Entire 13
3600 Arco Corprate drive.
Suite 135
Charlotte Nc 28273
(980) 722-6065
www.carolina_TEA.com
License No. C-4307

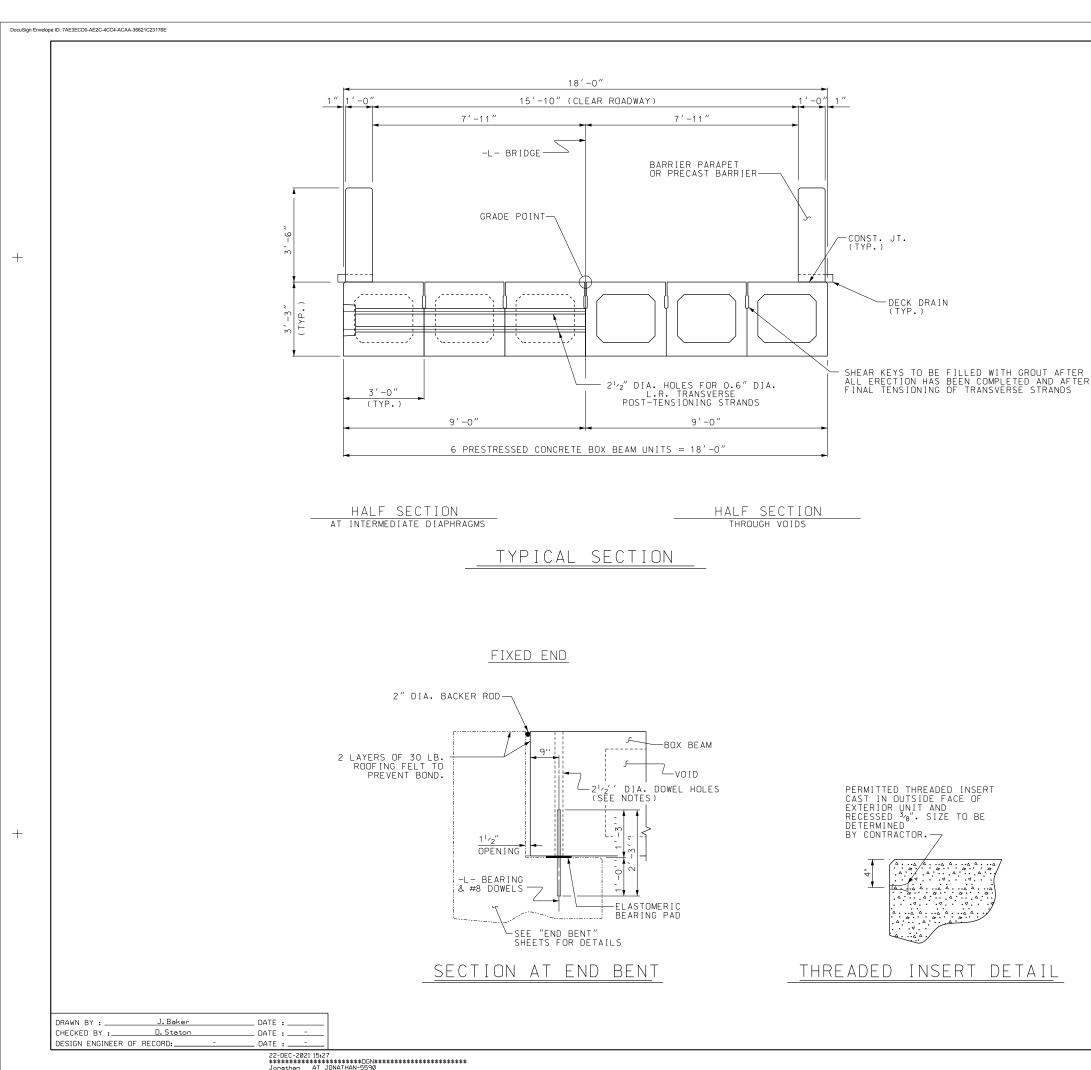
RICHLAND COUNTY

GENERAL NOTES

S-3

TOTAL SHEETS 13

DOCUMENT NOT CONSIDERED NO. BY: DATE: NO. BY: DATE: FINAL UNLESS ALL SIGNATURES COMPLETED 2 4



NOTES

ALL PRESTRESSING STRANDS SHALL BE 7-WIRE LOW RELAXATION GRADE 270 STRANDS AND SHALL CONFORM TO AASHTO M203 EXCEPT FOR SAMPLING REQUIREMENTS WHICH SHALL BE IN ACCORDANCE WITH THE STANDARD SPECIFICATIONS.

ALL REINFORCING STEEL CAST WITH THE BOX BEAM SECTIONS SHALL BE GRADE 60 AND SHALL BE INCLUDED IN THE UNIT PRICE BID FOR PRESTRESSED CONCRETE BOX BEAMS.

FLAME CUTTING OF THE TRANSVERSE POST-TENSIONING STRAND IS NOT ALLOWED.

RECESSES FOR TRANSVERSE STRANDS SHALL BE GROUTED AFTER THE TENSIONING OF THE STRANDS.

THE $2^{1} \ensuremath{ \nu_2}^{\prime\prime} \sim \mbox{DOWEL HOLES AT FIXED ENDS OF BOX BEAM SECTIONS SHALL BE FILLED WITH NON-SHRINK GROUT.$

THE BACKER RODS SHALL CONFORM TO THE REQUIREMENTS OF TYPE M BOND BREAKER. SEE STANDARD SPECIFICATIONS.

THE TRANSFER OF LOAD FROM THE ANCHORAGES TO THE BOX BEAM UNIT SHALL BE DONE WHEN THE CONCRETE HAS REACHED A COMPRESSIVE STRENGTH OF NOT LESS THAN 6000 PSI.

PRESTRESSING STRANDS SHALL BE CUT FLUSH WITH THE BOX BEAM UNIT ENDS.

APPLY EPOXY PROTECTIVE COATING TO BOX BEAM UNIT ENDS.

VERTICAL GROOVED CONTRACTION JOINTS, 1/2'' IN DEPTH, SHALL BE TOOLED IN ALL EXPOSED FACES OF THE BARRIER RAIL. A VERTICAL CONTRACTION JOINT SHALL BE LOCATED AT EACH THIRD POINT BETWEEN BARRIER RAIL EXPANSION JOINTS. ONLY ONE CONTRACTION JOINT IS REQUIRED AT MIDPOINT OF BARRIER RAIL SEGMENTS LESS THAN 20 FEET IN LENGTH AND NO CONTRACTION JOINTS ARE REQUIRED FOR THOSE SEGMENTS LESS THAN 10 FEET IN LENGTH.

THE LOCATION OF THE VOID DRAINS MAY BE SHIFTED SLIGHTLY WHERE NECESSARY TO CLEAR PRESTRESSING STRANDS OR TRANSVERSE REINFORCING STEEL.

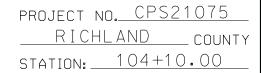
FOR GROUT FOR STRUCTURES. SEE SPECIAL PROVISIONS.

THE PERMITTED THREADED INSERTS ARE DETAILED AS AN OPTION FOR THE CONTRACTOR TO ATTACH FALSEWORK AND FORMWORK DURING CONSTRUCTION.

THE PERMITTED THREADED INSERTS IN THE EXTERIOR UNITS SHALL BE SIZED BY THE CONTRACTOR, SPACED AT 4'-0" CENTERS AND GALVANIZED. STAINLESS STEEL THREADED INSERTS MAY BE USED AS AN ALTERNATE.

THE PERMITTED THREADED INSERTS SHALL BE GROUTED BY THE CONTRACTOR IMMEDIATELY FOLLOWING REMOVAL OF THE FALSEWORK.

THE COST OF THE PERMITTED THREADED INSERTS SHALL BE INCLUDED IN THE PRICE BID FOR THE PRECAST UNITS.



sact-same townbarn dille 12/22/2021 3600 Arco Corprate drive. Suite 135 Charlotte Nc 28273 (980) 722-6065 www.carolina_TEA.com

PLANS PREPARED BY:

CAROLINA

Assoc PC

License No. C-4307

RICHLAND COUNTY

STANDARD

 $3'-0'' \times 3'-3''$ PRESTRESSED CONCRETE BOX BEAM UNIT

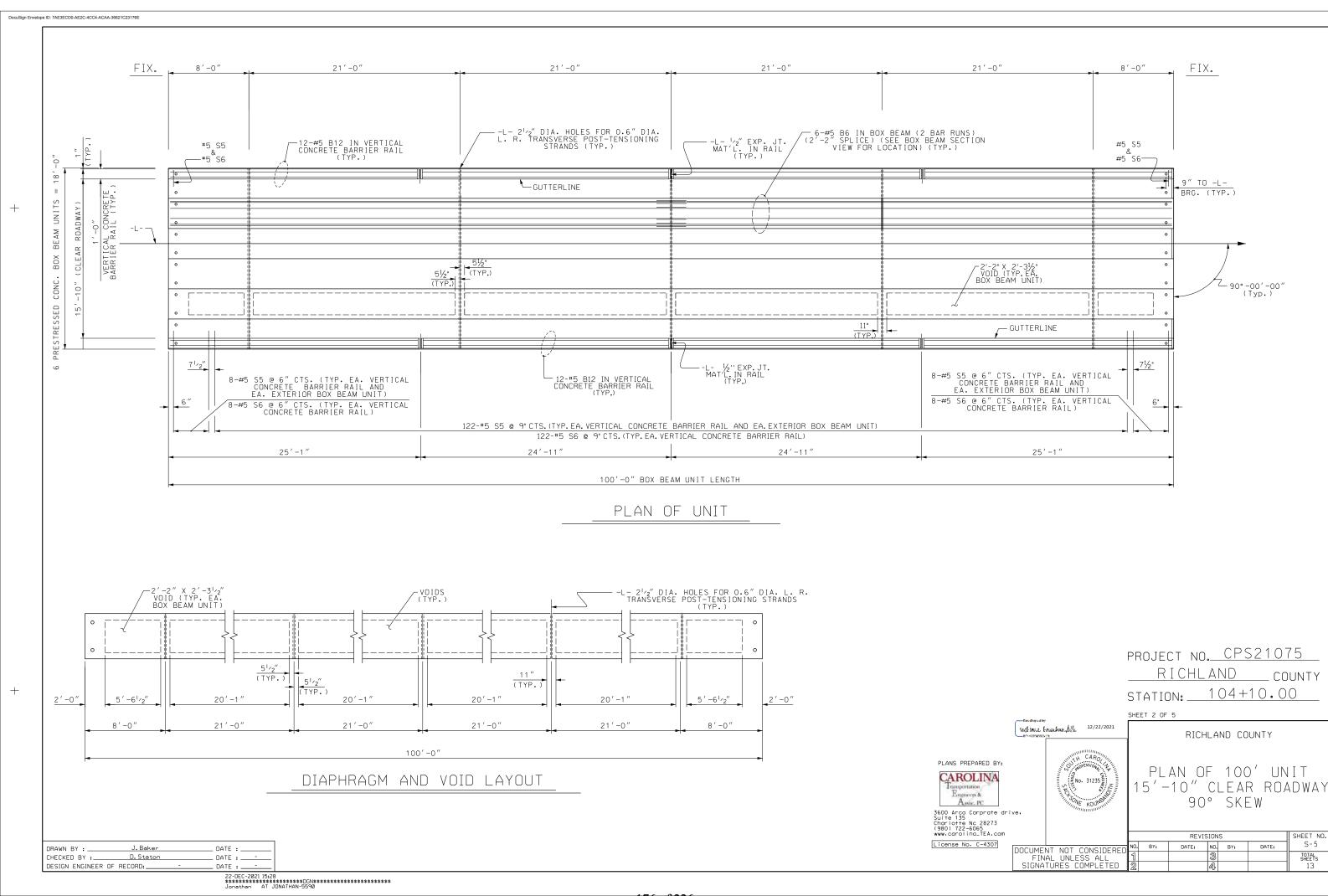
S-4

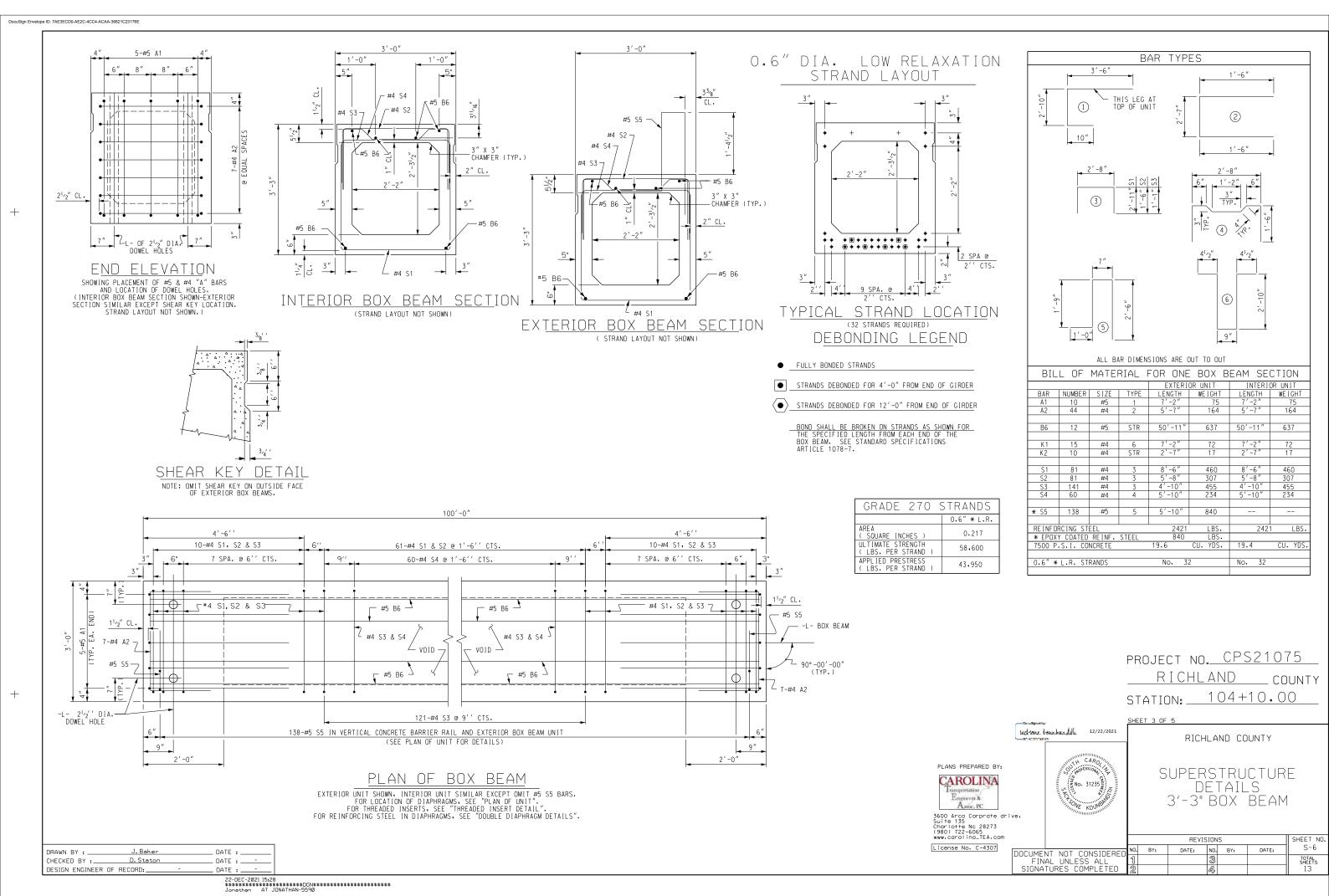
TOTAL SHEETS 13

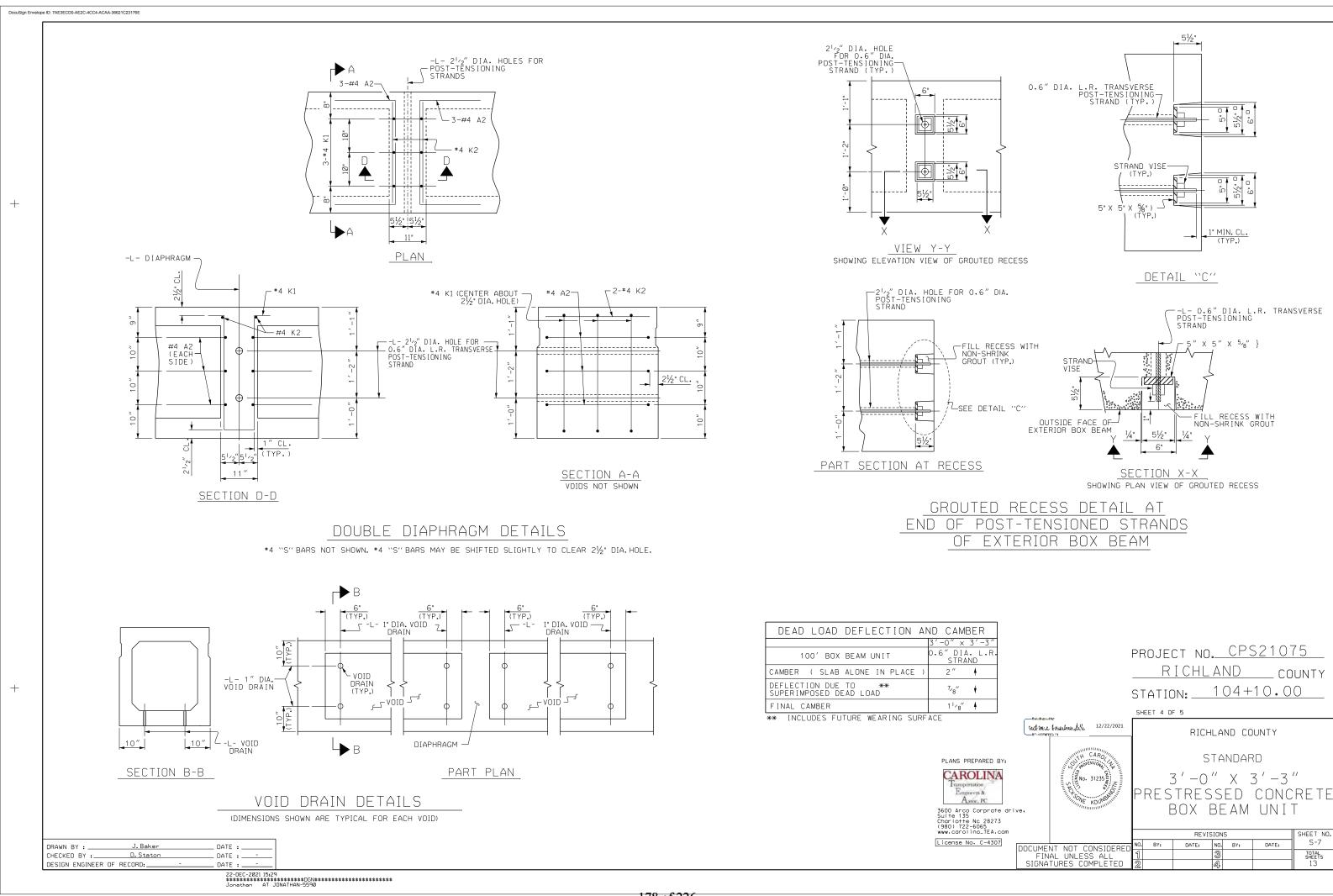
REVISIONS DATE: NO. BY: BY: DATE:

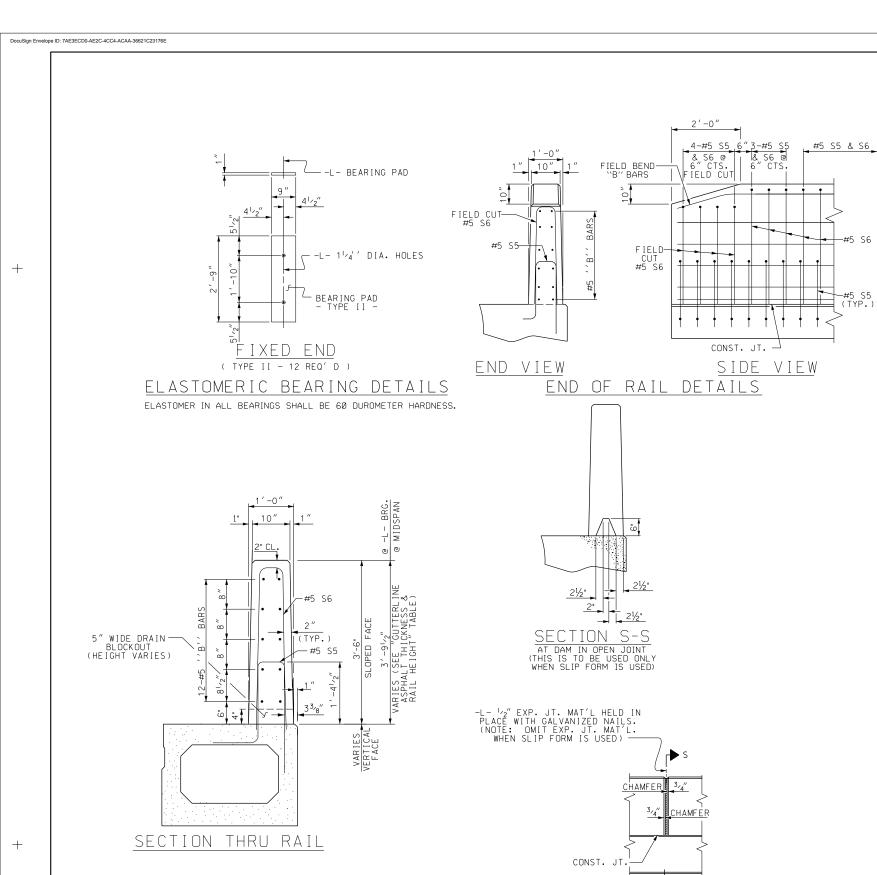
SHEET 1 OF 5

DOCUMENT NOT CONSIDERED FINAL UNLESS ALL SIGNATURES COMPLETED









ELEVATION AT EXPANSION JOINTS

VERTICAL CONCRETE BARRIER RAIL DETAILS

BOX	BEA	IU MA	nits re	EQUIRED
		NUMBER	LENGTH	TOTAL LENGTH
EXTERIOR	В.В.	2	100′-0″	200'-0"
INTERIOR	В.В.	4	100′-0″	400′-0″
TOTAL		6		600′-0″

BIL	L OF MATERIAL FOR VERTICAL CONCRE	TE E	BARF	RIER F	RAIL
BAR	BARS PER PAIR OF EXTERIOR UNITS	SIZE	TYPE	LENGTH	WEIGHT
	100' UNIT				
* B12	96	#5	STR	24'-7"	2461
* S6	276	#5	1	7'-2"	2063
* EPO>	Y COATED REINFORCING STEEL		LBS.		4524
CLASS	AA CONCRETE		CU.YDS		25.9
TOTAL	VERTICAL CONCRETE BARRIER RAIL		LN. FT		200.0
	·				





CAROLINA

Engineers &
Assoc_PC

License No. C-4307

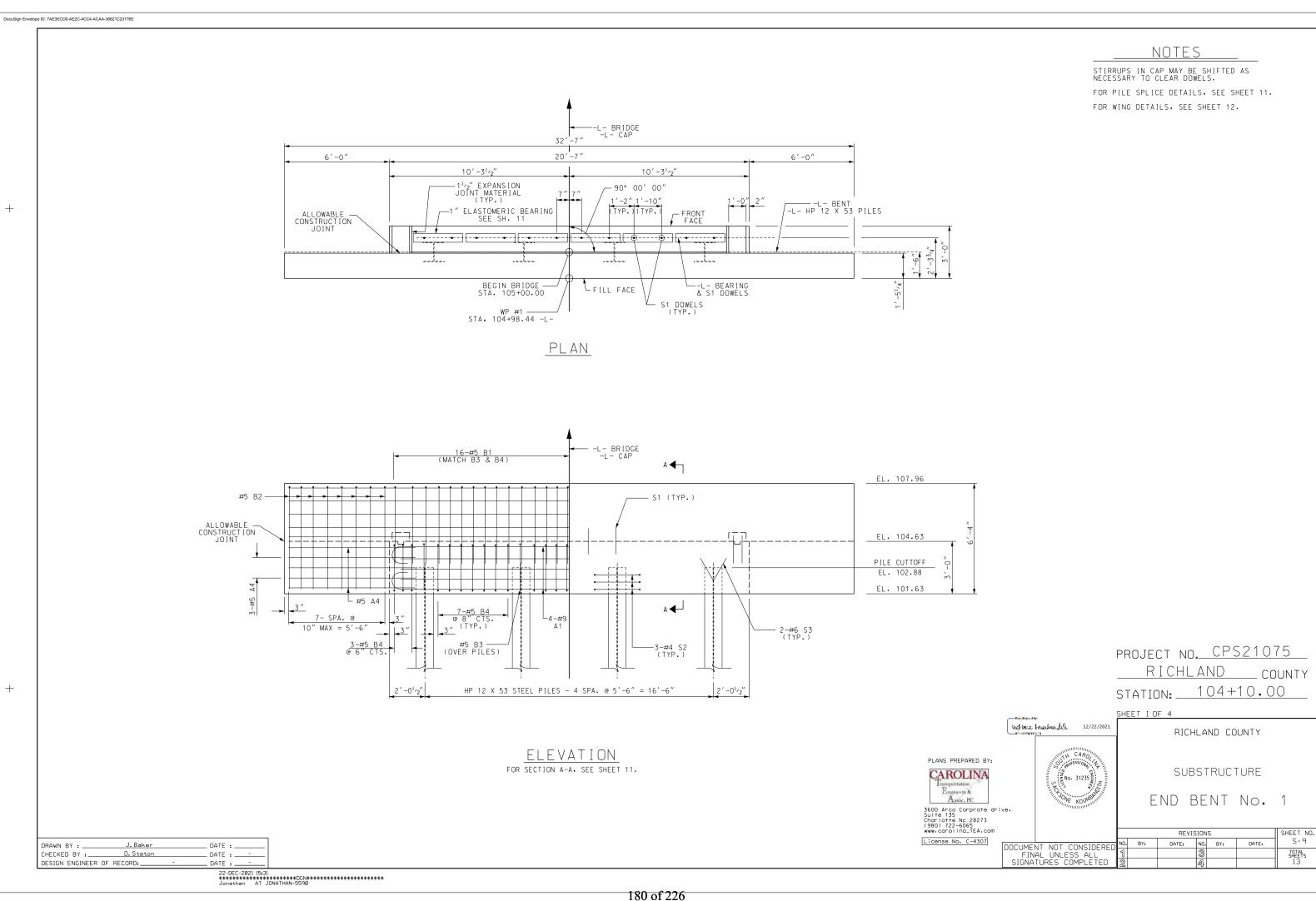
RICHLAND COUNTY

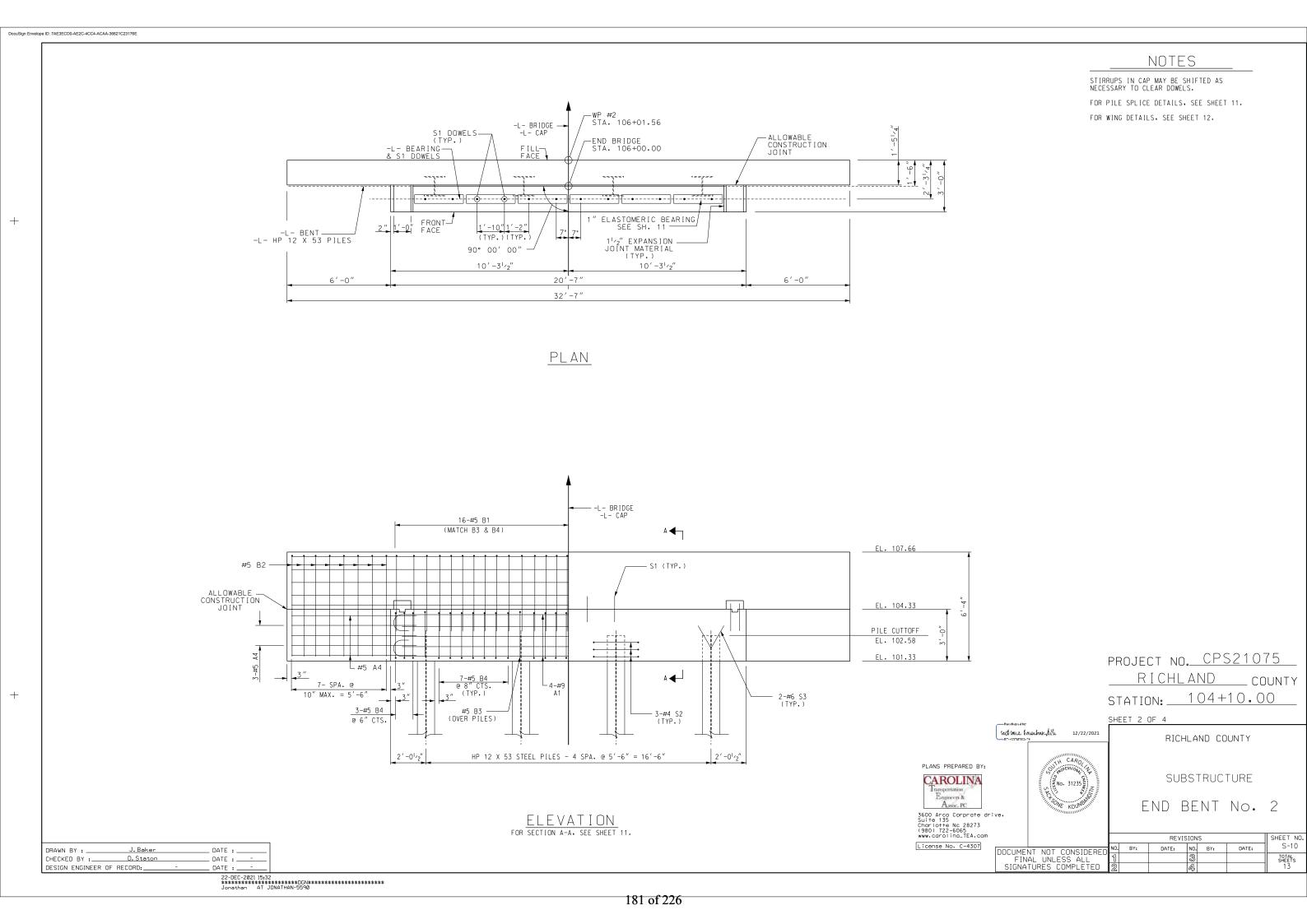
SUPERSTRUCTURE DETAILS 3'-3" BOX BEAM

SHEET NO. S-8

REVISIONS DATE: NO. BY: DATE: DOCUMENT NOT CONSIDERED FINAL UNLESS ALL SIGNATURES COMPLETED

CHECKED BY :_ D. Staton DATE : __ DESIGN ENGINEER OF RECORD: DATE :





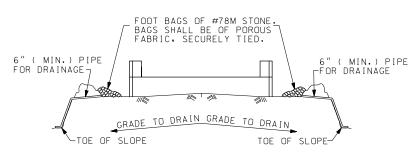
CHECKED BY :

DESIGN ENGINEER OF RECORD:

D. Stator

+

MINIMUM OF 3- ONE CUBIC

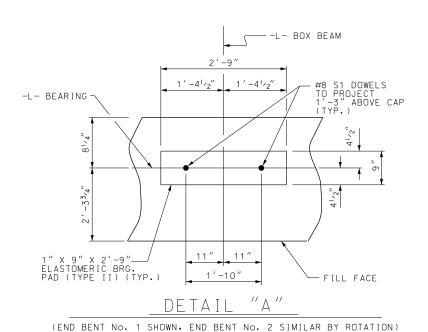


BAGGED STONE AND PIPE SHALL BE PLACED IMMEDIATELY AFTER COMPLETION OF END BENT EXCAVATION. PIPE MAY BE EITHER CONCRETE, CORRUGATED STEEL, CORRUGATED ALUMINUM ALLOY, OR CORRUGATED PLASTIC. PERFORATED PIPE WILL NOT BE ALLOWED.

BAGGED STONE SHALL REMAIN IN PLACE UNTIL THE ENGINEER DIRECTS THAT IT BE REMOVED. THE CONTRACTOR SHALL REMOVE AND DISPOSE OF SILT ACCUMULATIONS AT BAGGED STONE WHEN SO DIRECTED BY THE ENGINEER. BAGS SHALL BE REMOVED AND REPLACED WHENEVER THE ENGINEER DETERMINES THAT THEY HAVE DETERIORATED AND LOST THEIR EFFECTIVENESS.

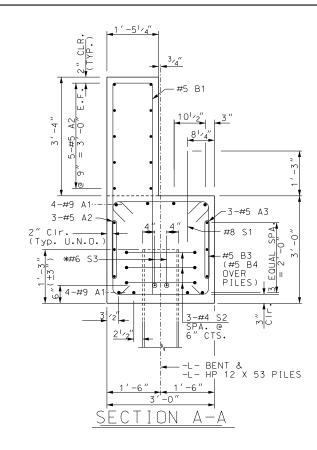
NO SEPARATE PAYMENT WILL BE MADE FOR THIS WORK AND THE ENTIRE COST OF THIS WORK SHALL BE INCLUDED IN THE UNIT CONTRACT PRICE BID FOR THE SEVERAL PAY ITEMS.

TEMPORARY DRAINAGE AT END BENT

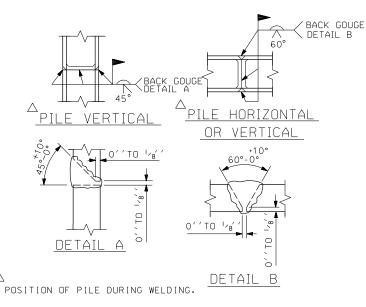


DATE :__

DATE :

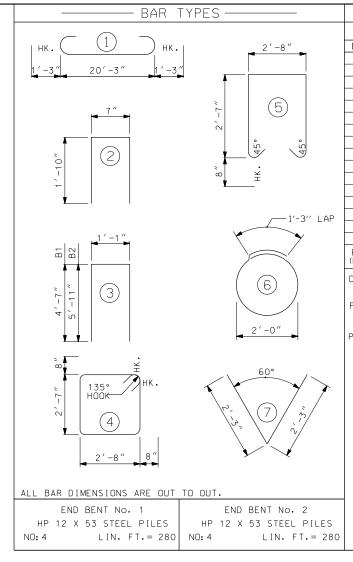


* 1" DIA. MIN., $1\frac{1}{2}$ " DIA. MAX. HOLE FOR S3 BARS.



PILE SPLICE DETAILS

SCALE- 7/16" = 1'-0"



FOR ONE END BENT BAR NO. | SIZE | TYPE | LENGTH | WEIGHT 551 20'-3" 437 A3 3 #5 STR 20'-3" 63 14 #5 114 #5 10'-3" 331 В1 #5 216 B3 4 #5 5 9'-2" 38 #5 333 11'-10" #5 STR 2′-6" 10 K1 #4 4'-3" 17 S2 12 #4 6 7'-6" 60 S3 8 #6 7 54 4′-6" 2298 LBS CLASS A CONCRETE BREAKDOWN (FOR ONE END BENT)

BILL OF MATERIAL

CAP, LOWER PART OF WINGS & COLLARS 7.8 C.Y 4.8 C.Y.

TOTAL CLASS A CONCRETE 12.6 C.Y.

1" DIA, MIN. 1½ DIA. MAX. HOLE 4" TYP. BOTTOM OF CAP PILE ANCHORAGE DETAIL

PROJECT NO. CPS21075 RICHLAND STATION: ___104+10.00

SHEET 3 OF 4

RICHLAND COUNTY

END BENT NO. 1 & 2 DETAILS

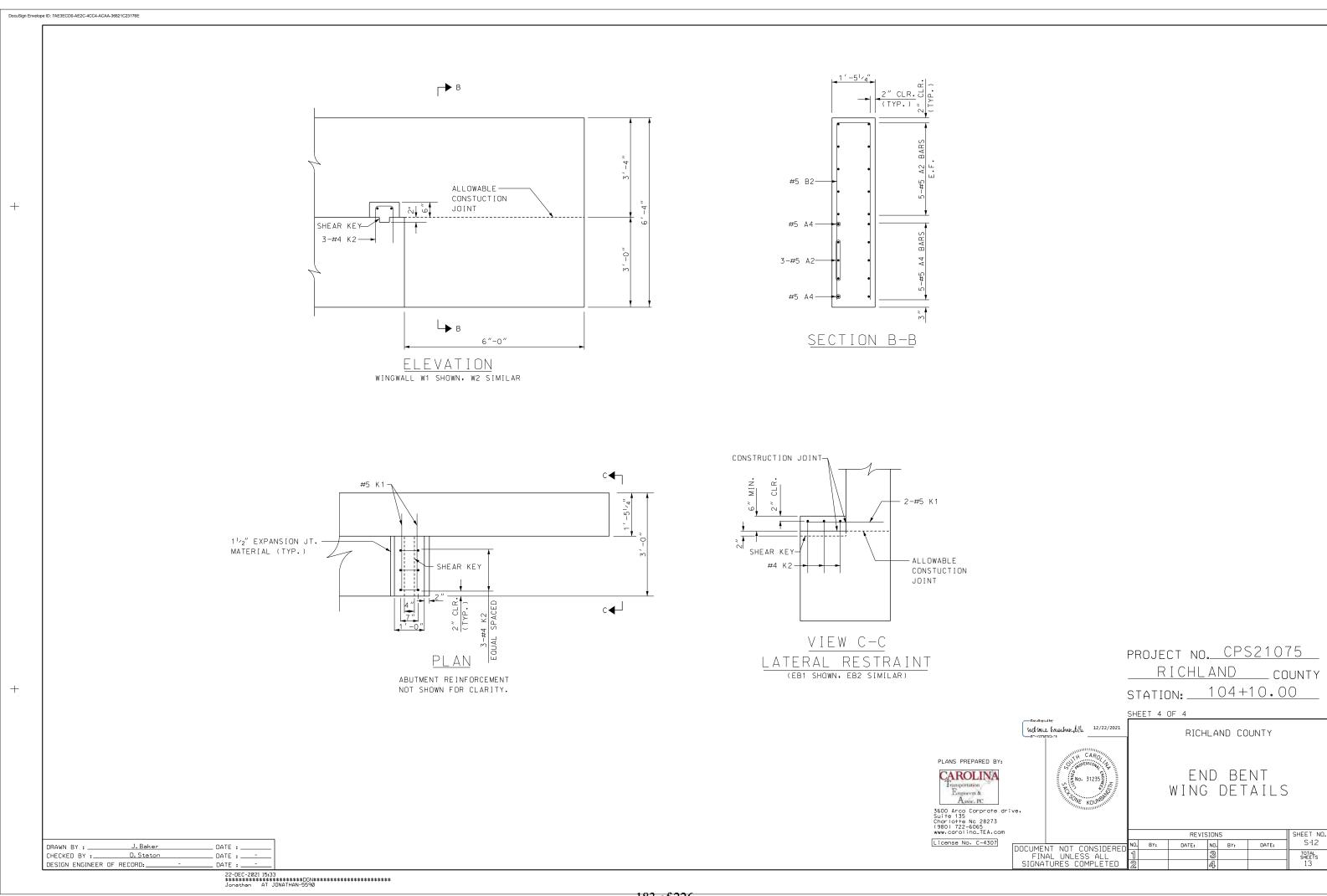
S-11

REVISIONS DATE: NO. BY: DATE:

sactionie tourbandille PLANS PREPARED BY: CAROLINA Assoc. PC 3600 Arco Corprate drive. Suite 135 Charlotte Nc 28273 (980) 722-6065 www.carolina_TEA.com License No. C-4307

DOCUMENT NOT CONSIDERED FINAL UNLESS ALL SIGNATURES COMPLETED

182 of 226



+

STANDARD NOTES

DESIGN DATA:

SPECIFICATIONS - - - - - - - - - - - - - A.A.S.H.T.O. (CURRENT) IMPACT ALLOWANCE - - - - - - - - - - SEE A.A.S.H.T.O. STRESS IN EXTREME FIBER OF STRUCTURAL STEEL - AASHTO M270 GRADE 36 - 20,000 LBS. PER SQ. IN. - AASHTO M270 GRADE 50W - 27,000 LBS. PER SQ. IN. - AASHTO M270 GRADE 50 - 27,000 LBS. PER SQ. IN. REINFORCING STEEL IN TENSION - GRADE 60 - - 24,000 LBS. PER SQ. IN. CONCRETE IN COMPRESSION - - - - - - - - - 1,200 LBS. PER SQ. IN. CONCRETE IN SHEAR - - - - - - - - - - - SEE A.A.S.H.T.O. STRUCTURAL TIMBER - TREATED OR UNTREATED EXTREME FIBER STRESS - - - 1,800 LBS. PER SQ. IN. COMPRESSION PERPENDICULAR TO GRAIN

MATERIAL AND WORKMANSHIP:

EXCEPT AS MAY OTHERWISE BE SPECIFIED ON PLANS OR IN THE SPECIAL PROVISIONS. ALL MATERIAL AND WORKMANSHIP SHALL BE IN ACCORDANCE WITH THE 2018 ZZSTANDARD SPECIFICATIONS FOR ROADS AND STRUCTURES" OF THE N. C. DEPARTMENT OF TRANSPORTATION.

EQUIVALENT FLUID PRESSURE OF EARTH - - - - 30 LBS, PER CU, FT.

OF TIMBER - - - - 375 LBS. PER SQ. IN.

STEEL SHEET PILING FOR PERMANENT OR TEMPORARY APPLICATIONS SHALL BE HOT ROLLED.

CONCRETE:

UNLESS OTHERWISE REQUIRED ON PLANS, CLASS A CONCRETE SHALL BE USED FOR ALL PORTIONS OF ALL STRUCTURES WITH THE EXCEPTION THAT: CLASS AA CONCRETE SHALL BE USED IN BRIDGE SUPERSTRUCTURES, ABUTMENT BACKWALLS, AND APPROACH SLABS; AND CLASS B CONCRETE SHALL BE USED FOR SLOPE PROTECTION AND RIP RAP.

CONCRETE CHAMFERS:

UNLESS OTHERWISE NOTED ON THE PLANS, ALL EXPOSED CORNERS ON STRUCTURES SHALL BE CHAMFERED 3/4" WITH THE FOLLOWING EXCEPTIONS: TOP CORNERS OF CURBS MAY BE ROUNDED TO 11/2" RADIUS WHICH IS BUILT INTO CURB FORMS: CORNERS OF TRANSVERSE FLOOR EXPANSION JOINTS SHALL BE ROUNDED WITH A 1/4" FINISHING TOOL UNLESS OTHERWISE REQUIRED ON PLANS: AND CORNERS OF EXPANSION JOINTS IN THE ROADWAY FACES AND TOPS OF CURBS AND SIDEWALKS SHALL BE ROUNDED TO A 1/4" RADIUS WITH A FINISHING STONE OR TOOL UNLESS OTHERWISE REQUIRED ON PLANS.

DOWELS:

DOWELS WHEN INDICATED ON PLANS AS FOR CULVERT EXTENSIONS, SHALL BE EMBEDDED AT LEAST 12" INTO THE OLD CONCRETE AND GROUTED INTO PLACE WITH 1:2 CEMENT MORTAR.

ALLOWANCE FOR DEAD LOAD DEFLECTION, SETTLEMENT, ETC. IN CASTING SUPERSTRUCTURES:

BRIDGES SHALL BE BUILT ON THE GRADE OR VERTICAL CURVE SHOWN ON PLANS. SLABS, CURBS AND PARAPETS SHALL CONFORM TO THE GRADE OR CURVE.

ALL DIMENSIONS WHICH ARE GIVEN IN SECTION AND ARE AFFECTED BY DEAD LOAD DEFLECTIONS ARE DIMENSIONS AT CENTER LINE OF BEARING UNLESS OTHERWISE NOTED ON PLANS. IN SETTING FORMS FOR STEEL BEAM BRIDGES AND PRESTRESSED CONCRETE GIRDER BRIDGES, ADJUSTMENTS SHALL BE MADE DUE TO THE DEAD LOAD DEFLECTIONS FOR THE ELEVATIONS SHOWN. WHERE BLOCKS ARE SHOWN OVER BEAMS FOR BUILDING UP TO THE SLAB, THE VERTICAL DIMENSIONS OF THE BLOCKS SHALL BE ADJUSTED BETWEEN BEARINGS TO COMPENSATE FOR DEAD LOAD DEFLECTIONS, VERTICAL CURVE ORDINATE, AND ACTUAL BEAM CAMBER. WHERE BOTTOM OF SLAB IS IN LINE WITH BOTTOM OF TOP FLANGES, DEPTH OF SLAB BETWEEN BEARINGS SHALL BE ADJUSTED TO COMPENSATE FOR DEAD LOAD DEFLECTION, VERTICAL CURVE ORDINATE, AND ACTUAL BEAM CAMBER. ACTUAL BEAM CAMBER.

IN SETTING FALSEWORK AND FORMS FOR REINFORCED CONCRETE SPANS, AN ALLOWANCE SHALL BE MADE FOR DEAD LOAD DEFLECTIONS, SETTLEMENT OF FALSEWORK, AND PERMANENT CAMBER WHICH SHALL BE PROVIDED FOR IN ADDITION TO THE ELEVATIONS SHOWN. AFTER REMOVAL OF THE FALSEWORK, THE FINISHED STRUCTURES SHALL CONFORM TO THE PROFILE AND ELEVATIONS SHOWN ON THE PLANS AND CONSTRUCTION ELEVATIONS FURNISHED BY THE ENGINEER.

DETAILED DRAWINGS FOR FALSEWORK OR FORMS FOR BRIDGE SUPERSTRUCTURE AND ANY STRUCTURE OR PARTS OF A STRUCTURE AS NOTED ON THE PLANS SHALL BE SUBMITTED TO THE ENGINEER FOR APPROVAL BEFORE CONSTRUCTION OF THE FALSEWORK OR FORMS IS STARTED.

REINFORCING STEEL:

ALL REINFORCING STEEL SHALL BE DEFORMED. DIMENSIONS RELATIVE TO PLACEMENT OF REINFORCING ARE TO CENTERS OF BARS UNLESS OTHERWISE INDICATED IN THE PLANS. DIMENSIONS ON BAR DETAILS ARE TO CENTERS OF BARS OR ARE OUT TO OUT AS INDICATED ON PLANS.

WIRE BAR SUPPORTS SHALL BE PROVIDED FOR REINFORCING STEEL WHERE INDICATED ON THE PLANS. WHEN BAR SUPPORT PIECES ARE PLACED IN CONTINUOUS LINES, THEY SHALL BE SO PLACED THAT THE ENDS OF THE SUPPORTING WIRES SHALL BE LAPPED TO LOCK LEGS ON ADJOINING PIECES.

STRUCTURAL STEEL:

AT THE CONTRACTOR'S OPTION, HE MAY SUBSTITUTE 1/8" '- SHEAR STUDS FOR THE 3/4" '- STUDS SPECIFIED ON THE PLANS. THIS SUBSTITUTE 100 SHALL BE MADE AT THE RATE OF 3 - 1/8" '- STUDS FOR 4 - 3/4" '- STUDS. AND STUD SPACING CHANGES SHALL BE MADE AS NECESARY TO PROVIDE THE SAME EQUIVALENT NUMBER OF 1/8" '- STUDS ALONG THE BEAM AS SHOWN FOR 3/4" '- STUDS BASED ON THE RATIO OF 3 - 1/8" '- STUDS FOR 4 - 3/4" '- STUDS. STUDS OF THE LENGTH SPECIFIED ON THE PLANS MUST BE PROVIDED. THE MAXIMUM SPACING SHALL BE 2'-0". STUDŞ

EXCEPT AT THE INTERIOR SUPPORTS OF CONTINUOUS BEAMS WHERE THE COVER PLATE IS IN CONTACT WITH BEARING PLATE, THE CONTRACTOR MAY, AT HIS OPTION, SUBSTITUTE FOR THE COVER PLATES DESIGNATED ON THE PLANS COVER PLATES OF THE EQUIVALENT AREA PROVIDED THESE PLATES ARE AT LEAST 5/6" AN THICKNESS AND DO NOT EXCEED A WIDTH EQUAL TO THE FLANGE WIDTH LESS 2" OR A THICKNESS EQUAL TO 2 TIMES THE FLANGE THICKNESS. THE SIZE OF FILLET WELDS SHALL CONFORM TO THE REQUIREMENTS OF THE CURRENT ANSI AASHTO/AWS BRIDGE WELDING CODE" ELECTROSLAG WELDING WILL NOT BE PERMITTED.

WITH THE SOLE EXCEPTION OF EDGES AT SURFACES WHICH BEAR ON OTHER SURFACES, ALL SHARP EDGES AND ENDS OF SHAPES AND PLATES SHALL BE SLIGHTLY ROUNDED BY SUITABLE MEANS TO A BADIUS OF APPROXIMATELY 16 INCH OR EQUIVALENT FLAT SURFACE AT A SUITABLE ANGLE PRIOR TO PAINTING, GALVANIZING, OR METALLIZING.

HANDRAILS AND POSTS:


METAL STANDARDS AND FACES OF THE CONCRETE END POSTS FOR THE METAL RAIL SHALL BE SET NORMAL TO THE GRADE OF THE CURB, UNLESS OTHERWISE SHOWN ON PLANS. THE METAL RAIL AND TOPS OF CONCRETE POSTS USED WITH THE ALUMINUM RAIL SHALL BE BUILT PARALLEL TO THE GRADE OF THE CURB.

METAL HANDRAILS SHALL BE IN ACCORDANCE WITH THE PLANS. RAILS SHALL BE AS MANUFACTURED FOR BRIDGE RAILING. CASTINGS SHALL BE OF A UNIFORM APPEARANCE. FINS AND OTHER DEFORMATIONS RESULTING FROM CASTING OR OTHERWISE SHALL BE REMOVED IN A MANNER SO THAT A UNIFORM COLORING OF THE COMPLETED CASTING SHALL BE OBTAINED. CASTINGS WITH DISCOLORATIONS OR OF NON-UNIFORM COLORING WILL NOT BE ACCEPTED. CERTIFIED MILL REPORTS ARE REQUIRED FOR METAL RAILS AND POSTS.

SPECIAL NOTES:

GENERALLY, IN CASE OF DISCREPANCY, THIS STANDARD SHEET OF NOTES SHALL GOVERN OVER THE SPECIFICATIONS, BUT THE REMAINDER OF THE PLANS SHALL GOVERN OVER NOTES HEREON, AND SPECIAL PROVISIONS SHALL GOVERN OVER ALL. SEE

PROJECT NO. CPS21075 RICHLAND STATION: ___104+10.00



sactione tourbandile 12/22/2021 RICHLAND COUNTY

JANUARY, 1990

REVISIONS DATE: NO. BY: S-13 BY: DATE: TOTAL SHEETS

CHECKED BY : D. Stator DATE : __ DESIGN ENGINEER OF RECORD: DATE :

RICHLAND COUNTY ADMINISTRATION

2020 Hampton Street, Suite 4069 Columbia, SC 29204 803-576-2050



Agenda Briefing

Prepared by:	Michael Maloney		Title:	ſ	Directo	r	
Department:	Public Wor	Public Works		Division: Engineering		neering	
Date Prepared:	November	November 21, 2022		Meeting Date:		December 15, 2022	
Legal Review	Patrick Wri	Patrick Wright via email		Date:		November 28, 2022	
Budget Review	Abhijit Des	Abhijit Deshpande via email		Da	ite:	November 30, 2022	
Finance Review	Stacey Ham	Stacey Hamm via email		Da	ite:	November 28, 2022	
Approved for consideration: Assistant County Administr		ator .	John	M. The	ompson, Ph.D., MBA, CPM, SCCEM		
Meeting/Committee	Administration & Finance						
Subject	Department of Public Works - Road Maintenance Fund						

RECOMMENDED/REQUESTED ACTION:

Staff recommends that County Council approve the release of capital funding from previously-approved Public Works budgets for road improvements (\$3,080,700) and capital purchases (\$845,000).

Request for Council Reconsideration: X Yes			
FIDUCIARY:			
Are funds allocated in the department's current fiscal year budget?	\boxtimes	Yes	No
If not, is a budget amendment necessary?		Yes	No

ADDITIONAL FISCAL/BUDGETARY MATTERS TO CONSIDER:

Road Maintenance Fund balance at the end of Fiscal Year 2022 (FY-22) was \$12,045,868.

Applicable department/grant key and object codes: 1216302000 / 531400

1216302000 / 532200

OFFICE OF PROCUREMENT & CONTRACTING FEEDBACK:

Not applicable.

COUNTY ATTORNEY'S OFFICE FEEDBACK/POSSIBLE AREA(S) OF LEGAL EXPOSURE:

There are no legal concerns regarding this matter.

REGULATORY COMPLIANCE:

Not applicable.

MOTION OF ORIGIN:

There is no associated Council motion of origin.

Council Member	
Meeting	
Date	

STRATEGIC & GENERATIVE DISCUSSION:

The Department of Public Works (DPW) receives revenue via the Road Maintenance Fund to support the maintenance, repair, and improvement of roads in the County Road Maintenance System (CRMS). This revenue is collected through a Road Maintenance Fee (RMF) on vehicle personal property tax bills from residents of Richland County. The RMF generates approximately \$6,000,000 per year, of which one-third is directly applied to funding transportation capital improvements such as paved road resurfacing and roadway drainage repair and improvements. The other source of funding for roadways and safety improvements within the CRMS are "C" Funds distributed by the County Transportation Committee (CTC). "C" Funds are allocated on a per project basis at the CTC's discretion to agencies whose projects meet criteria established by the Committee. Richland County competes with the South Carolina Department of Transportation (SCDOT) and City of Columbia for "C" funds.

In a typical year, the Department of Public Works would anticipate receiving half of its project funding from the CTC and half from the RMF. A lawsuit filed in multiple South Carolina counties, to include Richland County, delayed funding capital improvement projects and equipment purchases using the RMF. Roadway projects during this time have been funded only though CTC grants. This funding reduction resulted in half the number of capital road projects in the project pipeline being constructed. During this same time period, heavy equipment purchases have been severely reduced as well.

Not surprisingly, DPW is falling behind in its ability to improve the County road infrastructure and provide excellent facilities to the public (reference County Strategic Goal 4.1.3).

Staff is requesting the ability to access and spend funds budgeted for specific improvement projects and equipment purchases. By making Road Maintenance Fund available once more, staff can again begin to partner with the CTC this fiscal year on much needed improvements to County's infrastructure by providing a local match. Deferred projects and equipment include the following:

Construction	Cost
Hobart Rd	\$500,000
Pavement Resurfacing	\$1,000,000
Fashion/Forum Dr	\$1,580,700

Equipment	Cost
Vactor Truck	\$335,000
Rubber tire loader	\$200,000
Paving Machine	\$200,000
Mini Excavator	\$60,000
Skid Steer Loader	\$50,000

It is critical that the County being reinvesting into the public infrastructure within the CRMS to avoid overall deterioration of the system. An investment of seven million dollars annually is needed to maintain the current pavement conditions.

RICHLAND COUNTY ADMINISTRATION

2020 Hampton Street, Suite 4069 Columbia, SC 29204 803-576-2050



Agenda Briefing

Prepared by:	Sandra Haynes		Title	:	Directo	r
Department:	Animal Serv	Animal Services		Division: Anim		nal Care
Date Prepared:	November	November 16, 2022		Meeting Date:		December 15, 2022
Legal Review	Patrick Wright via email			Date:		November 28, 2022
Budget Review	Abhijit Deshpande via email			Da	ate:	November 30, 2022
Finance Review	Stacey Ham	Stacey Hamm via email			ate:	November 28, 2022
Approved for consider	eration: Assistant County Administra		ator	Aric	A Jense	en, AICP
Meeting/Committee	Administration & Finance					
Subject	Intergovernmental Agreement City of Forest Acres					

RECOMMENDED/REQUESTED ACTION:

Staff recommends the approval of the standard intergovernmental agreement with the City of Forest Acres. This intergovernmental agreement will replace the agreement previously entered into with the City for animal care services.

Forest Acres is requesting that Council consider waiving the pet license fee for the citizens of the City. The County has intergovernmental agreements with the Towns of Irmo, Eastover, Arcadia Lakes and Blythewood which require their citizens to pay pet licensing fees.

FIDUCIARY:			
Are funds allocated in the department's current fiscal year budget?	Yes	\boxtimes	No
If not, is a budget amendment necessary?	Yes	\boxtimes	No

ADDITIONAL FISCAL/BUDGETARY MATTERS TO CONSIDER:

Request for Council Reconsideration: X Yes

Currently, there are no funds explicitly dedicated to the budget for the intergovernmental agreement. An amendment is not necessary to carry out the duties associated with the intergovernmental agreement.

Applicable department/grant key and object codes: 1100306200 526800

OFFICE OF PROCUREMENT & CONTRACTING FEEDBACK:

Not applicable.

COUNTY ATTORNEY'S OFFICE FEEDBACK/POSSIBLE AREA(S) OF LEGAL EXPOSURE:

There are no legal concerns regarding this matter.

REGULATORY COMPLIANCE:

None applicable

MOTION OF ORIGIN:

There is no associated Council motion of origin.

Council Member	
Meeting	
Date	

STRATEGIC & GENERATIVE DISCUSSION:

The City of Forest Acres wishes to enter into a new agreement with the County to provide animal care and control services to the citizens of the City. The City desires to provide uniformity of animal control regulations in the best interest of its citizenry's health, safety, and general welfare. The agreement will allow Richland County Animal Care Officers to continue to enforce within the City of Forest Acres limits.

To continue with best practices, the City shall adopt Chapter 5 of the County's Code of Ordinances within sixty (60) days of signing the new agreement; this allows Animal Care officers to enforce and issue citations under Chapter 5 of the Richland County Code of Ordinances. The approval of this request will positively impact the City's citizens by providing the same level of service as the citizens of the County, thereby fostering good governance through collaboration with other governments (reference Strategic Plan Goal 1, Objective 1.5). The approval of this agreement will foster positive public relationships with our neighboring municipality.

Staff recommends the approval of the standard intergovernmental agreement with the City of Forest Acres that includes uniform policies and procedures for all of the areas the County services, and that does not include the request to waive the pet licensing fee. This intergovernmental agreement will replace the previous agreement with the City for animal care services.

The City of Forest Acres requests the Council's approval of an alternate agreement that waves the payment of the pet license fee for the Citizens of the City.

Council previously entered into an agreement with the City of Forest Acres on January 17, 2011. This request does not require an ordinance amendment.

ADDITIONAL COMMENTS FOR CONSIDERATION:

ATTACHMENTS:

- 1. Standard Intergovernmental agreement
- 2. Intergovernmental Agreement -- Pet Licensing fees waived
- 3. Cost of services provided to the City for previous years
- 4. Previous Council approval

RICHLAND COUNTY	(A))	INTERGOVERNMENTAL (Animal Care)	
THIS AGREEMENT ente	ered into th	is day of	, 2022, is
by and between Richland County	(hereinafte	er the "County") and the City of	Forest Acres
(hereinafter the City").			

RECITALS

WHEREAS, the County and the City mutually entered into an agreement dated February 7, 2012, for animal care services within the City; and

WHEREAS, the City continues to desire the services of the County Animal Care Department for all animal care services; and

WHEREAS, the County is willing to provide the City said animal care services; and WHEREAS, the parties desire to execute a new agreement for animal care services.

NOW, THEREFORE, it is mutually agreed by and between the parties hereto as follows:

1. The Animal Care Department of the County shall provide such services to secure the enforcement and uniformity of animal control regulations within the City in compliance with the animal control ordinances of the County and in accordance with the laws of the State of South Carolina where applicable.

The County shall provide the same degree, type and level of service as customarily provided to residents of the unincorporated areas of Richland County, which shall include, but not be limited to:

- a) Field services shall include patrolling for stray, injured, nuisance and vicious animals and enforcing the County Animal Care Ordinance to include issuance of violation notices, citations and pet license applications. Field services also includes setting dog traps for sick, injured, or aggressive animals upon the request of the City. The County shall be responsible for the investigation and enforcement of animal cruelty, neglect and abandonment of animals. The County shall be responsible for the disposal of deceased animals prepared according to guidelines. The County shall be responsible for public education in the areas of responsible pet ownership.
- b) Licensing of animals of the City shall be in accordance with the County Ordinance. The County staff shall be responsible for maintaining records, receiving payment

and issuing tags. The County shall retain all payments received for pet licenses within the City.

- c) Animal Housing/Veterinary Services County shall transport animals to locations contract or designated by the County. The County shall ensure veterinary services for sick or injured animals as set forth in veterinary contract.
- d) Rabies Control The County shall act as agent of the City in relation to animal bites and rabies testing. Activities include but are not limited to investigation of all reported bites and quarantining of biting animals in pursuit to the Department of Health and Environmental Services of South Carolina guidelines and performing of such duties as necessary to prepare and deliver animals for rabies testing.
- 2. The City shall, within sixty (60) days after signing this Agreement, adopt the current Richland County Animal Care Ordinance, and hereby agrees to timely adopt all subsequent amendments thereto.
- 3. In any and all instances where an ordinance of the City conflicts, restrains or is unreasonably burdensome to the enforcement of the Richland County Animal Care ordinance adopted by the City, the adopted animal care ordinances shall take precedence. It is hereby declared to be the intent of the parties to give the County exclusive authority regarding the enforcement of such regulations within the territorial limits of the City.
- 4. This Agreement shall commence on the date set forth above and shall continue unless terminated by either party upon such party giving six months written notice to the other party of its intent to terminate this agreement.
- 5. This Agreement may be amended, modified or changed only upon the written agreement between the County Council for Richland County and the City Council for Forest Acres.
- 6. The County shall continue to assess, levy, and collect property taxes from the residents of that portion of the City of Forest Acres which lies within the boundaries of Richland County for the above services. Such assessment and levy shall not exceed that which is assessed and levied on property in the unincorporated areas of Richland County. The taxes generated by such assessment and levy shall be designated as an offset to the costs of providing these services and shall constitute the compensation to the County for the undertaking of these services.
 - 7. This agreement, including all requirements and details outlined in the above

paragraphs, shall apply ONLY to that portion of the City of Forest Acres which lies within the geographical boundaries of Richland County.

IN WITNESS WHEREOF, the parties have executed this Agreement as of the day and year first above written.

WITNESSES:	RICHLAND COUNTY
	By: Overture Walker, Richland County Council Chairperson
	CITY OF FOREST ACRES
	By:

STATE OF SOUTH CAROL RICHLAND COUNTY	•	GOVERNMENTAL (Animal Care)	
THIS AGREEMENT en	ntered into this da	ny of	, 2022, is
by and between Richland Count	ty (hereinafter the "Cou	unty") and the City of	Forest Acres
(hereinafter the City").			

RECITALS

WHEREAS, the County and the City mutually entered into an agreement dated February 7, 2012, for animal care services within the City; and

WHEREAS, the City continues to desire the services of the County Animal Care Department for all animal care services; and

WHEREAS, the County is willing to provide the City said animal care services; and WHEREAS, the parties desire to execute a new agreement for animal care services.

NOW, THEREFORE, it is mutually agreed by and between the parties hereto as follows:

1. The Animal Care Department of the County shall provide such services to secure the enforcement and uniformity of animal control regulations within the City in compliance with the animal control ordinances of the County and in accordance with the laws of the State of South Carolina where applicable.

The County shall provide the same degree, type and level of service as customarily provided to residents of the unincorporated areas of Richland County, which shall include, but not be limited to:

a) Field services shall include patrolling for stray, injured, nuisance and vicious animals and enforcing the County Animal Care Ordinance to include issuance of violation notices, citations and pet license applications. Field services also includes setting dog traps for sick, injured, or aggressive animals upon the request of the City. The County shall be responsible for the investigation and enforcement of animal cruelty, neglect and abandonment of animals. The County shall be responsible for the disposal of deceased animals prepared according to guidelines. The County shall be responsible for public education in the areas of responsible pet ownership.

- b) Licensing of animals of the City shall be in accordance with the County Ordinance. The County shall waive pet licensing fees for residents of the City. The County staff shall be responsible for maintaining records and issuing tags.
- c) Animal Housing/Veterinary Services County shall transport animals to locations contract or designated by the County. The County shall ensure veterinary services for sick or injured animals as set forth in veterinary contract.
- d) Rabies Control The County shall act as agent of the City in relation to animal bites and rabies testing. Activities include but are not limited to investigation of all reported bites and quarantining of biting animals in pursuit to the Department of Health and Environmental Services of South Carolina guidelines and performing of such duties as necessary to prepare and deliver animals for rabies testing.
- 2. The City shall, within sixty (60) days after signing this Agreement, adopt the current Richland County Animal Care Ordinance, and hereby agrees to timely adopt all subsequent amendments thereto.
- 3. In any and all instances where an ordinance of the City conflicts, restrains or is unreasonably burdensome to the enforcement of the Richland County Animal Care ordinance adopted by the City, the adopted animal care ordinances shall take precedence. It is hereby declared to be the intent of the parties to give the County exclusive authority regarding the enforcement of such regulations within the territorial limits of the City.
- 4. This Agreement shall commence on the date set forth above and shall continue unless terminated by either party upon such party giving six months written notice to the other party of its intent to terminate this agreement.
- 5. This Agreement may be amended, modified or changed only upon the written agreement between the County Council for Richland County and the City Council for Forest Acres.
- 6. The County shall continue to assess, levy, and collect property taxes from the residents of that portion of the City of Forest Acres which lies within the boundaries of Richland County for the above services. Such assessment and levy shall not exceed that which is assessed and levied on property in the unincorporated areas of Richland County. The taxes generated by such assessment and levy shall be designated as an offset to the costs of providing these services and shall constitute the compensation to the County for the undertaking of these services.

7.	This agreement, including all requirements and details outlined in the above
paragraphs, s	shall apply ONLY to that portion of the City of Forest Acres which lies within the
geographical	boundaries of Richland County.

IN WITNESS WHEREOF, the parties have executed this Agreement as of the day and year first above written.

WITNESSES:	RICHLAND COUNTY
	By: Overture Walker, Richland County Council Chairperson
	CITY OF FOREST ACRES
	By:

	FY 17/18	FY 18/19	FY 19/20	FY 20/21
Complaints Received	81	64	66	52
No. of Animals Picked up	59	27	21	17
Number of Days Held	187	126	109	89
Total paid for housing	\$2,618.00	\$3,024.00	\$2,616.00	\$2,136.00
Emergency Veterinary Services	\$123.60	\$0.00	\$108.75	\$352.00
Taxes Paid by Forest Acres	\$1,337,949.74	\$1,385,003.14	\$1,553,497.78	\$1,625.688.40

^{*}The number of animals picked up includes cats and dogs.

^{*}FY 20/21 – Animal Care picked up three sick raccoons – No cost

^{*} Two dogs and one cat picked up in the Forest Acres required emergency veterinary services.

Richland County Council Regular Session Tuesday, January 17, 2012 Page Six

Mr. Jackson moved, seconded by Ms. Kennedy, to reconsider the Caughman Creek Property item. The motion failed.

<u>City of Forest Acres Animal Care Intergovernmental Agreement</u> – Ms. Dickerson moved, seconded by Ms. Hutchinson, to approve the committee's recommendation. The vote was in favor.

<u>Authorization of Rules & Appointments Chair's Signature on Ethics Commission Letter</u> – Mr. Malinowski moved, seconded by Mr. Livingston, to authorize the Rules & Appointments Chair to forward a letter to the Ethics Commission. The vote in favor was unanimous.

CITIZEN'S INPUT

No one signed up to speak.

MOTION PERIOD

Whenever a motion is forwarded to full Council from Committee the only way it goes back to Committee is if Council directs it back to Committee [JACKSON] – This item was referred to the Rules & Appointments Committee.

ADJOURNMENT

The meeting adjourned at approximately	7:49 p.m.
Kelvin E	. Washington, Sr., Chair
L. Gregory Pearce, Jr., Vice-Chair	Gwendolyn Davis Kennedy
Joyce Dickerson	Valerie Hutchinson
Norman Jackson	Damon Jeter

RICHLAND COUNTY ADMINISTRATION

2020 Hampton Street, Suite 4069 Columbia, SC 29204 803-576-2050



Agenda Briefing

Prepared by:	Sandra Haynes		Title	:	Directo	or
Department:	Animal Ser	vices	Division: Anir		Anir	mal Care
Date Prepared:	November	November 16, 2022		Meeting Date:		December 15, 2022
Legal Review	Patrick Wri	Patrick Wright via email			ate:	November 28, 2022
Budget Review	Abhijit Deshpande via email			Date:		December 1, 2022
Finance Review	Stacey Han	Stacey Hamm via email			ate:	November 28, 2022
Approved for consideration: Assistant County Administrat			ator Aric A Jensen, AICP			
Meeting/Committee	Administration & Finance					
Subject	Intergov	Intergovernmental Agreement Town of Irmo				

RECOMMENDED/REQUESTED ACTION:

Staff recommends the approval of the intergovernmental agreement with the Town of Irmo. This intergovernmental will replace the agreement previously entered into with the Town for animal care services.

services.	
Request for Council Reconsideration: Xes	

FIDUCIARY:

Are funds allocated in the department's current fiscal year budget?	Yes	\boxtimes	No
If not, is a budget amendment necessary?	Yes	\boxtimes	No

ADDITIONAL FISCAL/BUDGETARY MATTERS TO CONSIDER:

Currently, there are no funds explicitly dedicated to the budget for the intergovernmental agreement. An amendment is not necessary to carry out the duties associated with the intergovernmental agreement.

Applicable department/grant key and object codes: 1100306200.526800

OFFICE OF PROCUREMENT & CONTRACTING FEEDBACK:

Not applicable.

COUNTY ATTORNEY'S OFFICE FEEDBACK/POSSIBLE AREA(S) OF LEGAL EXPOSURE:

There are no legal concerns regarding this matter.

REGULATORY COMPLIANCE:

None applicable.

MOTION OF ORIGIN:

There is no associated Council motion of origin.

Council Member	
Meeting	
Date	

STRATEGIC & GENERATIVE DISCUSSION:

The Town of Irmo wishes to enter into a new agreement with the County to provide animal care and control services to the citizens of the Town. The Town desires to provide uniformity of animal control regulations in the best interest of its citizenry's health, safety, and general welfare. The agreement will allow Richland County Animal Care Officers to continue to enforce in the Town of Irmo.

To continue with best practices, the Town shall adopt Chapter 5 of the Richland County Code of Ordinances within sixty (60) days of signing the new agreement; this allows Animal Care officers to enforce and issue citations under Chapter 5 of the Richland County Code of Ordinances. The approval of this request will positively impact the Town's citizens by providing the same level of service as the citizens of the County, thereby fostering good governance through collaboration with other governments (reference Strategic Plan Goal 1, Objective 1.5). The approval of this agreement will foster positive public relationships with our neighboring municipality.

Council previously entered into an agreement with the Town of Irmo on February 1, 2011. This request does not require an ordinance amendment.

ADDITIONAL COMMENTS FOR CONSIDERATION:

ATTACHMENTS:

- 1. Intergovernmental agreement
- 2. Cost of services provided to the Town for previous years
- 3. Council approval of the previous agreement

RICHLAND COUNTY) INTERGOVERNMENTA) (Animal Ca	
THIS AGREEMENT entered	d into this day of	, 2022, is
by and between Richland County (h	ereinafter the "County") and the Tor	wn of Irmo (hereinafter
the "Town").		

RECITALS

WHEREAS, the County and the Town mutually entered into an agreement dated February 15, 2021, for animal care services within the Town; and

WHEREAS, the Town continues to desire the services of the County Animal Care Department for all animal care services; and

WHEREAS, the County is willing to provide the Town said animal care services; and WHEREAS, the parties desire to execute a new agreement for animal care services.

NOW, THEREFORE, it is mutually agreed by and between the parties hereto as follows:

1. The Animal Care Department of the County shall provide such services to secure the enforcement and uniformity of animal control regulations within the Town in compliance with the animal control ordinances of the County and in accordance with the laws of the State of South Carolina where applicable.

The County shall provide the same degree, type and level of service as customarily provided to residents of the unincorporated areas of Richland County, which shall include, but not be limited to:

- a) Field services shall include patrolling for stray, injured, nuisance and vicious animals and enforcing the County Animal Care Ordinance to include issuance of violation notices, citations and pet license applications. The County shall be responsible for the investigation and enforcement of animal cruelty, neglect and abandonment of animals. The County shall be responsible for the disposal of deceased animals prepared according to guidelines. The County shall be responsible for public education in the areas of responsible pet ownership.
- b) Licensing of animals of the Town shall be in accordance with the County Ordinance. The County staff shall be responsible for maintaining records, receiving payment

and issuing tags. The County shall retain all payments received for pet licenses within the Town.

- c) Animal Housing/Veterinary Services County shall transport animals to locations contract or designated by the County. The County shall ensure veterinary services for sick or injured animals as set forth in veterinary contract.
- d) Rabies Control The County shall act as agent of the Town in relation to animal bites and rabies testing. Activities include but are not limited to investigation of all reported bites and quarantining of biting animals in pursuit to the Department of Health and Environmental Services of South Carolina guidelines and performing of such duties as necessary to prepare and deliver animals for rabies testing.
- 2. The Town shall, within sixty (60) days after signing this Agreement, adopt the current Richland County Animal Care Ordinance, and hereby agrees to timely adopt all subsequent amendments thereto.
- 3. In any and all instances where an ordinance of the Town conflicts, restrains or is unreasonably burdensome to the enforcement of the Richland County Animal Care ordinance adopted by the Town, the adopted animal care ordinances shall take precedence. It is hereby declared to be the intent of the parties to give the County exclusive authority regarding the enforcement of such regulations within the territorial limits of the Town.
- 4. This Agreement shall commence on the date set forth above and shall continue unless terminated by either party upon such party giving six months written notice to the other party of its intent to terminate this agreement.
- 5. This Agreement may be amended, modified or changed only upon the written agreement between the County Council for Richland County and the Town Council for Irmo.
- 6. The County shall continue to assess, levy, and collect property taxes from the residents of that portion of the Town of Irmo which lies within the boundaries of Richland County for the above services. Such assessment and levy shall not exceed that which is assessed and levied on property in the unincorporated areas of Richland County. The taxes generated by such assessment and levy shall be designated as an offset to the costs of providing these services and shall constitute the compensation to the County for the undertaking of these services.
- 7. This agreement, including all requirements and details outlined in the above paragraphs, shall apply ONLY to that portion of the Town of Irmo which lies within the

geographical boundaries of Richland County.

IN WITNESS WHEREOF, the parties have executed this Agreement as of the day and year first above written.

WITNESSES:	RICHLAND COUNTY
	By: Overture Walker, Richland County Council Chairperson
	TOWN OF IRMO
	By:

	FY 17/18	FY 18/19	FY 19/20	FY 20/21
Complaints Received	163	191	143	114
No. of Animals Picked up	69	50	32	25
Number of Days Held	294	249	123	139
Total paid for housing	\$4,116.00	\$5,976.00	\$2,952.00	\$3,336.00
Emergency Veterinary Services	\$642.70	\$211.35	\$443.15	\$491.15
Taxes Paid by the Town of Irmo	\$1,123,443.56	\$1,306,368.71	\$1,475,995.16	\$1,513,353.68

^{*}The number of animals picked up includes cats and dogs.

^{*}FY 17/18 - Animal Care picked up one guinea pig – No cost

^{*}FY 19/20 – Animal Care picked up one chicken – (\$144.00). This cost includes the housing.

^{*}FY 20/21 – Animal Care picked up one sick raccoon – No cost

^{*} Four dogs and six cats picked up in the Town of Irmo required emergency veterinary services.

Richland County Council Regular Session Tuesday, February 1, 2011 Page Five

> the "Emergency Planning Zone (EPZ)" of the V. C. Summer Nuclear Plant, which is located in Fairfield County [SECOND READING]

- An Ordinance Amending the Richland County Code of Ordinances; Chapter 26, Land Development; Article VII, General Development, Site and Performance Standards; Section 26-180, Signs; Subsection (I), On-Premises Signs Permitted in the General Commercial District; Paragraph (4), Height; so as to the maximum height for on-premises signs in the GC (General Commercial) District [SECOND READING]
- Construction Services/Detention Center Chiller Project
- Judicial Center and Administration Building Lighting Upgrades
- Kershaw County IGA Screaming Eagle Landfill
- Recreation for Adults/Seniors

Ms. Hutchinson moved, seconded by Mr. Pearce, to approve the consent items. The vote in was unanimous.

FIRST READING

Sale of Property to Vulcan - Mr. Washington, seconded by Ms. Dickerson, to approve this item. The vote in favor was unanimous.

REPORT OF DEVELOPMENT AND SERVICES COMMITTEE

Richland County North Paving Contract RC-008-CN-1011 - Ms. Kennedy moved, seconded by Ms. Dickerson, to approve this item. The vote in favor was unanimous.

Richland County Membership in the U. S. Green Building Council - Mr. Washington moved, seconded by Ms. Dickerson, to approve this item. A discussion took place.

The vote was in favor.

The Town of Irmo Animal Care Intergovernmental Agreement - Ms. Hutchinson stated that the committee recommended approval of this item. The vote in favor was

To amend the existing Intergovernmental Agreement with the Town of Arcadia Lakes for Road Maintenance, Drainage Maintenance, Plan Review, Inspection, and NPDES Stormwater Permit Compliance, dated July 14, 2003 - Ms. Hutchinson stated that the committee recommended approval of this item. The vote in favor was

REPORT OF ADMINISTRATION AND FINANCE COMMITTEE

A Resolution in support of the Central Midlands Council of Governments' pursuit of grant funding from the Department of Defense - Mr. Malinowski moved, seconded

RICHLAND COUNTY ADMINISTRATION

2020 Hampton Street, Suite 4069 Columbia, SC 29204 803-576-2050



Agenda Briefing

Prepared by:	Sandra Hay	Sandra Haynes		1	Directo	r
Department:	Animal Serv	vices	Division: A		Anin	nal Care
Date Prepared:	November	November 16, 2022			Date:	December 15, 2022
Legal Review	Patrick Wri	Patrick Wright via email			ite:	November 28, 2022
Budget Review	Abhijit Des	Abhijit Deshpande via email			ite:	November 30, 2022
Finance Review	Stacey Ham	Stacey Hamm via email			ite:	November 28, 2022
Approved for consider	proved for consideration: Assistant County Administrator			Aric	A Jense	en, AICP
Meeting/Committee	Administ	Administration & Finance				
Subject	Intergov	ernmental Agreement Tov	vn of Ea	asto	ver	

RECOMMENDED/REQUESTED ACTION:

Staff recommends the approval of the intergovernmental agreement with the Town of Eastover. This intergovernmental will replace the agreement previously entered into with the Town for animal care services.

services.	•		•	-		
Request for Counci	l Reconsiderat	tion: X y	'es			

FIDUCIARY:

Are funds allocated in the department's current fiscal year budget?	Yes	\boxtimes	No
If not, is a budget amendment necessary?	Yes	\boxtimes	No

ADDITIONAL FISCAL/BUDGETARY MATTERS TO CONSIDER:

Currently, there are no funds explicitly dedicated to the budget for the intergovernmental agreement. An amendment is not necessary to carry out the duties associated with the intergovernmental agreement.

Applicable department/grant key and object codes: 1100306200 526800

OFFICE OF PROCUREMENT & CONTRACTING FEEDBACK:

Not applicable.

COUNTY ATTORNEY'S OFFICE FEEDBACK/POSSIBLE AREA(S) OF LEGAL EXPOSURE:

There are no legal concerns regarding this matter.

REGULATORY COMPLIANCE:

None applicable

MOTION OF ORIGIN:

There is no associated Council motion of origin.

Council Member	
Meeting	
Date	

STRATEGIC & GENERATIVE DISCUSSION:

The Town of Eastover wishes to enter into a new agreement with the County to provide animal care and control services to the citizens of the Town. The Town desires to provide uniformity of animal control regulations in the best interest of its citizenry's health, safety, and general welfare. The agreement will allow Richland County Animal Care officers to continue to enforce in the Town of Eastover

To continue with best practices, the Town shall adopt Chapter 5 of the Richland County Code of Ordinances within sixty (60) days of signing the new agreement; this allows Animal Care officers to enforce and issue citations under Chapter 5 of the Richland County Code of Ordinances. The approval of this request will positively impact the Town's citizens by providing the same level of service as the citizens of the County, thereby fostering good governance through collaboration with other governments (reference Strategic Plan Goal 1, Objective 1.5). The approval of this agreement will foster positive public relationships with our neighboring municipality.

Council previously entered into an agreement with the Town of Eastover on February 7, 2012. This request does not require an ordinance amendment.

If this request is denied, Animal Care will no longer provide services to the Town of Eastover.

ADDITIONAL COMMENTS FOR CONSIDERATION:

ATTACHMENTS:

- 1. Intergovernmental agreement
- 2. Cost of services provided to the Town for previous years
- 3. Council regular session meeting minutes of February 7, 2012

STATE OF SOUTH CAROLINA) RICHLAND COUNTY)	INTERGOVERNMENTAL AGREEMENT (Animal Care)
THIS AGREEMENT entered into t	s day of, 2022, is
by and between Richland County (hereinaf	the "County") and the Town of Eastover
(hereinafter the "Town").	

RECITALS

WHEREAS, the County and the Town mutually entered into an agreement dated February 21, 2012, for animal care services within the Town; and

WHEREAS, the Town continues to desire the services of the County Animal Care Department for all animal care services; and

WHEREAS, the County is willing to provide the Town said animal care services; and WHEREAS, the parties desire to execute a new agreement for animal care services.

NOW, THEREFORE, it is mutually agreed by and between the parties hereto as follows:

1. The Animal Care Department of the County shall provide such services to secure the enforcement and uniformity of animal control regulations within the Town in compliance with the animal control ordinances of the County and in accordance with the laws of the State of South Carolina where applicable.

The County shall provide the same degree, type and level of service as customarily provided to residents of the unincorporated areas of Richland County, which shall include, but not be limited to:

- a) Field services shall include patrolling for stray, injured, nuisance and vicious animals and enforcing the County Animal Care Ordinance to include issuance of violation notices, citations and pet license applications. The County shall be responsible for the investigation and enforcement of animal cruelty, neglect and abandonment of animals. The County shall be responsible for the disposal of deceased animals prepared according to guidelines. The County shall be responsible for public education in the areas of responsible pet ownership.
- b) Licensing of animals of the Town shall be in accordance with the County Ordinance. The County staff shall be responsible for maintaining records, receiving payment

and issuing tags. The County shall retain all payments received for pet licenses within the Town.

- c) Animal Housing/Veterinary Services County shall transport animals to locations contract or designated by the County. The County shall ensure veterinary services for sick or injured animals as set forth in veterinary contract.
- d) Rabies Control The County shall act as agent of the Town in relation to animal bites and rabies testing. Activities include but are not limited to investigation of all reported bites and quarantining of biting animals in pursuit to the Department of Health and Environmental Services of South Carolina guidelines and performing of such duties as necessary to prepare and deliver animals for rabies testing.
- 2. The Town shall, within sixty (60) days after signing this Agreement, adopt the current Richland County Animal Care Ordinance, and hereby agrees to timely adopt all subsequent amendments thereto.
- 3. In any and all instances where an ordinance of the Town conflicts, restrains or is unreasonably burdensome to the enforcement of the Richland County Animal Care ordinance adopted by the Town, the adopted animal care ordinances shall take precedence. It is hereby declared to be the intent of the parties to give the County exclusive authority regarding the enforcement of such regulations within the territorial limits of the Town.
- 4. This Agreement shall commence on the date set forth above and shall continue unless terminated by either party upon such party giving six months written notice to the other party of its intent to terminate this agreement.
- 5. This Agreement may be amended, modified or changed only upon the written agreement between the County Council for Richland County and the Town Council for Eastover.
- 6. The County shall continue to assess, levy, and collect property taxes from the residents of that portion of the Town of Eastover which lies within the boundaries of Richland County for the above services. Such assessment and levy shall not exceed that which is assessed and levied on property in the unincorporated areas of Richland County. The taxes generated by such assessment and levy shall be designated as an offset to the costs of providing these services and shall constitute the compensation to the County for the undertaking of these services.
- 7. This agreement, including all requirements and details outlined in the above paragraphs, shall apply ONLY to that portion of the Town of Eastover which lies within the

geographical boundaries of Richland County.

IN WITNESS WHEREOF, the parties have executed this Agreement as of the day and year first above written.

WITNESSES:	RICHLAND COUNTY
	By: Overture Walker, Richland County Council Chairperson
	TOWN OF EASTOVER
	By:

	FY 17/18	FY 18/19	FY 19/20	FY 20/21
Complaints Received	45	45	31	20
No. of Animals Picked up	34	29	10	10
Number of Days Held	169	181	42	40
Total paid for housing	\$2,366.00	\$4,344.00	\$1,008.00	\$960.00
Emergency Veterinary Services	\$0.00	\$0.00	\$0.00	\$0.00
Taxes Paid by the Town of Eastover	\$57,877.70	\$57,031.44	\$53,945.75	\$56,308.76

^{*}The number of animals picked up includes cats and dogs.

Richland County Council Regular Session Tuesday, February 7, 2012 Page Five

- Rezoning a portion of TMS numbers 09309-03-07/08/09/10 from General Commercial to Residential Multi-Family, Medium Density
- Town of Eastover Animal Care Intergovernmental Agreement
- An Ordinance Amending the Fiscal Year 2011-2012 General Fund Annual Budget to appropriate \$29,2003 of General Fund Undesignated Fund Balance to the Treasurer's Office for the purchase of a new AS400 computer system [FIRST READING]
- An Ordinance Amending the Fiscal Year 2011-2012 General Fund Annual Budget to appropriate \$30,803 of General Fund Undesignated Fund Balance to the Auditor's Office for the purchase of a new AS400 computer system and printers [FIRST READING]
- An Ordinance Amending the Fiscal Year 2011-2012 General Fund Annual Budget to appropriate \$45,500 of General Fund Undesignated Fund Balance to the Auditor's Office for the printing of tax bills and software updates [FIRST READING]
- An Ordinance Amending the Richland County Code of Ordinances; Chapter 16, Licenses and Miscellaneous Business Regulations; Article I, In General; Section 16-7, Deductions, Exemptions, Charitable Organizations, and Determination of Classification; so as to allow the deduction of Interstate Commerce Income from Gross Income [FIRST READING]
- An Ordinance to repeal Ordinance Number 055-08HR in its entirety, and to ensure that businesses are not harmed by such repeal [FIRST READING]
- Credentialing System Equipment Project
- Curtiss-Wright Hangar
- Forensic Laboratory Enhancement Grant—Sheriff's Department
- RCSD Entry Deputy Pay Increase FY12

Ms. Hutchinson moved, seconded by Ms. Dickerson, to approve the consent items. The vote in favor was unanimous.

THIRD READING

An Ordinance Amending the Richland County Code of Ordinances; Chapter 5, Animals and Fowl, so as to clarify sections dealing with authority of officers, conditions of

RICHLAND COUNTY ADMINISTRATION

2020 Hampton Street, Suite 4069 Columbia, SC 29204 803-576-2050



Informational Agenda Briefing

Prepared by:	Lori J. Thomas		Title):	Assistant County Administrator	
Department:	Administrat	tion	Division:		:	
Date Prepared:	November	7, 2022	Meeting Date:		g Date:	November 17, 2022
Approved for consideration: County Administrate		County Administrator		Lec	nardo B	rown, MBA, CPM
Meeting/Committee	Meeting/Committee Administration and Finance					
Subject:	Reporting for Outside Entities Receiving Fiscal Support from Richland County					

BACKGROUND:

During the fiscal 2023 budget process, Councilmember Bill Malinowski, District 2, made the following motion at the June 7, 2022 Regular Session Council meeting:

"Any agency receiving funds from Richland County must provide an accounting for those funds prior to a request for funds in the next fiscal year budget."

At present, Richland County provides funding from different sources (including pass-through state and federal grants, conservation, neighborhood improvement, hospitality tax, accommodations tax, discretionary funds and lump sum awards) to over 100 entities.

CURRENT STANDARD

Each of the County's internal programs that award funds has some form of required reporting (please see attachments); for those that are part of a federal or state award, the requirements of those applicable programs are imposed. The exceptions to these are awards to entities in support of a State agency for services provided in Richland County (Columbia Area Mental Health) or those based upon collections of specific revenue sources (Lexington Richland Area Drug Abuse Council) in which the non-profit publishes their own audited financial reports (https://www.flipsnack.com/lradac/fy21-annual-report.html).

RECOMMENDATIONS

Staff recognizes there is a wide range of reporting requirements based on the numerous programs the County offers. Additionally, the Community Impact Grant Committee will be considering new methodology and processes for awarding what has historically composed the discretionary grant and lump sum awards to organizations. As modifications as considered, the Committee may consider reporting processes and compliance as a part of their recommendations.

Staff recommends that this item be deferred and revisited for changes to the reports to become more consistent, streamlined, and standardized following recommendations from the Community Impact Grant Committee to the full Council in the spring of 2023.

As always, staff stands ready to support Council in their efforts to assist all Richland County citizens.

ATTACHMENTS:

- 1. Discretionary Mid-Year Report
- 2. Discretionary Final Report
- 3. Conservation Report
- 4. Hospitality Tax Mid Year Report
- 5. Hospitality Tax Final Report
- 6. Accommodations Tax Mid-Year Report
- 7. Accommodations Tax Final Report





Discretionary Grant Mid-Year Financial Report

Due: January 31, 2023 - for grant funds expended July 1 – December 31, 2022.

Organization:			
Contact:			
Phone:	Email:		
grant funds were spent p • If your program/event er of the Mid-Year Report.	rior to December 31, 2022. Ided prior to January 1, 2023	complete and submit this form 3, you must submit a Discretio Tinal Report Form once your process.	nary Grant Final Report in lieu
FY22 DISCRETIONARY GRA	ANT MID-YEAR FINANC	CIAL ACTIVITY	
\$ Amount of County must equal the total of amount attachment to this report.		spent between July 1 and Deceritemized list of expenditures	
\$ Amount of FY23 D 31, 2022. Reminder that all Cour and the amount drawn down by I	ity grant funds must be spen		
REQUIRED ATTACHMENTS	<u>S</u>		
Grant Expenses List - Pleas expense purpose, and date paid. and December 31, 2022.		grant expenditures that inclumized list of all Discretionary	
Copies of valid invoices and list. Proof of payment is a copy grant expenses must tie to expense	of a cancelled check, bank s		
Failure to produce completed, ac	curate reports may result in	withholding of future grant all	ocations.
ORGANIZATION SIGNATUI Provide signature of the Authorizattachments.		ation, verifying accuracy of ab	ove statements and
Name		Title	
Signature		Date	

For questions, please call Matiah Pough, Grants Manager at 803.576.5459.

Richland County Budget and Grants Management P.O. Box 192 Columbia, SC 29202 Fax: 803.576.2138 Email: grantsmgmt@richlandcountysc.gov



FY23 Discretionary Grant Final Report

Funds Received July 1, 2022 – June 30, 2023

Organization:			
Contact:			
Phone:	Email:		
Project Name:			
Grant Amount: \$	Total Cost of Project: \$		
Project Dates:			
•	low. You may add as many extra lines as needed in Reports should not be hand-written.	order to giv	ve a
Please describe the effect of this	he project as stated in your original application?s program on the community. If you answered no, s lease also describe the population served by includin hics.)	tate any pr	=
2. Describe the outcomes of the	e project. Describe the evaluation practices used in	measuring 1	the program.
	artnerships associated with this program. Please sta nerships with organizations located within Richland	-	

REQUIRED ATTACHMENTS	
Grant Expenses List - Attach an itemized	d list of expenditures not included in the Mid-Year report that
includes vendor name, amount, expense pur	pose, and date paid.
a cancelled check, bank statement showing a	yment for each grant expenditure. Proof of payment is a copy of a cleared check or credit card receipt. All grant expenses must tie et. All expenditures should match up to payment requests and
Samples of acknowledgement of Richland	nd County's support.
ORGANIZATION SIGNATURE:	
Provide signature of official within organizati completed, accurate reports may result in wi	ion, verifying accuracy of above statements. Failure to produce ithholding of future grant allocations.
Name	Title
Signature	Date

For questions, please call Matiah Pough, Grants Manager at 803.576.5459.

Richland County Budget and Grants Management P.O. Box 192 Columbia, SC 29202 Fax 803.576.2138 Email grantsmgmt@richlandcountysc.gov



Conservation Grants Program Final Report

Grant Number:	
Organization:	
Project Name:	
 Provide a summary of work completed under this grant. Submit photos electronically o completed project. 	f
2. List actual expenditures by category.	
3. List each source of match, amount and type (cash, donated labor, materials, etc.)	
1. Provide a copy of any written or digital materials produced as a result of this grant.	
5. How was RCCC acknowledged for this project?	
Submitted by: Date:	
Conserving Richland County's Natural and Historic Legacy	



2020 Hampton Street • Room 3063A Columbia, SC 29204 (803) 576-2083

Conservation Grants Program Quarterly Report

☐ October 10, 2022 ☐ January 9, 2023 ☐ April 10, 2023
Grant Number:
Organization:
Project Name:
1. Description of work accomplished: (Include brief narrative description of project activities, % activities complete); Submit photos electronically.
2. What problems have you encountered?
3. County expenditures to date; match documented to date
4. Timeline for remainder of work
Submitted by: Date:

Conserving Richland County's Natural and Historic Legacy



FY23 Hospitality Tax Grant Mid-Year Financial Report

Due: January 31, 2023 for grant funds expended July 1 – December 31, 2022.

Organi	zation:		
Contact	:		
Phone:	Email:		_
•	Agencies receiving FY23 H-tax funds must compwere spent prior to December 31, 2022. If your program/event ended prior to January 1, 2 the Mid-Year Report.	plete and submit this form even if no FY23 H-tax grant fur 2023, you must submit a Hospitality Tax Final Report in line Final Report Form once your program is complete. TIVITY	
		reen July 1 and December 31, 2022. This number must edd list of expenditures that is a required attachment to the	
Remind		m Richland County between July 1 and December 31, 202 and 30, 2023. The amount spent by December 31, 2022 and 5ch.	
Gra	purpose, and date paid. Grantees must submit an	of grant expenditures that includes vendor name, amount itemized list of all H-tax expenses between July 1 and De	
paymen		each item in the itemized H-tax Expenditure list. Proof howing a cleared check or credit card receipt. All grant ex	
Failure	to produce completed, accurate reports may result	t in withholding of future grant allocations.	
ORGAI Provide attachm		nization, verifying accuracy of above statements and	
	Name	Title	
	Signature	Date	

For questions, please call Matiah Pough, Grants Manager at 803.576.5459.

Richland County Budget and Grants Management P.O. Box 192 Columbia, SC 29202 Fax: 803.576.2238 Email: grantsmgmt@richlandcountysc.gov



Hospitality Tax Grant Final Report Form

Attachment 5

Funds Received FY2023: July 1, 2022 – June 30, 2023

Organization:	
Contact:	
Phone: Email:	
Project Name:	
Grant Amount: \$ Project Dates:	
Please answer the questions below. You may add as many extra lines as needed in order to give concise answer. Reports should not be hand written.	a complete, yet
PROJECT OUTCOMES 1. Were you able to complete the project as stated in your original application?Yes Describe project success and state any problems you encountered.	No
2. How has this project increased tourism and visitation to unincorporated Richland County?	
3. Provide a detailed description of how your organization serves the citizens of unincorporated (Transportation, education programs, recreation, discounted programs, etc.)	Richland County
4. Describe how your project worked with businesses that collect Hospitality Tax in unincorporat (Any area outside the city limits of Columbia, Forest Acres, Arcadia Lakes and Blythewood).	ted Richland County
5. Briefly describe the marketing efforts to promote your program. Be sure to include how you re tourists.	eached out to
6. How did your organization determine the attendance figures (see below)? Describe methods or and tourism numbers. Describe methods for determining meal and overnight numbers. If you had ata, please attach or email to grantsmgmt@richlandcountysc.gov.	-

PROJECT BUDGET DATA:

Provide two years of financial data for the project(s) outlined in your application even if you did not receive H-Tax funding in the previous fiscal year. If FY23 is your first program year, mark the FY22 column with N/A.

		FY 2021-2022	FY 2022-2023
1	Total Amount of Expenditures (total cost of producing program in		
	which you applied for)		
2	Amount of Richland County H-Tax Grant		
3	Amount funded by H-Tax from other jurisdictions (City, Forest Acres,		
	Lexington, etc.)		
4	Total amount of other sponsorships, donations and grants towards the		
	project outlined in the grant not counting H-Tax funding listed above.		
5	Total amount of sales income generated by project outlined in the		
	grant (ticket sales, product sales, etc.)		
6	Total cash income generated by the project outlined in the grant (add		
	lines 2, 3, 4, and 5 to get total cash income)		
7	Value of in-kind donations towards the project outlined in the grant		
8	Total income for the project outlined in the grant (add lines 6 and 7)		

TOURISM DATA:

Provide two years of attendance and tourism data for the project(s) outlined in your application even if you did not receive H-Tax funding in the previous fiscal year. If FY23 is your first program year, mark the FY22 column with N/A.

	The state of the s	1		•
		<u> </u>	FY 2021-2022	FY 2022-2023
9	Total number of hotel rooms/overnight stays booked as a			
	result of your program/event			
10	Total number of meals generated by the program/event			
11	Total tourists (those who traveled from outside the County)			
12	Total attending from unincorporated Richland County (including Eastover and Richland County portion of Irmo)			
13	Percentage of attendees for the project(s) outlined in your application from unincorporated areas of Richland County (including Eastover and Richland County portion of Irmo)			
14	Total attending from incorporated Richland County (includes City of Columbia, Forest Acres, Arcadia Lakes and Blythewood)			
15	Percentage of attendees for the project(s) outlined in your application from incorporated areas of Richland County (includes City of Columbia, Forest Acres, Arcadia Lakes and Blythewood)			
16	Total Attendance (Add lines 11, 12, and 14)			

1	-		_					×	_	_			-	-	-	•	_					_		-	-
П	к	• 1		н	Ш	ш	н	d	-		•	Δ	ч			Δ	C	н	41	W	ш	-	N		٠.

Grant Expenses - Attach an itemized list of expenditures not included in the Mid-Year report that includes vendename, amount, expense purpose, and date paid.	or
Copies of valid invoices and proof of payment for each grant expenditure. Proof of payment is a copy of a cancelled check, bank statement showing a cleared check or credit card receipt. All grant expenses must tie to experoutlined in the application budget. All expenditures should match up to payment requests and original grant budget.	
Samples of acknowledgement of Richland County's support.	

ORGANIZATION SIGNATURE: Provide signature of official within organization, verifying accuracy of above statements. Failure to produce completed, accurate reports may result in withholding of future grant allocations. Name Title

For questions, please call Matiah Pough, Grants Manager at 803.576.5459.

Signature

Richland County Budget and Grants Management P.O. Box 192 Columbia, SC 29202 Fax: 803.576.2138 Email: grantsmgmt@richlandcountysc.gov

Date

Attachment 6



Signature

Accommodations Tax Grant Mid-Year Financial Report Due: January 31, 2023 for grant funds expended July 1 – December 31, 2022.

Organization	:
Contact:	
	Email:
• If you lieu of	eies receiving FY23 A-Tax funds must complete and submit this form even if no FY23 A-Tax grant funds spent prior to December 31, 2022. r program/event ended prior to January 1, 2023, you must submit an Accommodations Tax Final Report in the Mid-Year Report. ammatic information will be collected on the Final Report Form once your program is complete.
FY22 A-TAX	GRANT MID-YEAR FINANCIAL ACTIVITY
	Amount of County A-Tax funds spent between July 1 and December 31, 2022. This number must equal mount of expenses listed on your itemized list of expenditures that is a required attachment to this
Reminder that	Amount of FY22 A-Tax funds requested from Richland County between July 1 and December 31, 2022. all County grant funds must be spent by June 30, 2023. The amount spent by December 31, 2022 and the down by December 31 do not have to match.
REQUIRED	<u>ATTACHMENTS</u>
	penses List- Please attach an itemized list of grant expenditures that includes vendor name, amount, see, and date paid. Grantees must submit an itemized list of all A-Tax expenses between July 1 and 2022.
payment is a c	valid invoices <u>and</u> proof of payment for each item in the itemized A-Tax Expenditure list. Proof of copy of a cancelled check, bank statement showing a cleared check or credit card receipt. All grant expenses outlined in the application budget.
Failure to prod	duce completed, accurate reports may result in withholding of future grant allocations.
ORGANIZA' Provide signat attachments.	FION SIGNATURE: cure of the Authorizing Official within organization, verifying accuracy of above statements and
Name	Title

For questions, please call Matiah Pough, Grants Manager at 803.576.5459.

Date

Richland County Budget and Grants Management P.O. Box 192 Columbia, SC 29202 Fax: 803.576.2138 Email: grantsmgmt@richlandcountysc.gov





Accommodations Tax Grant Final Report Form

Funds Received FY July 1, 2022 – June 30, 2023

Due: July 31, 2023

Organization:	
Contact:	
Phone:	Email:
Project Name:	
Grant Amount: \$	Project Dates:
Please answer the questions below. You ma concise answer. Reports should not be hand	ay add as many extra lines as needed in order to give a complete, yet d-written.
PROJECT OUTCOMES 1. Were you able to complete the project as a second state any problem in the project success and state and project success and state s	stated in your original application?YesNo ems you encountered.
2. How has this project increased tourism and	d visitation to Richland County, especially in the unincorporated areas?
3. Describe how your project worked with bu	usinesses that collect A-Tax in unincorporated Richland County.
4. Briefly describe the marketing efforts to pi	romote your program. Be sure to include how you reached out to tourists.
	ndance figures (see below)? Describe methods of tracking attendance and determining meals and overnight numbers. If you have zip code summary orichlandcountysc.gov.

PROJECT SUMMARY DATA:

Provide two years of financial data for the project(s) outlined in your application even if you did not receive A-Tax funding in the previous fiscal year. If FY23 is your first program year, mark the FY22 column with N/A.

		FY 2021-2022	FY 2022-2023
1	Total Amount of Expenditures (total cost of producing program in		
	which you applied for)		
2	Amount funded by Richland Co. A-Tax		
3	Amount funded by A-Tax from other jurisdictions		
4	Amount funded from all other sources (grants, sponsors,		
	donations for the project in which you applied for not including A-		
	Tax funds received)		
5	Amount of income generated from the program in which you		
	applied (food/beverage sales, ticket sales, etc.)		
6	Total Cash Income Generated (Add lines 2, 3, 4, and 5)		
7	Value of In-kind Donations for the project outlined in the		
	grant (please provide back-up detail)		
8	Total Revenue (Add lines 6 and 7)	_	

TOURISM DATA:

Provide two years of attendance and tourism data for the project(s) outlined in your application even if you did not receive A-Tax funding in the previous fiscal year. If FY23 is your first program year, mark the FY22 column with N/A.

		FY 2021-2022	FY 2022-2023
9	Total number of hotel rooms/overnight stays booked as a		
	result of your program/event		
10	Total tourists (those who traveled from outside the County)		
11	Total attending from unincorporated Richland County		
	(including Eastover and Richland County portion of Irmo)		
12	Percentage of attendees for the project(s) outlined in your		
	application from unincorporated areas of Richland County		
	(including Eastover and Richland County portion of Irmo)		
13	Total attending from incorporated Richland County (includes		
	City of Columbia, Forest Acres, Arcadia Lakes and		
	Blythewood)		
14	Percentage of attendees for the project(s) outlined in your		
	application from incorporated areas of Richland County		
	(includes City of Columbia, Forest Acres, Arcadia Lakes and		
	Blythewood)		
15	Total Attendance (Add lines 10, 11, and 13)		

REQUIRED ATTACHMENTS

Grant Expenses List - Attach an itemized list of expenditures not included in the Mid-Year report that includes vendor name, amount, expense purpose, and date paid.
Copies of valid invoices and proof of payment for each grant expenditure. Proof of payment is a copy of a cancelled check, bank statement showing a cleared check or credit card receipt. All grant expenses must tie to expense outlined in the application budget. All expenditures should match up to payment requests and original grant budget.
Samples of acknowledgement of Richland County's support.

ORGANIZATION SIGNATURE: Provide signature of official within organization, verifying accuracy of above statements. Failure to produce completed, accurate reports may result in withholding of future grant allocations. Name Title

Signature

For questions, please call Matiah Pough, Grants Manager at 803.576.5459.

Date

Richland County Budget and Grants Management P.O. Box 192 Columbia, SC 29202 Fax: 803.576.2138 Email: grantsmgmt@richlandcountysc.gov