

Transportation Penny Advisory Committee Meeting

Monday, February 26, 2018 at 5:30 PM 4th Floor Conference Room 2020 Hampton Street, Columbia SC 29202

Meeting Agenda

1. <u>Call to Order</u> Mr. Derrick Huggins

2. Approval of Minutes (Pg 2-6) Mr. Derrick Huggins

• November 27, 2017

3. Public Comment

4. Office of Small Business Opportunities Update (Pg 7-13) Ms. Angela McCallum

5. Transportation Program Update (Pg 14-24)

Dr. John Thompson Mr. David Beaty

- Preconstruction Update
- Construction Update
- Council Approvals
- Miscellaneous

6. The Comet Program Update (Pages 25-31)

Ms. Ann August

- 7. Other Business
 - Next Scheduled Meeting: March 26, 2018 2020 Hampton Street
- 8. Adjournment



Transportation Penny Advisory Committee November 27, 2017 – 5:30 PM 4th Floor Conference Room 2020 Hampton Street, Columbia 29204

COMMITTEE MEMBERS PRESENT: Virginia Sanders, Frank Anderson, Murray Coleman, Brian Colclough, Lee Mashburn, Rick Mohn, Malcolm Gordge, Jennifer Paolucci, Karim Johnson, Tiajuanna "Tia" Evans, Jack Oliver, and Phillip Simoneaux

OTHERS PRESENT: Michelle Onley, Angela McCallum, Tony Edwards, Shawn Salley, Michelle Rosenthal, and Jamelle Ellis

COUNCIL MEMBERS: Paul Livingston and Calvin "Chip" Jackson

CALL TO ORDER – Mr. Phillip Simoneaux called the meeting to order at 5:30 PM

<u>PUBLIC COMMENT</u> – Mr. Lewis Kirk with the Gills Creek Watershed Association spoke regarding the Gills Creek Greenway.

Mr. Beaty stated the agreement for the Gills Creek Greenway is scheduled to be taken up by City Council at their next meeting. Once it has been approved it will come back to Richland County. The agreement states Richland County will construct the greenway and the City of Columbia will accept the greenway and maintain it. Preliminary design has been done. There have been 2 public meetings. Concept design and concept estimates have been completed.

OFFICE OF SMALL BUSINESS OPPORTUNITIES UPDATE

<u>Executive Summary:</u> This report is submitted pursuant to Ordinance(s) 049-13HR and 058-16HR to ensure that the OSBO team provides support to the County to ensure that the SLBE community has equal opportunity to participate in County contracts for all six (6) Industry Categories: Construction Services, Professional Services, Non-Professional Services, Engineering Services, Architectural Services and Wholesale Operations.

Purpose: 1. Ongoing Ordinance Management; 2. Improve Methodology; and 3. New Methodology

<u>Problem Statement:</u> 1. Some certified firms have never been awarded a contract; 2. Incentives need to be established to encourage enrollment and re-certification

An additional employee has been added to the Cross Function Team. Every 1st, 3rd and 4th Tuesday, Transportation, Procurement, and OSBO meet.

Charts detailing the SLBE Certification Program Overview; Contract Participation: Jan. 1, 2012 – Nov. 20, 2017; SLBE Certification by Ethnicity; SLBE Certification by Gender and OSBO Workshop: Nov. 15. 2017 were presented to the

committee.

Manager's Assessment resulted in the following Action(s):

- 1. Hired Business Development Coordinator (Michelle Rosenthal)
- 2. OBSO Workshop for SLBE Community
- 3. Define Goal Setting Pay Items and Descriptions per NAICS Code
- 4. OSBO Website Redesign

Ms. McCallum stated under the SLBE Program firms are certified for 2 years. Once they meet their anniversary date, they have to be re-certified to ensure they are still eligible to receive contract work as an SLBE.

Ms. McCallum stated once the firms meet their SLBE goals they are allowed to solicit other firms to participate in the job, which are the uncertified firms that receive payments. The OSBO Office is encouraging the firms that once they reach their goals to continue working with the SLBEs.

Dr. Ellis stated in the past the office has not done as good of a job as they could have in listing all of the contracts available countywide.

Mr. C. Jackson stated it would important to segregate the participation of the firms for Transportation Projects and Countywide/General contracts since the Penny Projects have great participation.

Ms. Paolucci inquired if the SLBE Office is funded by the Penny.

Mr. Livingston responded that 50% of the funding is from the Penny and 50% is from the General Fund.

Mr. N. Jackson stated he believes the only figures that need to be presented to the TPAC committee are those that deal with the Penny Projects since those are the matters the committee are to oversee.

TRANSPORTATION PROGRAM UPDATE

a. Preconstruction Update

- <u>Clemson Road:</u> Plans are 99% Complete. Right of Way Certificate is complete, Utility Agreements complete (except for City of Columbia). Pending resolution of City of Columbia utility issue, design of waterline will then take approximately 3 months, which is now determining start of construction.
- <u>Atlas Road:</u> Addressing comments from 95% Complete Plan review. Right of Way acquisition nearly complete. Anticipate advertising for construction in 2nd Quarter of 2018
- <u>Southeast Richland Neighborhood:</u> Submitted 95% Complete plans to SCDOT and OET is addressing comments. Right of Way acquisition underway nearly complete, 2 tracts remaining. Anticipate advertising for construction in 2nd Quarter of 2018.
- Greene Street Phase 2: Design remains at approximately 95% complete. Right of Way acquisition continues, which is anticipated to be complete late 2nd Quarter of 2018. Anticipate advertising for construction in 3rd Quarter of 2018.
- <u>Blythewood Road Widening:</u> Anticipate 65% complete plans from OET in December.
- <u>Broad River Road Widening:</u> OET contract approved by Council, anticipate further design work beginning in December.

- <u>3 Major Intersections:</u> 70% Plans submitted to SCDOT for review for Garners Ferry/Harmon, North Springs/Harrington, and Screaming Eagle/Percival. Anticipate beginning Right-of-Way acquisition in February 2018.
- Resurfacing Package N (24 roads) and Sidewalk Package S7 (Marion Street, Bratton Street and Grand Street: Projects have been advertised and construction is anticipated to begin in early 2018.

b. <u>Construction Update</u>

- <u>Shop Road Extension Phase I:</u> The contractor continues work on the bottomless culvert. Clearing and grubbing, ditch installation, and building of sediment ponds continues.
- North Main Street Widening: SCE&G's duct bank is 80% complete. The Joint Use Duct Bank is 30% complete. Sewer rehabilitation is 70% complete. Water relocation is 45% complete.
- <u>3 Rivers Greenway:</u> Construction is underway. 4,000' out of a total of 15,000' of concrete pathway has been constructed. There has been some concern that building the boardwalk will prohibit people from having access to the river and people not having a place to sit on the rocks. The design of the boardwalk is such that the boardwalk will be 8 10' and will tall enough to allow a person to carry a kayak over their head.
- Resurfacing Package K (8 roads) and Resurfacing Package H (115 roads): Are anticipated to be complete by the end of November.

c. Council Approvals

- Right of Way acquisition on Farrow/Pisgah resulting in project to begin construction in early 2018
- First reading in the amount of \$240 million and 2nd reading in the amount of \$250 million for the Transportation Program
- Atlas Road tracts for condemnation
- Broad River Road design contract for OET to prepare final construction plans
- Three Rivers Greenway agreement with Riverbanks Zoo concerning location of buildings
- Mitigation Credit sales for the Hulon Lane Roadway Improvement project
- Resurfacing Package 1 construction cost change

d. Miscellaneous

- Shared-Use Pathways (SUP): Multiple projects have 10' wide concrete pathways to accommodate bicyclists and pedestrians. SCDOT has indicated they will only maintain pathways on roadway widening projects only. Richland County to determine path forward on other projects with pathways (Alpine, Polo)
- <u>City of Columbia Utility Issue:</u> Richland County and City of Columbia continue to discuss financial responsibility of relocating City utilities placed by permission within current Right of Way.

How to stay within the referendum amount:

- Bring more money into the program; an additional \$30 million has been brought into the program
- Reduce project size by eliminating projects or reduce the scope of the project

Ms. Sanders expressed her concern with the bond issue not coming before the committee prior to it being taken up by Council. She stated she believes the committee needs to meet prior to Council taking this up at their December 5th meeting to discuss the bond issue.

Mr. C. Jackson stated he was in agreement with them committee meeting. He further stated that Council will be meeting again prior to action being taken on this matter. There is a March deadline to activate the bond in order for the County to go through the required process to secure the bond.

Ms. Sanders stated if we are going to make this committee be what is should be and operate in the way it should operate then you should do it the right way because there are people out there depending on the committee.

Mr. C. Jackson stated he hoped the committee members got the understanding that Council solicits their support and if any of them feel it is an adversarial role he hopes they reconsider that because it concerns him. His understanding of the purpose of the committee is to be an advocate for what the County is trying to accomplish. And advocate by providing strong recommendation, but at the same time once the decisions have been made to spread the positive method of those results. Council and the committee both serve the citizens and we are in this together.

Ms. Sanders stated she believes we should have good communications with your Council representatives, but also have good communications with the citizens.

Mr. Beaty stated for 3 years the program, at Council's direction, has been developing the program and planning to bond \$250 million. Where the projects are currently we can spend approximately \$100 million per year for the next 3 years. Of course, there are pros and cons to bonding. The penny is presently bringing in approximately \$60 million per year with \$15 million going to the buses. Therefore, if Council decides not to bond approximately \$45 million could be used on projects per year. If Council were not to bond, there are enough active contacts and work on the street that it would greatly inhibit new projects going to construction in 2018, which would be a negative. A positive would be that we would not have to pay interest.

<u>THE COMET PROGRAM UPDATE</u> – Ms. August stated they have received 74 resumes for the Executive Director position. The search committee is going through those and will make a decision within the next month or two.

She stated they have run a statistical analysis to assist with deciding what to do once the penny ends. They are looking at how many hours of service can be put on the street with the amount of money they receive. They utilize \$15 - \$17 million per year, which means they will run out of money before the end of the 22 years because there is a cap on the amount of money they will receive in that period of time. Of the funds they have received the majority has gone to purchase new vehicles. There were operating buses that were 15 years old when the average useful life of a bus is 12 years, which meant the buses were breaking down frequently. This year 33 new buses were received at a cost of over \$500,000 per bus. The buses each have Wifi, USB ports and cameras. The DART program received 22 new vehicles. They are in the process of securing new fare boxes.

- Securing new fare boxes for buses
- Restructuring Routes 15 and 5; Adding a shelter near Wal-Mart on Forest Drive
- #45 Bus addition of Greenlawn Drive
- Started COMET Academy
- Ridership has increased since July
- Blythewood ridership is fluctuating
- Soda Cap Connector Community based rides (League of Women Voters, Hyatt Place, Library, and Junior League have ridden); will help to decide on hours of service
- Working with Palmetto Health on a program to shuttle people from the Palmetto Richland to Palmetto Baptist

- Debuted COMET commercial
- National Transit Association has requested the COMET to submit the Soda Cap Connector information

Ms. August stated the next agenda packet will include the economic input the buses provide. People look at them as just providing transit services, but they are actually an employer.

- \$5 million COMET employees (Richland Co.)
- \$9 million COMET employees (Lexington Co.)
- There is a need for greater services to provide employees in the Midlands with transportation options

OTHER BUSINESS

• Next Scheduled Meeting: January 22, 2018 – 2020 Hampton Street

ADJOURN - The meeting adjourned at approximately 7:01 PM

OSBO Manager's Report February 26

2018

TPAC Report

Control #: OSBOR1 Date: 2/23/2018

RICHLAND COUNTY OFFICE OF SMALL BUSINESS OPPORTUNITY

1. Executive Summary:

This report is submitted pursuant to Ordinance (s) 049-13HR and 058-16HR to ensure that the OSBO team provides support to the County to ensure that the SLBE community has equal opportunity to participate in County contracts for all six (6) Industry Categories.

Primary Industry Category									
Construction	Professional	Non-Professional	Engineering Services	Architectural	Wholesale				
Services	Services	Services		Services	Operations				

2. Purpose and Problem Statement

Purpose:

1. Ongoing Ordinance Management 2. Improve Methodology 3. New Methodology

Contemporary Problem Statement:

- 1. Business development need to be established for SLBE community
- 2. Incentives need to be established to encourage enrollment and re-certification

3. Office of the Small Business Opportunity Cross Functional Team

*New members

	Team Matrix								
Name	Department	Title							
Dr. Jamelle Ellis	CGS/OSBO	Director serving as an Advisor							
Dr. John Thompson	Transportation	Director serving as an Advisor							
Angela McCallum	OSBO	Manager							
Michelle Rosenthal	OSBO	Business Development Coordinator							
Melissa Watts	OSBO	Financial Resources Coordinator							
Cheryl Cook	OSBO	Certification & Compliance Specialist							
Jennifer Wladischkin	Procurement	Assistant Director of Procurement							
Yolanda Davis	Procurement	Contract Specialist							
Tony Edwards	Transportation	Acting Director of Transportation							
Alicia Pearson	Transportation	Senior Accountant							
Shawn Salley	Transportation	Construction Manager							
Nathaniel Miller*	Transportation	Contract & Budget Manager							



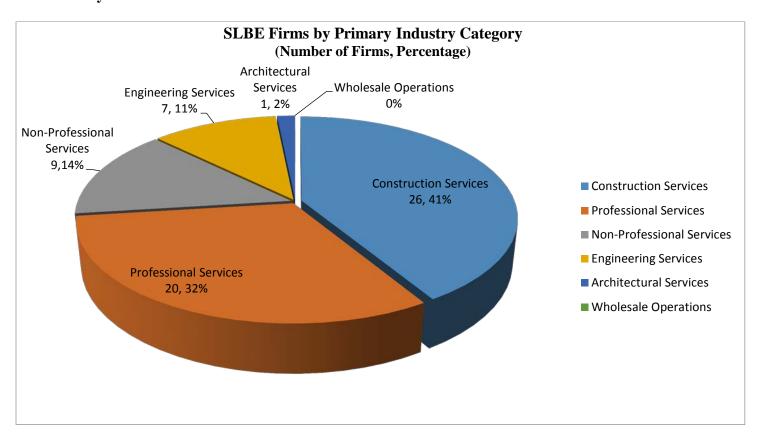
Control #: OSBOR2 Date: 11/22/2017

Date. 11/22/2017

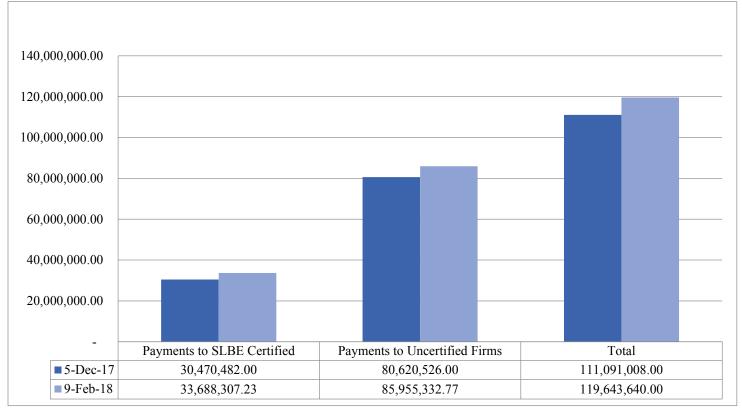
RICHLAND COUNTY OFFICE OF SMALL BUSINESS OPPORTUNITY

Control #: OSBOR1 Date: 2/23/2018

4. Analysis:



Contract Participation: January 1, 2012-February 9, 2018*



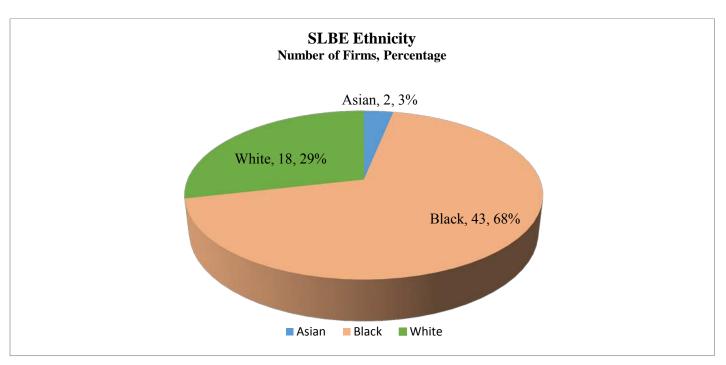
^{*}Payments to Uncertified Firms – Include Prime contractors

Control #: OSBOR2

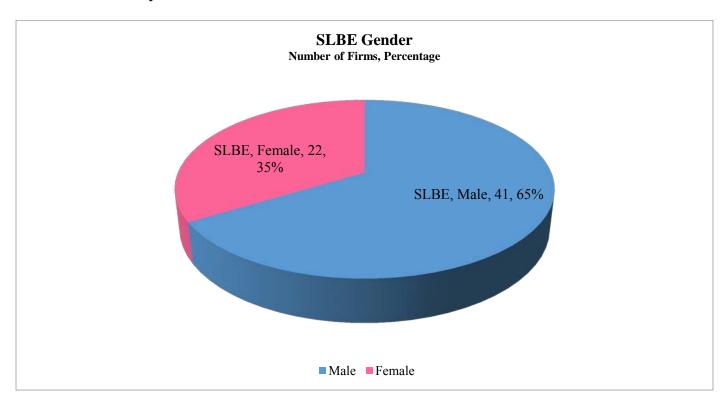
Date: 11/22/2017

RICHLAND COUNTY OFFICE OF SMALL BUSINESS OPPORTUNITY

SLBE Certification by Ethnicity



SLBE Certification by Gender



Control #: OSBOR2 Date: 11/22/2017

RICHLAND COUNTY OFFICE OF SMALL BUSINESS OPPORTUNITY

Control #: OSBOR1 Date: 2/23/2018

5. Manager's Assessment resulted in the following Action:

- **Manager:** Focus on Collaboration on Training and Business Development for the SLBE community
 - i. Partnership Collaboration: Emphasis on Training
 - Office of Business Opportunity, OBO
 - SCDOT, Disadvantage Business Enterprise, DBE
 - South Carolina Office of Small Minorities, SCOSM
 - South Carolina Small Business Development Center, SCSBDC
 - South Carolina Business One Stop, SCBOS
 - Small Business Administration, SBA
 - 1 Million Cups
 - Columbia Chambers
 - ii. Developing OSBO office Standard Operator Procedures

Business Development

- i. OSBO Website Highlights
- ii. Highlighted Articles
 - Richland County Renaissance
 - Residents Provide Input, Ask Questions at Richland Renaissance Community Meeting
 - Columbia Place Mall Roll Out
 - Columbia Chamber's "Chamber Conversations"
 - Business Owners Reminded to Renew Business License
 - Firm's Featured Stories
 - Professional Residential & Commercial Services, LLC-District 2
 - Mizzell & Associates, LLC District 6
- iii. Post a forecast of upcoming skilled based workshops on website, Workshops & Events
 - Mentor Program
 - Dirt Road Workshops
 - Industry Standard
 - Nine (9) Month Series
 - Workshop Schedule Release, February 28
 - Workshop Start date, March 28 (Tentatively-Pending Mentor's schedule)
 - Mike Armstrong, Mentor In discussion
 - Other Candidates Contacted to Serve as Mentors
 - McClam & Associates
 - The Lane Construction Corporation
 - Midland Technical College
 - Tri-County Technical College
 - Internal Workshops
 - Bid Express
 - Small Business Compliance and Legal Issues
 - Contract Compliance Payment Reporting (B2G)

Control # Date: 11/

Control #: OSBOR2 Date: 11/22/2017

RICHLAND COUNTY OFFICE OF SMALL BUSINESS OPPORTUNITY

External Workshops

- Resume Building Richland County Public Library (RCPL)
- Find & Keep the RIGHT Employees Willis HR Advisory Group

Control #: OSBOR1

Date: 2/23/2018

- Sales and Use Tax Seminars SC Department of Revenue
- Tax Workshop (Free) SC Department of Revenue
- Literature
 - 21 Strategies For Becoming a Wealthy Entrepreneur
 - · Recommended by RCPL

• Financial Resources Coordinator

- i. Consulting with B2GNow Engineer (On Going)
 - Establish best practice of NAICS codes structure to more accurately capture capabilities of B2GNOW software resulting in simulating specific project requirements
 - Identified utilization feature in B2Gnow that will standardize the goal setting process, eliminate redundancy in data entry, and increase accuracy in payment reporting
- ii. Revised Contract to comply to Ordinance 049-13HR and 029-14HR
 - Ordinance 049-13HR, Division7, Small Business Enterprise Procurement Requirements (c) Definitions, Centralized Bidder Registration System (CBR), from here forward known as B2Gnow
 - Ordinance 049-13HR, Sect. 2-640, Program Objectives and General Responsibilities
 - Payments made to prime and subcontractors will be entered for the month in which the work was completed and verified as prompt payment if applicable
 - Ordinance 029-14HR, Division 9: Sect. 2-648 Prompt Payment
 - (a) Performance by a prime contractor in accordance with the provisions of its Richland County contract entitles prime contractor to enter payment from the county in a prompt manner
 - Prime Contractors and Subcontractors will be required to register and confirm payments into CBR/B2GNow as a condition of engaging in business with the County
 - Collaborated with Procurement to revise contract to comply to ordinances
 - 049-13HR and 029-14HR
 - Provided Workshop, Contract Compliance Payment Reporting
 - Communicated to firms of ordinance compliance
 - Communicated to Project Development Team, PDT of ordinance compliance

iii. SLBE Contract Provisions of Solicitations

- Created a listings of Procurement and Transportation, on website, <u>Contract</u>
 <u>Opportunities</u>
- Created Bid Express on OSBO website, Bid Express

Control #: OSBOR2 Date: 11/22/2017

Control #: OSBOR1 Date: 2/23/2018

RICHLAND COUNTY OFFICE OF SMALL BUSINESS OPPORTUNITY

Certification & Compliance

- i. Projects
 - Completed B2GNow software maintenance
 - Synced B2GNow and SLBE Directory
 - Decreased the SLBEs requiring re-certification number (from 22 to 4)
 - Completing flow charts and written procedures
 - Streamlining the SLBE certification process via B2GNow
 - Setting up proficient reporting parameters via B2GNow
 - Added Industry Categories
 - Certification January 15- February 15
 - Certified four (4) new firms
 - Re-certified two (2) existing
 - Identified six (10) firms as candidates for reinstatement of certification using the Renaissance project as an incentive.
 - Developing a strategies to increase SLBE County Certifications
- ii. Incentives for Certification
 - Utilizing the Renaissance project as an incentive to restore accreditation to the SLBE Certification Program,
 - Soliciting the SLBE re-certification (3-9 months pass certification date - no longer in B2GNow) candidates
 - Utilizing genetic letter for recruitment for recertification
 - Focusing on certifying businesses in Columbia Place Mall

5. Transportation Program Update

Pre-Construction Update

- Clemson Road: Plans are 99% Complete, Right of Way Certificate is complete, Utility Agreements complete (except for City of Columbia). The PDT was authorized to start the design of the City of Columbia waterline which will take approximately 3 months at which point construction authorization may be requested of SCDOT. Tentative advertisement scheduled for July 2018.
- <u>Atlas Road:</u> Addressing comments from 95% Complete Plan review. Right of Way acquisition nearly complete. Anticipate advertising for construction in Q2 2018, dependent upon Railroad permits and City of Columbia utility designs.
- <u>Southeast Richland Neighborhood:</u> Submitted 95% Complete plans to SCDOT and OET is addressing comments. Right of Way acquisition underway nearly complete, 2 tracts remaining pending a legal agreement approval from County staff. Anticipate advertising for construction in Q2 2018.
- <u>Greene Street Phase 2:</u> Design is approximately 99% complete. Right of Way acquisition continues, which is anticipated to be complete late Q2 2018. Anticipate advertising for construction in Q3 2018.
- <u>Blythewood Road Widening:</u> Received 65% complete plans from OET in early January and submitted to SCDOT.
- <u>Broad River Road Widening:</u> OET contract approved by Council, design work pending County Finance encumbering funds.
- <u>3 Major Intersections:</u> 70% Plans submitted to SCDOT for review for Garner Ferry/Harmon, North Springs/Harrington, and Screaming Eagle/Percival. Comments received 1-12-18 and OET addressing comments. Anticipate beginning R/W acquisition in QA2 2018.
- Resurfacing Package N (24 roads) and Sidewalk Package S7 (Marion Street, Bratton Street, and Grand Street): Sidewalk Package S7 received a satisfactory bid but award to the contractor is pending County Finance encumbering funds. Resurfacing Package N did not receive favorable bids and therefore has been recommended for rejection.

Construction Update

- Shop Road Extension Phase 1 Work on the floorless culvert is nearing completion. It is expected that the contractor will begin the concrete paving in late January in an effort to meet an interim deadline of March 31. 2018 to provide access to China Jushi.
- North Main Street Widening SCE&G's duct bank is 80% complete. The Joint Use Duct Bank is 40% complete. Sewer rehabilitation is 75% complete. Water relocation is 50% complete.
- <u>3 Rivers Greenway</u> Construction is underway. 10,000' out of a total of 15,000' of concrete pathway has been constructed. Work has begun on the boardwalks.
- Resurfacing Package K (8 roads) and Resurfacing Package H (115 roads) are complete.

Council Approvals

- Council approved bonding in the amount of \$250 Million for the Transportation Program
- Atlas Road tracts for condemnation
- Revising the termini for Blythewood Road to the original referendum termini (I-77 to Syrup Mill Road)

Miscellaneous

- <u>Shared-Use Pathways (SUP) Multiple projects have 10' wide concrete pathways to accommodate bicyclists and pedestrians. SCDOT has indicated they will only maintain pathways on roadway widening projects only. Richland County to determine path forward on other projects with pathways (Alpine, Polo).</u>
- <u>City of Columbia Utility Issue</u> It has been determined that Richland County Transportation Program will fund 100% of the City of Columbia utility relocations associated with the Program.
- Widenings Cost Estimates Above Referendum Amounts PDT staff presented to the Transportation Ad Hoc Committee options for modifying the Widenings category to adjust or defer projects such that the total cost is within the referendum amount. A further presentation to full Council is recommended in order to further develop a portion of the widenings.



	ROADWAY PROJECTS (Referendum Total = \$656M)	REFERENDUM	CURRENT	OUTSIDE FUNDING/	VARIANCE	EXPENDED TO	*PHASE
	WIDENINGS		ESTIMATE	REIMBURSEMENTS		DATE	
		\$ 29,860,800 \$	29,860,800	\$ - 9	- \$	18,159,871	CO
		\$ 23,400,000 \$	19,603,193	\$ 980,000 \$, ., ,		RW
	<u> </u>	\$ 4,000,000 \$	4,000,000				RW CO
		\$ 35,400,000 \$ \$ - \$		\$ 23,751,673 \$ \$ 1,800,000 \$			
		\$ 16,700,000 \$	40,203,471				PE
		\$ 33,100,000 \$	60,182,081	\$ - 9			PE
		\$ 17,600,000 \$	41,770,632	\$ - 9	, , ,,,,,,,,,,,,,,,,,,,,,,,,,,,,,,,,,,,		RW
	5	\$ 18,200,000 \$ \$ 8,000,000 \$	40,032,789 10,431,591	\$ - S	,,,,,,,,,,,,,,,,,,,,,,,,,,,,,,,,,,,,,,,		PE PE
		\$ 29,000,000 \$	39,708,413				PE
		\$ 26,600,000 \$	-,,	\$ - 9	()))		NS
		\$ 6,100,000 \$		\$ - 9			NS
	<u> </u>	\$ 12,800,000 \$ \$ 21,000,000 \$	15,975,711 26,186,650	\$ - S	(-, -, , ,		NS NS
	Total Widenings		454,345,755		, , ,		NO
	INTERSECTION IMPROVEMENTS	·	10 1,0 10,1 00	,,	(110)110)=10-) 1		
		\$ 3,500,000 \$		\$ - 9	(, ,		
TS.		\$ 3,700,000 \$	1,308,979	_	-,, ,		
PROJECTS		\$ 3,600,000 \$ \$ 1,800,000 \$	2,244,299 2,017,045	\$ - S			RW Complete
õ	Summit Pkwy and Summit Ridge Rd.	\$ 500,000 \$		\$ - 3	, , , , ,		
	Kennerly Rd. & Coogler Rd./Steeple Ridge Rd.	\$ 1,900,000 \$	2,980,112	\$ - 9	(1,080,112) \$	2,447,655	
¥		\$ 3,600,000 \$		\$ - 9	-,,,		Complete
ROADWAY		\$ 2,600,000 \$ \$ 5,100,000 \$	14,929,152	\$ - S			Complete RW
A		\$ 2,000,000 \$		\$ - 3			PE
RO	North Main St / Monticello Rd (constructed with N. Main Widening)	\$ - \$	-	\$ - 9	- \$	405	CO
		\$ 3,000,000 \$	-	\$ - 9	, , , , , , , , , , , , , , , , , , , ,		CO
	1	\$ 2,600,000 \$ \$ 2,000,000 \$	1,034,070 976,332		,,		PE PE
		\$ 2,000,000 \$ \$ 1,000,000 \$,	\$ - S			PE PE
	Total Intersection Improvements	, , , , , , , , , , , , , , , , , , , ,	, ,	\$ - 9			
	SPECIAL PROJECTS						
		\$ 4,000,000 \$	4,000,000	\$ - 9			
	Innovista 1 (Greene St. Phase 1) Innovista 2 (Greene St. Phase 2)	\$ 50,000,000 \$	18,544,418 28,095,980	\$ - \$ -	\$ - \$		RW
	Innovista 3 (Williams St.)	\$	3,359,602		\$		NS
	Shop Road Extension Phase 1	\$ 71,800,000	32,824,162	¢ 2.750.505	\$	12,406,663	CO
	Shop Road Extension Phase 2	\$ 71,000,000	42,734,403	\$ -	\$	· -	NS
	14 11 1411 15	4 1 500 000 4	4 = 0 0 0 0 0				
	,	\$ 4,500,000 \$ \$ 5,000,000 \$	4,500,000	\$ - 5	,		NS NS
	Commerce Drive Improvements	\$ 5,000,000 \$	5,000,000	\$ - 9	- \$	-	NS
	Commerce Drive Improvements	\$ 5,000,000 \$ \$ 63,000,000 \$	5,000,000 63,000,000	•	- \$ 5 180,000 \$	1,624,987	
	Commerce Drive Improvements Neighborhood Improvement Projects Total Special Projects INTERCHANGE (I-20 / Broad River Road)	\$ 5,000,000 \$ \$ 63,000,000 \$ \$ 198,300,000 \$ \$ 52,500,000 \$	5,000,000 63,000,000 202,058,565 52,500,000	\$ 180,000 \$ \$ 3,938,565 \$ \$ - \$	5 - \$ 5 180,000 \$ 6 180,000 \$ 6 - \$	1,624,987 36,645,399	NS Various NS
	Commerce Drive Improvements Neighborhood Improvement Projects Total Special Projects INTERCHANGE (I-20 / Broad River Road) DIRT ROAD PAVING	\$ 5,000,000 \$ 63,000,000 \$ 198,300,000 \$ 52,500,000 \$ 45,000,000 \$	5,000,000 63,000,000 202,058,565 52,500,000 45,000,000	\$ 180,000 \$ 180,000 \$ 3,938,565 \$ \$ - \$ \$ \$	- \$ 180,000 \$ 180,000 \$ - \$ \$ - \$ \$ - \$ \$ - \$	1,624,987 36,645,399 5 - 9,703,350	NS Various NS Various
	Commerce Drive Improvements Neighborhood Improvement Projects Total Special Projects INTERCHANGE (I-20 / Broad River Road) DIRT ROAD PAVING RESURFACING	\$ 5,000,000 \$ 63,000,000 \$ 198,300,000 \$ 52,500,000 \$ 45,000,000 \$ 40,000,000 \$	5,000,000 63,000,000 202,058,565 52,500,000 45,000,000 41,400,000	\$ 180,000 \$ 180,000 \$ 3,938,565 \$ \$ - \$ \$ \$ \$ 1,400,000 \$ \$	- \$ 180,000 \$ 180,000 \$ - \$ 5 - \$ 5 - \$ 5 - \$	1,624,987 36,645,399 3 9,703,350 13,735,499	NS Various NS
	Commerce Drive Improvements Neighborhood Improvement Projects Total Special Projects INTERCHANGE (I-20 / Broad River Road) DIRT ROAD PAVING RESURFACING PROGRAM (traffic studies / plans / mitigation bank)	\$ 5,000,000 \$ 63,000,000 \$ 198,300,000 \$ 52,500,000 \$ 45,000,000 \$	5,000,000 63,000,000 202,058,565 52,500,000 45,000,000	\$ 180,000 \$ 180,000 \$ 3,938,565 \$ \$ - \$ \$ \$ \$ 1,400,000 \$ \$ \$ 1,400,000 \$ \$ \$ - \$ \$ \$ \$ \$ \$ \$ \$ \$ \$ \$ \$ \$ \$	5 - \$ 180,000 \$ 6 180,000 \$ - \$ 5 - \$ 6 - \$ 6 (7,985,392) \$	1,624,987 36,645,399 36,645,399 3 - 4 9,703,350 13,735,499 9,545,236	NS Various NS Various Various
	Commerce Drive Improvements Neighborhood Improvement Projects Total Special Projects INTERCHANGE (I-20 / Broad River Road) DIRT ROAD PAVING RESURFACING PROGRAM (traffic studies / plans / mitigation bank)	\$ 5,000,000 \$ 63,000,000 \$ 198,300,000 \$ 52,500,000 \$ 45,000,000 \$ 40,000,000 \$ 1,559,844 \$	5,000,000 63,000,000 202,058,565 52,500,000 45,000,000 41,400,000 9,545,236 841,204,132	\$ 180,000 \$ 180,000 \$ 3,938,565 \$ 5 5 5 5 5 5 5 5 5 5 5 5 5 5 5 5 5	5 - \$ 180,000 \$ 6 180,000 \$ - \$ 5 - \$ 6 - \$ 6 (7,985,392) \$	1,624,987 36,645,399 9,703,350 13,735,499 9,545,236 148,367,933	NS Various NS Various Various
	Commerce Drive Improvements Neighborhood Improvement Projects Total Special Projects INTERCHANGE (I-20 / Broad River Road) DIRT ROAD PAVING RESURFACING PROGRAM (traffic studies / plans / mitigation bank)	\$ 5,000,000 \$ 63,000,000 \$ 198,300,000 \$ 52,500,000 \$ 45,000,000 \$ 40,000,000 \$ 1,559,844 \$	5,000,000 63,000,000 202,058,565 52,500,000 45,000,000 41,400,000 9,545,236 841,204,132 CURRENT	\$ 180,000 \$ 180,000 \$ 3,938,565 \$ \$ - \$ \$ \$ 1,400,000 \$ \$ \$ 31,870,238 \$ \$ OUTSIDE FUNDING /	5 - \$ 180,000 \$ 6 180,000 \$ - \$ 5 - \$ 6 - \$ 6 (7,985,392) \$	36,645,399 36,645,399 3 9,703,350 13,735,499 9,545,236 148,367,933 EXPENDED TO	NS Various NS Various Various
	Commerce Drive Improvements Neighborhood Improvement Projects Total Special Projects INTERCHANGE (I-20 / Broad River Road) DIRT ROAD PAVING RESURFACING PROGRAM (traffic studies / plans / mitigation bank) TOTAL ROADWAY PROJECTS	\$ 5,000,000 \$ 63,000,000 \$ 198,300,000 \$ 52,500,000 \$ 45,000,000 \$ 40,000,000 \$ 1,559,844 \$ 656,020,644 \$	5,000,000 63,000,000 202,058,565 52,500,000 45,000,000 41,400,000 9,545,236 841,204,132	\$ 180,000 \$ 180,000 \$ 3,938,565 \$ 5 5 5 5 5 5 5 5 5 5 5 5 5 5 5 5 5	5 - \$ 180,000 \$ 6 180,000 \$ 7 - \$ 7	1,624,987 36,645,399 9,703,350 13,735,499 9,545,236 148,367,933	NS Various NS Various Various
	Commerce Drive Improvements Neighborhood Improvement Projects Total Special Projects INTERCHANGE (I-20 / Broad River Road) DIRT ROAD PAVING RESURFACING PROGRAM (traffic studies / plans / mitigation bank) TOTAL ROADWAY PROJECTS BIKE/PED/GREENWAY (Referendum Total = \$80.9M) GREENWAY PROJECTS Three Rivers Greenway Extension 1	\$ 5,000,000 \$ 63,000,000 \$ 198,300,000 \$ \$ 52,500,000 \$ 45,000,000 \$ 40,000,000 \$ 1,559,844 \$ 656,020,644 \$ \$ \$ REFERENDUM	5,000,000 63,000,000 202,058,565 52,500,000 45,000,000 41,400,000 9,545,236 841,204,132 CURRENT ESTIMATE	\$ 180,000 \$ 3,938,565 \$ - 5 \$ 1,400,000 \$ \$ 1,400,000 \$ \$ - 5 \$ 31,870,238 \$ OUTSIDE FUNDING / REIMBURSEMENTS	5 - \$ 180,000 \$ 180,000 \$ - \$ 5 - \$ 6 - \$ 6 - \$ 7 - \$	1,624,987 36,645,399 9,703,350 13,735,499 9,545,236 148,367,933 EXPENDED TO DATE 2,091,912	NS Various NS Various Various - *PHASE
TS	Commerce Drive Improvements Neighborhood Improvement Projects Total Special Projects INTERCHANGE (I-20 / Broad River Road) DIRT ROAD PAVING RESURFACING PROGRAM (traffic studies / plans / mitigation bank) TOTAL ROADWAY PROJECTS BIKE/PED/GREENWAY (Referendum Total = \$80.9M) GREENWAY PROJECTS Three Rivers Greenway Extension 1 Lincoln Tunnel Greenway	\$ 5,000,000 \$ 63,000,000 \$ 198,300,000 \$ 52,500,000 \$ 45,000,000 \$ 1,559,844 \$ 656,020,644 \$ \$ REFERENDUM	5,000,000 63,000,000 202,058,565 52,500,000 45,000,000 41,400,000 9,545,236 841,204,132 CURRENT ESTIMATE 7,902,242 1,513,822	\$ 180,000 \$ 3,938,565 \$	5 - \$ 180,000 \$ 180,000 \$ 5 - \$ 5 - \$ 6 - \$ 6 - \$ 6 - \$ 7 -	1,624,987 36,645,399 9,703,350 13,735,499 9,545,236 148,367,933 EXPENDED TO DATE 2,091,912 1,469,050	NS Various NS Various Various *PHASE CO Complete
ECTS	Commerce Drive Improvements Neighborhood Improvement Projects Total Special Projects INTERCHANGE (I-20 / Broad River Road) DIRT ROAD PAVING RESURFACING PROGRAM (traffic studies / plans / mitigation bank) TOTAL ROADWAY PROJECTS BIKE/PED/GREENWAY (Referendum Total = \$80.9M) GREENWAY PROJECTS Three Rivers Greenway Extension 1 Lincoln Tunnel Greenway Gills Creek A (Lake Katherine to Congaree)	\$ 5,000,000 \$ 63,000,000 \$ 198,300,000 \$ \$ 52,500,000 \$ \$ 45,000,000 \$ \$ 40,000,000 \$ \$ 1,559,844 \$ 656,020,644 \$ \$ REFERENDUM \$ 7,902,242 \$ 892,739 \$ 2,246,160 \$	5,000,000 63,000,000 202,058,565 52,500,000 45,000,000 41,400,000 9,545,236 841,204,132 CURRENT ESTIMATE 7,902,242 1,513,822 2,246,160	\$ 180,000 \$ 180,000 \$ 3,938,565 \$ 5 5 5 5 5 5 5 5 5 5 5 5 5 5 5 5 5	- \$ 180,000 \$ 180,000 \$ 180,000 \$ 5 - \$ 5 - \$ 5 (7,985,392) \$ VARIANCE	1,624,987 36,645,399 9,703,350 13,735,499 9,545,236 148,367,933 EXPENDED TO DATE 2,091,912 1,469,050 155,047	NS Various NS Various Various *PHASE CO Complete PE
OJECTS	Commerce Drive Improvements Neighborhood Improvement Projects Total Special Projects INTERCHANGE (I-20 / Broad River Road) DIRT ROAD PAVING RESURFACING PROGRAM (traffic studies / plans / mitigation bank) TOTAL ROADWAY PROJECTS BIKE/PED/GREENWAY (Referendum Total = \$80.9M) GREENWAY PROJECTS Three Rivers Greenway Extension 1 Lincoln Tunnel Greenway Gills Creek A (Lake Katherine to Congaree) Smith/Rocky Branch C (Rocky Branch to Harden)	\$ 5,000,000 \$ 63,000,000 \$ 198,300,000 \$ 52,500,000 \$ 45,000,000 \$ 45,000,000 \$ 1,559,844 \$ 656,020,644 \$ \$ REFERENDUM \$ 7,902,242 \$ 892,739 \$ 2,246,160 \$ 901,122 \$	5,000,000 63,000,000 202,058,565 52,500,000 41,400,000 9,545,236 841,204,132 CURRENT ESTIMATE 7,902,242 1,513,822 2,246,160 901,122	\$ 180,000 \$ 3,938,565 \$ \$ - \$ \$ 1,400,000 \$ \$ 1,400,000 \$ \$ - \$ \$ 31,870,238 \$ \$ OUTSIDE FUNDING / REIMBURSEMENTS \$ - \$ \$ 323,680 \$ - \$ \$ \$ - \$ \$	- \$ - \$ - \$ - \$ - \$ - \$ - \$ - \$ - \$ - \$	1,624,987 36,645,399 36,645,399 39,703,350 13,735,499 9,545,236 148,367,933 EXPENDED TO DATE 2,091,912 1,469,050 155,047 1,795	NS Various NS Various Various Various *PHASE CO Complete PE NS
PROJECTS	Commerce Drive Improvements Neighborhood Improvement Projects Total Special Projects INTERCHANGE (I-20 / Broad River Road) DIRT ROAD PAVING RESURFACING PROGRAM (traffic studies / plans / mitigation bank) TOTAL ROADWAY PROJECTS BIKE/PED/GREENWAY (Referendum Total = \$80.9M) GREENWAY PROJECTS Three Rivers Greenway Extension 1 Lincoln Tunnel Greenway Gills Creek A (Lake Katherine to Congaree) Smith/Rocky Branch C (Rocky Branch to Harden) Gills Creek B (Wildcat Creek/Fort Jackson) Smith/Rocky Branch B (Clement Rd to Colonial Dr)	\$ 5,000,000 \$ 63,000,000 \$ 198,300,000 \$ \$ 52,500,000 \$ \$ 45,000,000 \$ \$ 40,000,000 \$ \$ 1,559,844 \$ 656,020,644 \$ \$ REFERENDUM \$ 7,902,242 \$ 892,739 \$ 2,246,160 \$	5,000,000 63,000,000 202,058,565 52,500,000 41,400,000 9,545,236 841,204,132 CURRENT ESTIMATE 7,902,242 1,513,822 2,246,160 901,122	\$ 180,000 \$ 180,000 \$ 3,938,565 \$ 5 5 5 5 5 5 5 5 5 5 5 5 5 5 5 5 5	- \$ 180,000 \$ 180,000 \$ 5 180,	1,624,987 36,645,399 36,645,399 9,703,350 13,735,499 9,545,236 148,367,933 EXPENDED TO DATE 2,091,912 1,469,050 155,047 1,795	NS Various NS Various Various *PHASE CO Complete PE
AY PROJECTS	Commerce Drive Improvements Neighborhood Improvement Projects Total Special Projects INTERCHANGE (I-20 / Broad River Road) DIRT ROAD PAVING RESURFACING PROGRAM (traffic studies / plans / mitigation bank) TOTAL ROADWAY PROJECTS BIKE/PED/GREENWAY (Referendum Total = \$80.9M) GREENWAY PROJECTS Three Rivers Greenway Extension 1 Lincoln Tunnel Greenway Gills Creek A (Lake Katherine to Congaree) Smith/Rocky Branch C (Rocky Branch to Harden) Gills Creek B (Wildcat Creek/Fort Jackson) Smith/Rocky Branch B (Clement Rd to Colonial Dr) Smith/Rocky Branch A (Three Rivers to Clement Rd)	\$ 5,000,000 \$ 63,000,000 \$ 63,000,000 \$ 52,500,000 \$ 45,000,000 \$ 45,000,000 \$ 1,559,844 \$ 656,020,644 \$ \$ REFERENDUM \$ 7,902,242 \$ 892,739 \$ 2,246,160 \$ 901,122 \$ 901,122 \$ 1,415,316 \$ 431,183 \$	5,000,000 63,000,000 202,058,565 52,500,000 45,000,000 41,400,000 9,545,236 841,204,132 CURRENT ESTIMATE 7,902,242 1,513,822 2,246,160 901,122 2,785,897 1,415,316 431,183	\$ 180,000 \$ 3,938,565 \$ \$ - \$ \$ \$ 1,400,000 \$ \$ 31,870,238 \$ \$ 0UTSIDE FUNDING / REIMBURSEMENTS \$ - \$ \$ 323,680 \$ \$ - \$ \$ \$ \$ - \$ \$ \$ \$ - \$ \$ \$ \$ - \$ \$ \$ \$ - \$ \$ \$ \$ - \$ \$ \$ \$ - \$ \$ \$ \$ - \$ \$ \$ \$ - \$ \$ \$ \$ - \$ \$ \$ \$ - \$ \$ \$ \$ - \$ \$ \$ \$ - \$ \$ \$ \$ - \$ \$ \$ \$ - \$ \$ \$ \$ - \$ \$ \$ \$ - \$ \$ \$ \$ - \$ \$ \$ \$ \$ - \$ \$ \$ \$ \$ - \$ \$ \$ \$ \$ - \$ \$ \$ \$ \$ - \$ \$ \$ \$ \$ - \$ \$ \$ \$ \$ \$ - \$ \$ \$ \$ \$ - \$ \$ \$ \$ \$ - \$ \$ \$ \$ \$ - \$ \$ \$ \$ \$ - \$ \$ \$ \$ \$ - \$ \$ \$ \$ \$ - \$ \$ \$ \$ \$ - \$ \$ \$ \$ \$ - \$ \$ \$ \$ \$ - \$ \$ \$ \$ \$ - \$ \$ \$ \$ \$ - \$ \$ \$ \$ \$ - \$ \$ \$ \$ \$ - \$ \$ \$ \$ \$ \$ - \$ \$ \$ \$ \$ \$ - \$ \$ \$ \$ \$ \$ - \$ \$ \$ \$ \$ \$ - \$ \$ \$ \$ \$ \$ - \$ \$ \$ \$ \$ \$ - \$ \$ \$ \$ \$ \$ \$ - \$ \$ \$ \$ \$ \$ - \$ \$ \$ \$ \$ \$ - \$ \$ \$ \$ \$ \$ - \$ \$ \$ \$ \$ \$ - \$ \$ \$ \$ \$ \$ - \$ \$ \$ \$ \$ \$ - \$ \$ \$ \$ \$ \$ - \$ \$ \$ \$ \$ \$ - \$ \$ \$ \$ \$ \$ \$ - \$ \$ \$ \$ \$ \$ \$ - \$ \$ \$ \$ \$ \$ - \$ \$ \$ \$ \$ \$ - \$ \$ \$ \$ \$ \$ - \$ \$ \$ \$ \$ \$ - \$ \$ \$ \$ \$ \$ - \$ \$ \$ \$ \$ \$ \$ - \$ \$ \$ \$ \$ \$ - \$ \$ \$ \$ \$ \$ \$ - \$ \$ \$ \$ \$ \$ - \$ \$ \$ \$ \$ \$ - \$ \$ \$ \$ \$ \$ \$ - \$ \$ \$ \$ \$ \$ \$ - \$ \$ \$ \$ \$ \$ \$ - \$ \$ \$ \$ \$ \$ - \$ \$ \$ \$ \$ \$ - \$ \$ \$ \$ \$ \$ \$ - \$ \$ \$ \$ \$ \$ \$ - \$ \$ \$ \$ \$ \$ \$ \$ - \$ \$ \$ \$ \$ \$ \$ \$ - \$ \$ \$ \$ \$ \$ \$ \$ - \$ \$ \$ \$ \$ \$ \$ \$ \$ - \$ \$ \$ \$ \$ \$ \$ \$ \$ - \$	- \$ - \$ - \$ - \$ - \$ - \$ - \$ - \$ - \$ - \$	1,624,987 36,645,399 9,703,350 13,735,499 9,545,236 148,367,933 EXPENDED TO DATE 2,091,912 1,469,050 155,047 1,795	NS Various NS Various Various *PHASE CO Complete PE NS NS NS
WAY PROJECTS	Commerce Drive Improvements Neighborhood Improvement Projects Total Special Projects INTERCHANGE (I-20 / Broad River Road) DIRT ROAD PAVING RESURFACING PROGRAM (traffic studies / plans / mitigation bank) TOTAL ROADWAY PROJECTS BIKE/PED/GREENWAY (Referendum Total = \$80.9M) GREENWAY PROJECTS Three Rivers Greenway Extension 1 Lincoln Tunnel Greenway Gills Creek A (Lake Katherine to Congaree) Smith/Rocky Branch C (Rocky Branch to Harden) Gills Creek B (Wildcat Creek/Fort Jackson) Smith/Rocky Branch B (Clement Rd to Colonial Dr) Smith/Rocky Branch A (Three Rivers to Clement Rd) Gills Creek North C (Trenholm to Lake Katherine)	\$ 5,000,000 \$ 63,000,000 \$ 63,000,000 \$ 52,500,000 \$ \$ 45,000,000 \$ \$ 45,000,000 \$ \$ 1,559,844 \$ 656,020,644 \$ \$ REFERENDUM \$ 7,902,242 \$ 892,739 \$ 2,246,160 \$ 901,122 \$ 901,122 \$ 2,785,897 \$ 1,415,316 \$ 431,183 \$ 344,667 \$	5,000,000 63,000,000 202,058,565 52,500,000 45,000,000 41,400,000 9,545,236 841,204,132 CURRENT ESTIMATE 7,902,242 1,513,822 2,246,160 901,122 2,785,897 1,415,316 431,183 344,667	\$ 180,000 \$ 3,938,565 \$ - 5 \$ 1,400,000 \$ \$ 3,1,400,000 \$ \$ - 5 \$ \$ 1,400,000 \$ \$ - 5 \$ \$ 31,870,238 \$ \$ - 5 \$ \$ 323,680 \$ \$ - 5 \$ \$ -	- \$ - \$ - \$ - \$ - \$ - \$ - \$ - \$ - \$ - \$	1,624,987 36,645,399 9,703,350 13,735,499 9,545,236 148,367,933 EXPENDED TO DATE 2,091,912 1,469,050 155,047 1,795	NS Various NS Various Various *PHASE CO Complete PE NS NS NS NS
ENWAY PROJECTS	Commerce Drive Improvements Neighborhood Improvement Projects Total Special Projects Total Special Projects Interchange (I-20 / Broad River Road) DIRT ROAD PAVING RESURFACING PROGRAM (traffic studies / plans / mitigation bank) TOTAL ROADWAY PROJECTS BIKE/PED/GREENWAY (Referendum Total = \$80.9M) GREENWAY PROJECTS Three Rivers Greenway Extension 1 Lincoln Tunnel Greenway Gills Creek A (Lake Katherine to Congaree) Smith/Rocky Branch C (Rocky Branch to Harden) Gills Creek B (Wildcat Creek/Fort Jackson) Smith/Rocky Branch B (Clement Rd to Colonial Dr) Smith/Rocky Branch A (Three Rivers to Clement Rd) Gills Creek North C (Trenholm to Lake Katherine) Crane Creek A (Monticello Rd to Three Rivers)	\$ 5,000,000 \$ 63,000,000 \$ 63,000,000 \$ 52,500,000 \$ 52,500,000 \$ 45,000,000 \$ 45,000,000 \$ 7,559,844 \$ 656,020,644 \$ \$ 7,902,242 \$ 892,739 \$ 2,246,160 \$ 901,122 \$ 2,785,897 \$ 1,415,316 \$ 1,415,316 \$ 343,41,637 \$ 344,667 \$ 1,541,816 \$	5,000,000 63,000,000 202,058,565 52,500,000 41,400,000 9,545,236 841,204,132 CURRENT ESTIMATE 7,902,242 1,513,822 2,246,160 901,122 2,785,897 1,415,316 431,183 344,667 1,541,816	\$ 180,000 \$ 3,938,565 \$ \$ - 5 \$ 1,400,000 \$ \$ 31,870,238 \$ OUTSIDE FUNDING / REIMBURSEMENTS \$ 323,680 \$ - 5 \$	- \$ - \$ - \$ - \$ - \$ - \$ - \$ - \$ - \$ - \$	1,624,987 36,645,399 36,645,399 39,703,350 13,735,499 9,545,236 148,367,933 EXPENDED TO DATE 2,091,912 1,469,050 155,047 1,795	NS Various NS Various Various Various *PHASE CO Complete PE NS NS NS NS NS NS NS
REENWAY PROJECTS	Commerce Drive Improvements Neighborhood Improvement Projects Total Special Projects Total Special Projects INTERCHANGE (I-20 / Broad River Road) DIRT ROAD PAVING RESURFACING PROGRAM (traffic studies / plans / mitigation bank) TOTAL ROADWAY PROJECTS BIKE/PED/GREENWAY (Referendum Total = \$80.9M) GREENWAY PROJECTS Three Rivers Greenway Extension 1 Lincoln Tunnel Greenway Gills Creek A (Lake Katherine to Congaree) Smith/Rocky Branch C (Rocky Branch to Harden) Gills Creek B (Wildcat Creek/Fort Jackson) Smith/Rocky Branch B (Clement Rd to Colonial Dr) Smith/Rocky Branch A (Three Rivers to Clement Rd) Gills Creek North C (Trenholm to Lake Katherine) Crane Creek A (Monticello Rd to Three Rivers) Crane Creek B (to Smith Branch)	\$ 5,000,000 \$ 63,000,000 \$ 63,000,000 \$ 52,500,000 \$ \$ 45,000,000 \$ \$ 45,000,000 \$ \$ 1,559,844 \$ 656,020,644 \$ \$ REFERENDUM \$ 7,902,242 \$ 892,739 \$ 2,246,160 \$ 901,122 \$ 901,122 \$ 2,785,897 \$ 1,415,316 \$ 431,183 \$ 344,667 \$	5,000,000 63,000,000 202,058,565 52,500,000 45,000,000 41,400,000 9,545,236 841,204,132 CURRENT ESTIMATE 7,902,242 1,513,822 2,246,160 901,122 2,785,897 1,415,316 431,183 344,667	\$ 180,000 \$ 3,938,565 \$ \$ - 5 \$ 1,400,000 \$ \$ 31,870,238 \$ OUTSIDE FUNDING / REIMBURSEMENTS \$ 323,680 \$ - 5 \$	- \$ 180,000 \$ 180,000 \$ 6 180,000 \$ 6	1,624,987 36,645,399 36,645,399 39,703,350 13,735,499 9,545,236 148,367,933 EXPENDED TO DATE 1,469,050 155,047 1,795	NS Various NS Various Various *PHASE CO Complete PE NS NS NS NS NS
/ GREENWAY	Commerce Drive Improvements Neighborhood Improvement Projects Total Special Projects INTERCHANGE (I-20 / Broad River Road) DIRT ROAD PAVING RESURFACING PROGRAM (traffic studies / plans / mitigation bank) TOTAL ROADWAY PROJECTS BIKE/PED/GREENWAY (Referendum Total = \$80.9M) GREENWAY PROJECTS Three Rivers Greenway Extension 1 Lincoln Tunnel Greenway Gills Creek A (Lake Katherine to Congaree) Smith/Rocky Branch C (Rocky Branch to Harden) Gills Creek B (Wildcat Creek/Fort Jackson) Smith/Rocky Branch B (Clement Rd to Colonial Dr) Smith/Rocky Branch A (Three Rivers to Clement Rd) Gills Creek North C (Trenholm to Lake Katherine) Crane Creek A (Monticello Rd to Three Rivers) Crane Creek B (to Smith Branch) Columbia Mall Greenway Polo Road / Windsor Lake Boulevard Connector	\$ 5,000,000 \$ 63,000,000 \$ 63,000,000 \$ 52,500,000 \$ 52,500,000 \$ 45,000,000 \$ 1,559,844 \$ 656,020,644 \$ \$ REFERENDUM \$ 7,902,242 \$ 892,739 \$ 2,246,160 \$ 901,122 \$ 2,785,897 \$ 1,415,316 \$ 431,183 \$ 431,183 \$ 431,183 \$ 1,541,816 \$ 1,5	5,000,000 63,000,000 63,000,000 202,058,565 52,500,000 45,000,000 41,400,000 9,545,236 841,204,132 CURRENT ESTIMATE 7,902,242 1,513,822 2,246,160 901,122 2,785,897 1,415,316 431,183 344,667 1,541,816 460,315 648,456 385,545	\$ 180,000 \$ 180,000 \$ 3,938,565 \$ \$ - \$ \$ 1,400,000 \$ \$ 31,870,238 \$ \$ 0UTSIDE FUNDING / REIMBURSEMENTS \$ 323,680 \$ \$ - \$ \$ \$ - \$ \$ \$ - \$ \$ \$ - \$ \$ \$ \$	- \$ - \$ - \$ - \$ - \$ - \$ - \$ - \$ - \$ - \$	1,624,987 36,645,399 9,703,350 13,735,499 9,545,236 148,367,933 EXPENDED TO DATE 2,091,912 1,469,050 155,047 1,795	NS Various NS Various Various *PHASE CO Complete PE NS
/ GREENWAY	Commerce Drive Improvements Neighborhood Improvement Projects Total Special Projects INTERCHANGE (I-20 / Broad River Road) DIRT ROAD PAVING RESURFACING PROGRAM (traffic studies / plans / mitigation bank) TOTAL ROADWAY PROJECTS BIKE/PED/GREENWAY (Referendum Total = \$80.9M) GREENWAY PROJECTS Three Rivers Greenway Extension 1 Lincoln Tunnel Greenway Gills Creek A (Lake Katherine to Congaree) Smith/Rocky Branch C (Rocky Branch to Harden) Gills Creek B (Wildcat Creek/Fort Jackson) Smith/Rocky Branch A (Three Rivers to Clement Rd) Gills Creek North C (Trenholm to Lake Katherine) Crane Creek B (to Smith Branch) Columbia Mall Greenway Polo Road / Windsor Lake Boulevard Connector Woodbury / Old Leesburg Connector	\$ 5,000,000 \$ 63,000,000 \$ 198,300,000 \$ 52,500,000 \$ 45,000,000 \$ 45,000,000 \$ 1,559,844 \$ 656,020,644 \$ \$ 7,902,242 \$ 82,246,160 \$ 901,122 \$ 2,785,897 \$ 1,415,316 \$ 401,316 \$ 403,15 \$ 446,67 \$ 1,541,816 \$ 460,315 \$ 445,456 \$ 385,545 \$ 116,217 \$	5,000,000 63,000,000 202,058,565 52,500,000 41,400,000 9,545,236 841,204,132 CURRENT ESTIMATE 7,902,242 1,513,822 2,246,160 901,122 2,785,897 1,415,316 431,183 344,667 1,541,816 460,315 648,456 385,545	\$ 180,000 \$ 3,938,565 \$ \$ - 5 \$ 1,400,000 \$ \$ 31,870,238 \$ \$ OUTSIDE FUNDING / REIMBURSEMENTS \$ 323,680 \$ - 5 \$ \$ - 5 \$ \$ - 5 \$ \$ - 5 \$ \$ - 5 \$ \$ \$ \$	- \$ - 180,000 \$ - 180,000 \$ - 180,000 \$ - 3	1,624,987 36,645,399 36,645,399 37,735,499 37,545,236 48,367,933 EXPENDED TO DATE 2,091,912 1,469,050 155,047 1,795	NS Various NS Various Various Various *PHASE CO Complete PE NS
PED / GREENWAY	Commerce Drive Improvements Neighborhood Improvement Projects Total Special Projects Total Special Projects INTERCHANGE (I-20 / Broad River Road) DIRT ROAD PAVING RESURFACING PROGRAM (traffic studies / plans / mitigation bank) TOTAL ROADWAY PROJECTS BIKE/PED/GREENWAY (Referendum Total = \$80.9M) GREENWAY PROJECTS Three Rivers Greenway Extension 1 Lincoln Tunnel Greenway Gills Creek A (Lake Katherine to Congaree) Smith/Rocky Branch C (Rocky Branch to Harden) Gills Creek B (Wildcat Creek/Fort Jackson) Smith/Rocky Branch B (Clement Rd to Colonial Dr) Smith/Rocky Branch A (Three Rivers to Clement Rd) Gills Creek North C (Trenholm to Lake Katherine) Crane Creek A (Monticello Rd to Three Rivers) Crane Creek B (to Smith Branch) Columbia Mall Greenway Polo Road / Windsor Lake Boulevard Connector Woodbury / Old Leesburg Connector	\$ 5,000,000 \$ 63,000,000 \$ 63,000,000 \$ 198,300,000 \$ 52,500,000 \$ 45,000,000 \$ 45,000,000 \$ 45,000,000 \$ 7,902,242 \$ 656,020,644 \$ 7,902,242 \$ 892,739 \$ 2,246,160 \$ 901,122 \$ 2,785,897 \$ 1,415,316 \$ 431,183 \$ 344,667 \$ 1,541,816 \$ 460,315 \$ 648,456 \$ 385,545 \$ 116,217 \$ 793,908 \$	5,000,000 63,000,000 63,000,000 202,058,565 52,500,000 41,400,000 9,545,236 841,204,132 CURRENT ESTIMATE 7,902,242 1,513,822 2,246,160 901,122 2,785,897 1,415,316 431,183 344,667 1,541,816 460,315 648,456 385,545 116,217 793,908	\$ 180,000 \$ 3,938,565 \$ \$ - 5 \$ 1,400,000 \$ \$ 31,870,238 \$ \$ OUTSIDE FUNDING / REIMBURSEMENTS \$ - 5 \$ 323,680 \$ - 5 \$	- \$ - \$ - \$ - \$ - \$ - \$ - \$ - \$ - \$ - \$	1,624,987 36,645,399 36,645,399 39,703,350 13,735,499 9,545,236 148,367,933 EXPENDED TO DATE 2,091,912 1,469,050 155,047 1,795	NS Various NS Various Various Various *PHASE CO Complete PE NS
PED / GREENWAY	Commerce Drive Improvements Neighborhood Improvement Projects Total Special Projects Total Special Projects INTERCHANGE (I-20 / Broad River Road) DIRT ROAD PAVING RESURFACING PROGRAM (traffic studies / plans / mitigation bank) TOTAL ROADWAY PROJECTS BIKE/PED/GREENWAY (Referendum Total = \$80.9M) GREENWAY PROJECTS Three Rivers Greenway Extension 1 Lincoln Tunnel Greenway Gills Creek A (Lake Katherine to Congaree) Smith/Rocky Branch C (Rocky Branch to Harden) Gills Creek B (Wildcat Creek/Fort Jackson) Smith/Rocky Branch B (Clement Rd to Colonial Dr) Smith/Rocky Branch A (Three Rivers to Clement Rd) Gills Creek North C (Trenholm to Lake Katherine) Crane Creek A (Monticello Rd to Three Rivers) Crane Creek B (to Smith Branch) Columbia Mall Greenway Polo Road / Windsor Lake Boulevard Connector Woodbury / Old Leesburg Connector Crane Creek C (Crane Forest) Dutchman Boulevard Connector	\$ 5,000,000 \$ 63,000,000 \$ 63,000,000 \$ 52,500,000 \$ 52,500,000 \$ 45,000,000 \$ 45,000,000 \$ 7,952,44 \$ 656,020,644 \$ \$ 7,902,242 \$ 8,92,749 \$ 2,246,160 \$ 901,122 \$ 2,785,897 \$ 1,415,316 \$ 431,183 \$ 344,667 \$ 1,415,316 \$ 431,183 \$ 344,667 \$ 5 1,541,616 \$ 460,315 \$ 648,456 \$ 385,545 \$ 116,217 \$ 793,908 \$ 105,196 \$	5,000,000 63,000,000 63,000,000 202,058,565 52,500,000 45,000,000 41,400,000 9,545,236 841,204,132 CURRENT ESTIMATE 7,902,242 1,513,822 2,246,160 901,122 2,785,897 1,415,316 431,183 344,667 1,541,816 460,315 648,456 385,545 116,217 793,908	\$ 180,000 \$ 3,938,565 \$ \$ - 5 \$ 1,400,000 \$ \$ 31,870,238 \$ \$ 0UTSIDE FUNDING / REIMBURSEMENTS S 323,680 \$ - 5 \$ \$ - 5	S	1,624,987 36,645,399 36,645,399 3 9,703,350 13,735,499 9,545,236 148,367,933 EXPENDED TO DATE 1,469,050 155,047 1,795	NS Various NS Various Various Various *PHASE CO Complete PE NS
/ GREENWAY	Commerce Drive Improvements Neighborhood Improvement Projects Total Special Projects INTERCHANGE (I-20 / Broad River Road) DIRT ROAD PAVING RESURFACING PROGRAM (traffic studies / plans / mitigation bank) TOTAL ROADWAY PROJECTS BIKE/PED/GREENWAY (Referendum Total = \$80.9M) GREENWAY PROJECTS Three Rivers Greenway Extension 1 Lincoln Tunnel Greenway Gills Creek A (Lake Katherine to Congaree) Smith/Rocky Branch C (Rocky Branch to Harden) Gills Creek B (Wildcat Creek/Fort Jackson) Smith/Rocky Branch A (Three Rivers to Clement Rd) Gills Creek North C (Trenholm to Lake Katherine) Crane Creek A (Monticello Rd to Three Rivers) Crane Creek B (to Smith Branch) Columbia Mall Greenway Polo Road / Windsor Lake Boulevard Connector Woodbury / Old Leesburg Connector Crane Creek C (Crane Forest) Dutchman Boulevard Connector	\$ 5,000,000 \$ 63,000,000 \$ 63,000,000 \$ 52,500,000 \$ 52,500,000 \$ 45,000,000 \$ 45,000,000 \$ 7,559,844 \$ 656,020,644 \$ \$ 7,902,242 \$ 892,739 \$ 2,246,160 \$ 2,768,897 \$ 1,415,316 \$ 2,785,897 \$ 1,415,316 \$ 431,183 \$ 344,667 \$ 1,5416,67 \$	5,000,000 63,000,000 63,000,000 202,058,565 52,500,000 45,000,000 41,400,000 9,545,236 841,204,132 CURRENT ESTIMATE 7,902,242 1,513,822 2,246,160 901,122 2,785,897 1,415,316 431,183 344,667 1,541,816 460,315 648,456 385,545 116,217 793,908 105,196	\$ 180,000 \$ 180,000 \$ 3,938,565 \$ \$ - 5 \$ 1,400,000 \$ \$ 31,870,238 \$ \$ 1,400,000 \$ \$ - 5 \$ 31,870,238 \$ \$ - 5 \$ \$ 323,680 \$ \$ - 5 \$ \$ \$ - 5 \$	- \$ 180,000 \$ 18	1,624,987 36,645,399 36,645,399 37,735,499 9,545,236 148,367,933 EXPENDED TO DATE 2,091,912 1,469,050 155,047 1,795 3,717,804	NS Various NS Various Various Various *PHASE CO Complete PE NS
PED / GREENWAY	Commerce Drive Improvements Neighborhood Improvement Projects Total Special Projects Total Special Projects Interchange (I-20 / Broad River Road) DIRT ROAD PAVING RESURFACING PROGRAM (traffic studies / plans / mitigation bank) TOTAL ROADWAY PROJECTS BIKE/PED/GREENWAY (Referendum Total = \$80.9M) GREENWAY PROJECTS Three Rivers Greenway Extension 1 Lincoln Tunnel Greenway Gills Creek A (Lake Katherine to Congaree) Smith/Rocky Branch C (Rocky Branch to Harden) Gills Creek B (Wildcat Creek/Fort Jackson) Smith/Rocky Branch B (Clement Rd to Colonial Dr) Smith/Rocky Branch A (Three Rivers to Clement Rd) Gills Creek North C (Trenholm to Lake Katherine) Crane Creek B (to Smith Branch) Columbia Mall Greenway Polo Road / Windsor Lake Boulevard Connector Woodbury / Old Leesburg Connector Crane Creek C (Crane Forest) Dutchman Boulevard Connector	\$ 5,000,000 \$ 63,000,000 \$ 63,000,000 \$ 198,300,000 \$ 52,500,000 \$ 45,000,000 \$ 40,000,000 \$ 1,559,844 \$ 656,020,644 \$ \$ 656,020,644 \$ \$ 7,902,242 \$ 882,739 \$ 2,246,160 \$ 901,122 \$ 2,785,897 \$ 2,246,160 \$ 91,122 \$ 1,415,316 \$ 40,315 \$ 431,183 \$ 344,667 \$ 1,541,816 \$ 460,315 \$ 1,541,816 \$ 460,315 \$ 1,541,816 \$ 1,541,8	5,000,000 63,000,000 63,000,000 202,058,565 52,500,000 41,400,000 9,545,236 841,204,132 CURRENT ESTIMATE 7,902,242 1,513,822 2,246,160 901,122 2,785,897 1,415,316 431,183 344,667 1,541,816 460,315 648,456 385,545 116,217 793,908 105,196 21,591,862 22,208,773 26,926,370	\$ 180,000 \$ 3,938,565 \$ \$ - 5 \$ 1,400,000 \$ \$ 31,870,238 \$ \$ 0UTSIDE FUNDING / REIMBURSEMENTS *** *** *** *** *** *** ***	- \$ - \$ - \$ - \$ - \$ - \$ - \$ - \$ - \$ - \$	1,624,987 36,645,399 36,645,399 37,735,499 37,545,236 37,620 37,735,499 37,735,499 37,745,236 37,745,236 37,77,804 37,77,804 37,77,804	NS Various NS Various Various Various *PHASE CO Complete PE NS
PED / GREENWAY	Commerce Drive Improvements Neighborhood Improvement Projects Total Special Projects Total Special Projects Total Special Projects Interchange (I-20 / Broad River Road) DIRT ROAD PAVING RESURFACING PROGRAM (traffic studies / plans / mitigation bank) TOTAL ROADWAY PROJECTS BIKE/PED/GREENWAY (Referendum Total = \$80.9M) GREENWAY PROJECTS Three Rivers Greenway Extension 1 Lincoln Tunnel Greenway Gills Creek A (Lake Katherine to Congaree) Smith/Rocky Branch C (Rocky Branch to Harden) Gills Creek B (Wildcat Creek/Fort Jackson) Smith/Rocky Branch B (Clement Rd to Colonial Dr) Smith/Rocky Branch A (Three Rivers to Clement Rd) Gills Creek North C (Trenholm to Lake Katherine) Crane Creek B (to Smith Branch) Columbia Mall Greenway Polo Road / Windsor Lake Boulevard Connector Woodbury / Old Leesburg Connector Crane Creek C (Crane Forest) Dutchman Boulevard Connector Total Greenway Projects BIKEWAY PROJECTS PEDESTRIAN IMPROVEMENT PROJECTS	\$ 5,000,000 \$ 63,000,000 \$ 63,000,000 \$ 52,500,000 \$ 52,500,000 \$ 45,000,000 \$ 45,000,000 \$ 7,902,242 \$ 7,902,242 \$ 892,739 \$ 2,246,160 \$ 901,122 \$ 2,785,897 \$ 1,415,316 \$ 344,667 \$ 1,415,316 \$ 431,183 \$ 344,667 \$ 1,541,816 \$ 460,315 \$ 648,456 \$ 15,541,816 \$ 16,5417 \$ 793,908 \$ 105,196 \$ 20,970,779 \$ 22,000,779 \$ 22,000,779 \$ 22,000,779 \$ 22,000,779 \$ 22,000,779 \$ 22,000,779 \$ 22,000,779 \$ 22,000,779 \$ 22,000,779 \$ 22,000,779 \$	5,000,000 63,000,000 63,000,000 202,058,565 52,500,000 41,400,000 41,400,000 9,545,236 841,204,132 CURRENT ESTIMATE 7,902,242 1,513,822 2,246,160 901,122 2,785,897 1,415,316 431,183 344,667 1,541,816 460,315 648,456 385,545 116,247 793,908 105,196 21,591,662 22,008,773 26,926,370 1,133,694	\$ 180,000 \$ 3,938,565 \$ \$ - 5 \$ 1,400,000 \$ \$ 31,870,238 \$ \$ OUTSIDE FUNDING / REIMBURSEMENTS \$ 323,680 \$ - 5 \$ \$ - 5	- \$ 180,000 \$ 18	1,624,987 36,645,399 36,645,399 39,703,350 13,735,499 9,545,236 148,367,933 EXPENDED TO DATE 2,091,912 1,469,050 155,047 1,795 3,717,804 113,255 2,614,368 62,383	NS Various NS Various Various *PHASE CO Complete PE NS
PED / GREENWAY	Commerce Drive Improvements Neighborhood Improvement Projects Total Special Projects Total Special Projects Total Special Projects INTERCHANGE (I-20 / Broad River Road) DIRT ROAD PAVING RESURFACING PROGRAM (traffic studies / plans / mitigation bank) TOTAL ROADWAY PROJECTS BIKE/PED/GREENWAY (Referendum Total = \$80.9M) GREENWAY PROJECTS Three Rivers Greenway Extension 1 Lincoln Tunnel Greenway Gills Creek A (Lake Katherine to Congaree) Smith/Rocky Branch C (Rocky Branch to Harden) Gills Creek B (Wildcat Creek/Fort Jackson) Smith/Rocky Branch B (Clement Rd to Colonial Dr) Smith/Rocky Branch A (Three Rivers to Clement Rd) Gills Creek North C (Trenholm to Lake Katherine) Crane Creek A (Monticello Rd to Three Rivers) Crane Creek B (to Smith Branch) Columbia Mall Greenway Polo Road / Windsor Lake Boulevard Connector Woodbury / Old Leesburg Connector Crane Creek C (Crane Forest) Dutchman Boulevard Connector Total Greenway Projects BIKEWAY PROJECTS SIDEWALK PROJECTS PEDESTRIAN IMPROVEMENT PROJECTS Undesignated	\$ 5,000,000 \$ 63,000,000 \$ 63,000,000 \$ 52,500,000 \$ 52,500,000 \$ 45,000,000 \$ 45,000,000 \$ 45,000,000 \$ 45,000,000 \$ 7,952,44 \$ 656,020,644 \$ \$ 656,020,644 \$ \$ 7,902,242 \$ 2,246,160 \$ 901,122 \$ 2,785,897 \$ 1,415,316 \$ 2,785,897 \$ 1,415,316 \$ 344,667 \$ 1,415,316 \$ 431,183 \$ 344,667 \$ 1,541,816 \$ 460,315 \$ 431,183 \$ 344,667 \$ 1,541,816 \$ 460,315 \$ 548,456 \$ 1,541,816 \$ 1,541,8	5,000,000 63,000,000 63,000,000 202,058,565 52,500,000 45,000,000 41,400,000 9,545,236 841,204,132 CURRENT ESTIMATE 7,902,242 1,513,822 2,246,160 901,122 2,785,897 1,415,316 431,183 344,667 1,541,816 460,315 648,456 385,545 116,217 793,908 105,196 21,591,862 22,008,773 26,926,370 1,133,694	\$ 180,000 \$ 3,938,565 \$	- \$ 180,000 \$ 18	1,624,987 36,645,399 36,645,399 3703,350 13,735,499 9,545,236 148,367,933 EXPENDED TO DATE 2,091,912 1,469,050 155,047 1,795 3,717,804 113,255 2,614,368 62,383	NS Various NS Various Various Various *PHASE CO Complete PE NS
PED / GREENWAY	Commerce Drive Improvements Neighborhood Improvement Projects Total Special Projects Total Special Projects INTERCHANGE (I-20 / Broad River Road) DIRT ROAD PAVING RESURFACING PROGRAM (traffic studies / plans / mitigation bank) TOTAL ROADWAY PROJECTS BIKE/PED/GREENWAY (Referendum Total = \$80.9M) GREENWAY PROJECTS Three Rivers Greenway Extension 1 Lincoln Tunnel Greenway Gills Creek A (Lake Katherine to Congaree) Smith/Rocky Branch C (Rocky Branch to Harden) Gills Creek B (Wildcat Creek/Fort Jackson) Smith/Rocky Branch B (Clement Rd to Colonial Dr) Smith/Rocky Branch A (Three Rivers to Clement Rd) Gills Creek North C (Trenholm to Lake Katherine) Crane Creek A (Monticello Rd to Three Rivers) Crane Creek B (to Smith Branch) Columbia Mall Greenway Polo Road / Windsor Lake Boulevard Connector Woodbury / Old Leesburg Connector Crane Creek C (Crane Forest) Dutchman Boulevard Connector Total Greenway Projects BIKEWAY PROJECTS SIDEWALK PROJECTS PEDESTRIAN IMPROVEMENT PROJECTS Undesignated	\$ 5,000,000 \$ 63,000,000 \$ 63,000,000 \$ 52,500,000 \$ 52,500,000 \$ 45,000,000 \$ 45,000,000 \$ 7,902,242 \$ 7,902,242 \$ 892,739 \$ 2,246,160 \$ 901,122 \$ 2,785,897 \$ 1,415,316 \$ 344,667 \$ 1,415,316 \$ 431,183 \$ 344,667 \$ 1,541,816 \$ 460,315 \$ 648,456 \$ 15,541,816 \$ 16,5417 \$ 793,908 \$ 105,196 \$ 20,970,779 \$ 22,000,779 \$ 22,000,779 \$ 22,000,779 \$ 22,000,779 \$ 22,000,779 \$ 22,000,779 \$ 22,000,779 \$ 22,000,779 \$ 22,000,779 \$ 22,000,779 \$	5,000,000 63,000,000 63,000,000 202,058,565 52,500,000 41,400,000 41,400,000 9,545,236 841,204,132 CURRENT ESTIMATE 7,902,242 1,513,822 2,246,160 901,122 2,785,897 1,415,316 431,183 344,667 1,541,816 460,315 648,456 385,545 116,247 793,908 105,196 21,591,662 22,008,773 26,926,370 1,133,694	\$ 180,000 \$ 3,938,565 \$	- \$ 180,000 \$ 18	1,624,987 36,645,399 36,645,399 9,703,350 13,735,499 9,545,236 148,367,933 EXPENDED TO DATE 2,091,912 1,469,050 155,047 1,795 3,717,804 113,255 2,614,368 62,383	NS Various NS Various Various Various *PHASE CO Complete PE NS
PED / GREENWAY	Commerce Drive Improvements Neighborhood Improvement Projects Total Special Projects INTERCHANGE (I-20 / Broad River Road) DIRT ROAD PAVING RESURFACING PROGRAM (traffic studies / plans / mitigation bank) TOTAL ROADWAY PROJECTS BIKE/PED/GREENWAY (Referendum Total = \$80.9M) GREENWAY PROJECTS Three Rivers Greenway Extension 1 Lincoln Tunnel Greenway Gills Creek A (Lake Katherine to Congaree) Smith/Rocky Branch C (Rocky Branch to Harden) Gills Creek B (Wildcat Creek/Fort Jackson) Smith/Rocky Branch B (Clement Rd to Colonial Dr) Smith/Rocky Branch A (Three Rivers to Clement Rd) Gills Creek North C (Trenholm to Lake Katherine) Crane Creek A (Monticello Rd to Three Rivers) Crane Creek B (to Smith Branch) Columbia Mall Greenway Polo Road / Windsor Lake Boulevard Connector Woodbury / Old Leesburg Connector Crane Creek C (Crane Forest) Dutchman Boulevard Connector Total Greenway Projects BIKEWAY PROJECTS PEDESTRIAN IMPROVEMENT PROJECTS Undesignated TOTAL BIKE / PED / GREENWAY	\$ 5,000,000 \$ 63,000,000 \$ 63,000,000 \$ 52,500,000 \$ 52,500,000 \$ 45,000,000 \$ 45,000,000 \$ 45,000,000 \$ 45,000,000 \$ 7,902,242 \$ 656,020,644 \$ \$ 7,902,242 \$ 2,246,160 \$ 901,122 \$ 2,785,897 \$ 1,415,316 \$ 344,667 \$ 1,415,316 \$ 431,183 \$ 344,667 \$ 1,541,816 \$ 460,315 \$ 648,456 \$ 385,545 \$ 116,217 \$ 793,908 \$ 105,196 \$ 20,970,779 \$ 22,096,773 \$ 26,926,370 \$ 22,836,080 \$ 8,146,354 \$	5,000,000 63,000,000 63,000,000 202,058,565 52,500,000 45,000,000 41,400,000 9,545,236 841,204,132 CURRENT ESTIMATE 7,902,242 1,513,822 2,246,160 901,122 2,785,897 1,415,316 431,183 344,667 1,541,816 460,315 648,456 385,545 116,217 793,908 105,196 21,591,862 22,008,773 26,926,370 1,133,694	\$ 180,000 \$ 3,938,565 \$ \$ - \$ \$ 1,400,000 \$ \$ 3,1,870,238 \$ \$ OUTSIDE FUNDING / REIMBURSEMENTS \$ 323,680 \$ - \$ \$ \$ - \$ \$ \$ - \$ \$ \$ - \$ \$ \$ \$ \$ - \$ \$ \$ \$ - \$ \$ \$ \$ - \$ \$ \$ \$ - \$ \$ \$ \$ - \$ \$ \$ \$ - \$ \$ \$ \$ - \$ \$ \$ \$ - \$ \$ \$ \$ - \$ \$ \$ \$ - \$ \$ \$ \$ - \$ \$ \$ \$ - \$ \$ \$ \$ - \$ \$ \$ \$ - \$ \$ \$ \$ - \$ \$ \$ \$ - \$ \$ \$ \$ - \$ \$ \$ \$ - \$ \$ \$ \$ - \$ \$ \$ \$ \$ - \$ \$ \$ \$ - \$ \$ \$ \$ - \$ \$ \$ \$ - \$ \$ \$ \$ - \$ \$ \$ \$ \$ - \$ \$ \$ \$ \$ - \$ \$ \$ \$ \$ - \$ \$ \$ \$ \$ - \$ \$ \$ \$ \$ - \$ \$ \$ \$ \$ - \$ \$ \$ \$ \$ - \$ \$ \$ \$ \$ - \$ \$ \$ \$ \$ - \$ \$ \$ \$ \$ - \$ \$ \$ \$ \$ - \$ \$ \$ \$ \$ - \$ \$ \$ \$ \$ - \$ \$ \$ \$ \$ - \$ \$ \$ \$ \$ - \$ \$ \$ \$ \$ - \$ \$ \$ \$ \$ - \$ \$ \$ \$ \$ \$ - \$ \$ \$ \$ \$ \$ - \$ \$ \$ \$ \$ \$ - \$ \$ \$ \$ \$ - \$ \$ \$ \$ \$ - \$ \$ \$ \$ \$ \$ - \$ \$ \$ \$ \$ \$ - \$ \$ \$ \$ \$ \$ - \$ \$ \$ \$ \$ \$ - \$ \$ \$ \$ \$ \$ - \$ \$ \$ \$ \$ \$ - \$ \$ \$ \$ \$ \$ - \$ \$ \$ \$ \$ \$ - \$ \$ \$ \$ \$ \$ - \$ \$ \$ \$ \$ \$ - \$ \$ \$ \$ \$ \$ - \$ \$ \$ \$ \$ \$ - \$ \$ \$ \$ \$ \$ - \$ \$ \$ \$ \$ \$ - \$ \$ \$ \$ \$ - \$ \$ \$ \$ \$ \$ - \$ \$ \$ \$ \$ \$ - \$ \$ \$ \$ \$ \$ - \$ \$ \$ \$ \$ \$ \$ - \$ \$ \$ \$ \$ \$ \$ - \$ \$ \$ \$ \$ \$ - \$ \$ \$ \$ \$ \$ - \$ \$ \$ \$ \$ \$ - \$ \$ \$ \$ \$ \$ - \$ \$ \$ \$ \$ \$ \$ - \$ \$ \$ \$ \$ \$ \$ - \$ \$ \$ \$ \$ \$ \$ - \$ \$ \$ \$ \$ \$ \$ - \$ \$ \$ \$ \$ \$ \$ \$ - \$ \$ \$ \$ \$ \$ \$ \$ - \$	- \$ 180,000 \$ 18	1,624,987 36,645,399 36,645,399 37,735,499 9,545,236 148,367,933 EXPENDED TO DATE 2,091,912 1,469,050 155,047 1,795 3,717,804 113,255 2,614,368 62,383 6,507,810	NS Various NS Various Various Various *PHASE CO Complete PE NS
BIKE / PED / GREENWAY	Commerce Drive Improvements Neighborhood Improvement Projects Total Special Projects Total Special Projects INTERCHANGE (I-20 / Broad River Road) DIRT ROAD PAVING RESURFACING PROGRAM (traffic studies / plans / mitigation bank) TOTAL ROADWAY PROJECTS BIKE/PED/GREENWAY (Referendum Total = \$80.9M) GREENWAY PROJECTS Three Rivers Greenway Extension 1 Lincoln Tunnel Greenway Gills Creek A (Lake Katherine to Congaree) Smith/Rocky Branch C (Rocky Branch to Harden) Gills Creek B (Wildcat Creek/Fort Jackson) Smith/Rocky Branch B (Clement Rd to Colonial Dr) Smith/Rocky Branch A (Three Rivers to Clement Rd) Gills Creek North C (Trenholm to Lake Katherine) Crane Creek A (Losmith Branch) Columbia Mall Greenway Polo Road / Windsor Lake Boulevard Connector Woodbury / Old Leesburg Connector Crane Creek C (Crane Forest) Dutchman Boulevard Connector Total Greenway Projects BIKEWAY PROJECTS PEDESTRIAN IMPROVEMENT PROJECTS Undesignated TOTAL BIKE / PED / GREENWAY OTHER PROGRAM COSTS	\$ 5,000,000 \$ 63,000,000 \$ 63,000,000 \$ 52,500,000 \$ 52,500,000 \$ 45,000,000 \$ 45,000,000 \$ 52,500,644 \$ 656,020,6	5,000,000 63,000,000 63,000,000 202,058,565 52,500,000 45,000,000 41,400,000 9,545,236 841,204,132 CURRENT ESTIMATE 7,902,242 1,513,822 2,246,160 901,122 2,785,897 1,415,316 431,183 344,667 1,544,816 460,315 648,456 385,545 116,217 793,908 105,196 21,591,862 22,008,773 26,926,370 1,133,694	\$ 180,000 \$ 3,938,565 \$ \$ - 5 \$ 1,400,000 \$ \$ 31,870,238 \$ \$ 0UTSIDE FUNDING / REIMBURSEMENTS \$ 323,680 \$ - 5 \$ \$ - 5 \$ \$ - 5 \$ \$ - 5 \$ \$ - 5 \$ \$	- \$ 180,000 \$ 18	1,624,987 36,645,399 36,645,399 39,703,350 13,735,499 9,545,236 148,367,933 EXPENDED TO DATE 2,091,912 1,469,050 155,047 1,795 3,717,804 113,255 2,614,368 62,383 6,507,810	NS Various Various Various Various *PHASE *PHASE CO Complete PE NS



CATEGORY / PROJECT		PHASE	VENDOR NAME / DESCRIPTION		AMOUNT
PROGRAM ADMINISTRATION					
Program Administration		County Transportation	Richland County	\$	2,370,998.20
		County Transportation	Parker Poe Adams & Berstein	\$	82,139.15
		County Transportation	McNair Law Firm, P.A.	\$	374,754.52
		County Transportation	Malane S. Pike	\$	74,825.00
		County Transportation	Davidson & Lindemann, P.A.	\$	40,464.69
		County Transportation	Webster Rogers, LLP	\$	13,133.75
		• •	5 .		
		County OSBO/SLBE	Richland County	\$	1,052,188.15
		PDT Operations	M.B. Kahn Construction Co.	\$	2,168,175.75
		PDT Operations	Richland PDT, A Joint Venture	\$	6,488,572.44
		CMRTA (COMET)	Central Midlands RTA (COMET)	\$	66,324,597.49
		Bond Debt Service	Bond Debt Service	\$	50,405,582.00
	Tota			\$	129,395,431.14
	1014	•		•	120,000,101111
WIDENINGS Atlas Pd Widening		Planning and Delivery	Richland PDT, A Joint Venture	¢	451,716.58
Atlas Rd Widening		•		\$	
		Design	Cox & Dinkins, Inc.	\$	1,630,186.15
		Design	CSX Transportation, Inc.	\$	31,097.00
		Design	Richland PDT, A Joint Venture	\$	(34,746.88)
		Design	SC Department of Transportation	\$	19,004.62
		Right-of-Way	Richland PDT, A Joint Venture	\$	576,655.00
		Right-of-Way	Right of Way Property Owners	\$	494,345.40
		•			,
		CRM	Richland PDT, A Joint Venture	\$	1,281,301.70
	Tota	I		\$	4,449,559.57
Bluff Rd Widening Ph. 1		Planning and Delivery	Richland PDT, A Joint Venture	\$	625,871.77
<u>-</u>		Design	Holt Consulting Company, LLC	\$	63,445.77
		Design	Parrish & Partners, LLC	\$	343,907.43
		Design	Richland PDT, A Joint Venture	\$	1,583.45
		•		φ	,
		Design	SC Department of Transportation	\$	7,234.72
		Right-of-Way	Richland PDT, A Joint Venture	\$	42,565.00
		Right-of-Way	Right of Way Property Owners	\$	109,895.00
		Right-of-Way	Willoughby & Hoefer, P.A.	\$	110,862.78
		CRM	Richland PDT, A Joint Venture	\$	295,537.09
		Utilities	CSX Transportation, Inc.	\$	36,454.16
		Utilities	SCE&G	\$	
				Þ	1,384,014.23
		Construction	Cherokee, Inc.	\$	5,372,797.96
		CEI	Richland PDT, A Joint Venture	\$	556,243.62
	Tota	I		\$	8,950,412.98
Bluff Rd Widening Ph. 2		Planning and Delivery	Richland PDT, A Joint Venture	\$	332,210.03
i i i i i i i i i i i i i i i i i i i		Design	Parrish & Partners, LLC	\$	898,342.45
		Design	Richland PDT, A Joint Venture	\$	531,541.65
		•		φ	
		Design	SC Department of Transportation	\$	12,689.87
		Right-of-Way	Richland PDT, A Joint Venture	\$	4,500.00
		CRM	Richland PDT, A Joint Venture	\$	89,554.65
	Tota	I		\$	1,868,838.65
Blythewood Rd Widening (Syrup Mill Road to I-77)		Planning and Delivery	Richland PDT, A Joint Venture	\$	23,295.27
,		Design	Parrish & Partners, LLC	\$	129,353.59
		•	Richland PDT, A Joint Venture	\$	208,648.52
		Design	nichiana PDT, A Joint Venture		
	Tota	l		\$	361,297.38
Blythewood Rd Improvements		Planning and Delivery	Richland PDT, A Joint Venture	\$	2,648.56
	Tota	I		\$	2,648.56
Broad River Rd Widening		Planning and Delivery	Richland PDT, A Joint Venture	\$	82,777.12
broad river no widefiling					,
		Design	Richland PDT, A Joint Venture	\$	673,222.90
		Design	SC Department of Transportation	\$	668.48
	Tota	I		\$	756,668.50
Clemson Rd Widening		Planning and Delivery	Richland PDT, A Joint Venture	\$	318,828.25
ŭ		Design	Holt Consulting Company, LLC	\$	834,206.87
		Design	Holt Consulting Company, LLC	\$	40,293.00
		•			
		Design	Richland PDT, A Joint Venture	\$	329,312.28
		Design	SC Department of Transportation	\$	14,454.12
		Right-of-Way	Richland PDT, A Joint Venture	\$	114,165.00
		Right-of-Way	Right of Way Property Owners	\$	412,440.00
		Right-of-Way	Willoughby & Hoefer, P.A.	\$	10,642.54
		CRM	Richland PDT, A Joint Venture	\$	1,066,773.03
	Tota		,	\$	3,141,115.09
Hardscrabble Rd Widening		Planning and Delivery	Richland PDT, A Joint Venture	\$	404.80



CATEGORY / PROJECT		PHASE	VENDOR NAME / DESCRIPTION		AMOUNT
		Construction	SC Department of Transportation	\$	18,159,466.00
	Tota	I		\$	18,159,870.80
Leesburg Road Widening		Planning and Delivery	Richland PDT, A Joint Venture	\$	404.80
	Tota	I		\$	404.80
Lower Richland Blvd Widening		Planning and Delivery	Richland PDT, A Joint Venture	\$	404.80
	Tota	I		\$	404.80
North Main Street (Phases IA2 & III; II & IV) Widening		Planning and Delivery	Richland PDT, A Joint Venture	\$	1,752,565.86
		Design	Richland PDT, A Joint Venture	\$	819,767.30
		Design	SC Department of Transportation	\$	1,143.63
		Right-of-Way	Richland PDT, A Joint Venture	\$	328,545.00
		Right-of-Way	Right of Way Property Owners	\$	788,871.24
		Right-of-Way	Willoughby & Hoefer, P.A.	\$	588,625.69
		CRM	Richland PDT, A Joint Venture	\$	2,362,706.69
		Utilities	City of Columbia - Utility Relocation	\$	5,510,780.37
		Construction	CSX Transportation, Inc.	\$	305,108.00
		Construction	L-J, INC.	\$	9,391,957.86
	Tota	CEI	Richland PDT, A Joint Venture	\$ \$	1,066,499.59 22,916,571.23
	TOta	•		Ψ	22,310,371.23
Pineview Rd Widening		Planning and Delivery	Richland PDT, A Joint Venture	\$	192,703.74
-		Design	Civil Engineering Consulting Services, Inc.	\$	1,320,062.56
		Design	CSX Transportation, Inc.	\$	32,549.00
		Design	Richland PDT, A Joint Venture	\$	58,985.85
		Design	SC Department of Transportation	\$	974.22
	Tota	1		\$	1,605,275.37
Polo Rd Widening		Planning and Delivery	Richland PDT, A Joint Venture	\$	404.80
G	Tota			\$	404.80
Shop Rd Widening		Planning and Delivery	Richland PDT, A Joint Venture	\$	159,160.34
Shop na Widening		Design	Mead & Hunt, Inc.	\$	866,629.98
		Design	Richland PDT, A Joint Venture	\$	741,669.99
		Design	SC Department of Transportation	\$	3,820.37
	Tota	•	OC Department of Transportation	\$	1,771,280.68
Spears Creek Church Rd Widening		Planning and Delivery	Richland PDT, A Joint Venture	\$	404.80
opout order order na maching	Tota	•		\$	404.80
WIDENINGS	TOTAL	_		\$	63,985,158.01
SPECIAL					
Riverbanks Zoo Transportation-Related Projects 1		Planning and Delivery	Richland PDT, A Joint Venture	\$	400,487.21
		Construction	Riverbanks Zoo & Garden	\$	2,945,038.00
	Tota	l		\$	3,345,525.21
Shop Road Extension Phase 1		Planning and Delivery	Richland PDT, A Joint Venture	\$	1,056,394.03
		Design	CDM Smith	\$	663,363.13
		Design	Richland PDT, A Joint Venture	\$	229.68
		Design	SC Department of Transportation	\$	3,115.01
		Right-of-Way	Richland PDT, A Joint Venture	\$	43,480.00
		Right-of-Way	Right of Way Property Owners	\$	124,400.00
		Right-of-Way	Willoughby & Hoefer, P.A.	\$	24,806.91
		CRM	Richland PDT, A Joint Venture	\$	1,307,729.18
		Utilities	SCE&G	\$	44,357.79
		Construction	McClam & Associates, LLC	\$	7,958,198.16
	Tota	CEI	Richland PDT, A Joint Venture	\$ \$	1,180,588.80 12,406,662.69
	าบเส	•		φ	12,700,002.09
Southeast Richland Neighborhood Improvements		Planning and Delivery	Richland PDT, A Joint Venture	\$	81,346.35
		Design	M.B. Kahn Construction Co., Inc.	\$	66,370.04
		Design	Richland PDT, A Joint Venture	\$	455,000.00
		Design	SC Department of Transportation	\$	3,294.98
		Right-of-Way	Richland PDT, A Joint Venture	\$	72,730.00
		Right-of-Way	Right of Way Property Owners	\$	161,300.00
		CRM	Richland PDT, A Joint Venture	\$	225,990.00
	Tota	I		\$	1,066,031.37



CATEGORY / PROJECT	PHASE	VENDOR NAME / DESCRIPTION		AMOUNT
Innovista 1 - Greene Street Phase 1	Planning and Delivery	Richland PDT, A Joint Venture	\$	2,459,542.00
	Design	USC Development Foundation	\$	734,984.57
	CRM	Richland PDT, A Joint Venture	\$	699,666.65
	Utilities	SCE&G	\$	318,565.09
	Construction	LAD Corporation of West Columbia	\$	
	CEI	Richland PDT, A Joint Venture		12,892,351.81
-		Richiand PDT, A Joint Venture	\$	1,010,629.60
Tota	31		\$	18,115,739.72
Innovista 2 - Greene Street Phase 2	Planning and Delivery	Richland PDT, A Joint Venture	\$	104,418.00
	Design	Richland PDT, A Joint Venture	\$	22,397.22
	Design	SC Department of Transportation	\$	337.81
	Design	USC Development Foundation	\$	991,478.57
	Right-of-Way	Richland PDT, A Joint Venture	\$	24,840.00
	Right-of-Way	Willoughby & Hoefer, P.A.	\$	9,012.85
Tota	,	villoughby & Floorer, F.A.	\$	1,152,484.45
Broad River Neighborhood Improvements	Planning and Delivery	Richland PDT, A Joint Venture	\$	49,564.14
	Design	Parrish & Partners, LLC	\$	24,863.24
	Design	Parrish & Partners, LLC (service order #4)	\$	193,975.40
	Right-of-Way	Richland PDT, A Joint Venture	\$	3,360.00
	CRM	Richland PDT, A Joint Venture	\$	72,315.00
Tota	al		\$	344,077.78
Decker Boulevard Neighborhood Improvements	Planning and Delivery	Richland PDT, A Joint Venture	\$	14,660.35
Decker Boulevard Neighborhood Improvements	• ,			
T-4	Design	Holt Consulting Company, LLC	\$	84,283.00
Tota	31		\$	98,943.35
Candlewood Neighborhood Improvements	Planning and Delivery	Richland PDT, A Joint Venture	\$	4,365.30
	Design	Civil Engineering Consulting Services, Inc.	\$	65,630.05
	Design	Civil Engineering Consulting Services, Inc.	\$	23,226.35
	CRM	Richland PDT, A Joint Venture	\$	22,713.06
Tota		Thomand 1 D1, A doing venture	\$	115,934.76
ORFOLAL TOTA			•	00 045 000 00
SPECIAL TOTA INTERSECTION IMPROVEMENTS	L		\$	36,645,399.33
Broad River Rd, and Rushmore Rd, Intersection	Planning and Delivery	Richland PDT A Joint Venture	\$	154 091 53
Broad River Rd. and Rushmore Rd. Intersection	Planning and Delivery	Richland PDT, A Joint Venture	\$ \$	154,091.53 31.489.56
Broad River Rd. and Rushmore Rd. Intersection	Design	M.B. Kahn Construction Co., Inc.	\$	31,489.56
Broad River Rd. and Rushmore Rd. Intersection	Design Design	M.B. Kahn Construction Co., Inc. SC Department of Transportation	\$ \$	31,489.56 2,309.18
Broad River Rd. and Rushmore Rd. Intersection	Design Design CRM	M.B. Kahn Construction Co., Inc. SC Department of Transportation Richland PDT, A Joint Venture	\$ \$ \$	31,489.56 2,309.18 40,500.00
Broad River Rd. and Rushmore Rd. Intersection	Design Design CRM Design-Build	M.B. Kahn Construction Co., Inc. SC Department of Transportation Richland PDT, A Joint Venture C.R. Jackson, Inc.	\$ \$ \$	31,489.56 2,309.18 40,500.00 879,200.00
Broad River Rd. and Rushmore Rd. Intersection	Design Design CRM Design-Build Design-Build	M.B. Kahn Construction Co., Inc. SC Department of Transportation Richland PDT, A Joint Venture C.R. Jackson, Inc. M.B. Kahn Construction Co., Inc.	\$ \$ \$ \$	31,489.56 2,309.18 40,500.00 879,200.00 29,125.00
	Design Design CRM Design-Build Design-Build CEI	M.B. Kahn Construction Co., Inc. SC Department of Transportation Richland PDT, A Joint Venture C.R. Jackson, Inc.	\$ \$ \$ \$ \$ \$	31,489.56 2,309.18 40,500.00 879,200.00 29,125.00 58,500.00
Broad River Rd. and Rushmore Rd. Intersection Total	Design Design CRM Design-Build Design-Build CEI	M.B. Kahn Construction Co., Inc. SC Department of Transportation Richland PDT, A Joint Venture C.R. Jackson, Inc. M.B. Kahn Construction Co., Inc.	\$ \$ \$ \$	31,489.56 2,309.18 40,500.00 879,200.00 29,125.00
	Design Design CRM Design-Build Design-Build CEI	M.B. Kahn Construction Co., Inc. SC Department of Transportation Richland PDT, A Joint Venture C.R. Jackson, Inc. M.B. Kahn Construction Co., Inc. Richland PDT, A Joint Venture	\$ \$ \$ \$ \$ \$ \$ \$	31,489.56 2,309.18 40,500.00 879,200.00 29,125.00 58,500.00
Tota	Design Design CRM Design-Build Design-Build CEI Planning and Delivery	M.B. Kahn Construction Co., Inc. SC Department of Transportation Richland PDT, A Joint Venture C.R. Jackson, Inc. M.B. Kahn Construction Co., Inc.	\$ \$ \$ \$ \$ \$	31,489.56 2,309.18 40,500.00 879,200.00 29,125.00 58,500.00 1,195,215.27
Total Bull St. and Elmwood Ave. Intersection Total	Design Design CRM Design-Build Design-Build CEI Planning and Delivery	M.B. Kahn Construction Co., Inc. SC Department of Transportation Richland PDT, A Joint Venture C.R. Jackson, Inc. M.B. Kahn Construction Co., Inc. Richland PDT, A Joint Venture Richland PDT, A Joint Venture	\$\$\$\$\$\$	31,489.56 2,309.18 40,500.00 879,200.00 29,125.00 58,500.00 1,195,215.27 404.80
Total	Design Design CRM Design-Build Design-Build CEI Planning and Delivery	M.B. Kahn Construction Co., Inc. SC Department of Transportation Richland PDT, A Joint Venture C.R. Jackson, Inc. M.B. Kahn Construction Co., Inc. Richland PDT, A Joint Venture Richland PDT, A Joint Venture	\$ \$ \$ \$ \$ \$ \$ \$ \$ \$ \$	31,489.56 2,309.18 40,500.00 879,200.00 29,125.00 58,500.00 1,195,215.27 404.80 404.80
Total Bull St. and Elmwood Ave. Intersection Total	Design Design CRM Design-Build Design-Build CEI Planning and Delivery Planning and Delivery Design	M.B. Kahn Construction Co., Inc. SC Department of Transportation Richland PDT, A Joint Venture C.R. Jackson, Inc. M.B. Kahn Construction Co., Inc. Richland PDT, A Joint Venture Richland PDT, A Joint Venture Richland PDT, A Joint Venture M.B. Kahn Construction Co., Inc.	\$ \$ \$ \$ \$ \$ \$ \$ \$ \$ \$ \$ \$ \$	31,489.56 2,309.18 40,500.00 879,200.00 29,125.00 58,500.00 1,195,215.27 404.80 404.80 253,641.49 42,748.71
Total Bull St. and Elmwood Ave. Intersection Total	Design Design CRM Design-Build Design-Build CEI Planning and Delivery Planning and Delivery Design Design	M.B. Kahn Construction Co., Inc. SC Department of Transportation Richland PDT, A Joint Venture C.R. Jackson, Inc. M.B. Kahn Construction Co., Inc. Richland PDT, A Joint Venture Richland PDT, A Joint Venture Richland PDT, A Joint Venture M.B. Kahn Construction Co., Inc. SC Department of Transportation	\$ \$ \$ \$ \$ \$ \$ \$ \$ \$ \$ \$ \$ \$ \$ \$	31,489.56 2,309.18 40,500.00 879,200.00 29,125.00 58,500.00 1,195,215.27 404.80 404.80 253,641.49 42,748.71 2,714.70
Total Bull St. and Elmwood Ave. Intersection Total	Design Design CRM Design-Build Design-Build CEI Planning and Delivery al Planning and Delivery Design Design Right-of-Way	M.B. Kahn Construction Co., Inc. SC Department of Transportation Richland PDT, A Joint Venture C.R. Jackson, Inc. M.B. Kahn Construction Co., Inc. Richland PDT, A Joint Venture Richland PDT, A Joint Venture Richland PDT, A Joint Venture M.B. Kahn Construction Co., Inc. SC Department of Transportation Willoughby & Hoefer, P.A.	\$	31,489.56 2,309.18 40,500.00 879,200.00 29,125.00 58,500.00 1,195,215.27 404.80 404.80 253,641.49 42,748.71 2,714.70 132,726.90
Total Bull St. and Elmwood Ave. Intersection Total	Design Design CRM Design-Build Design-Build CEI Planning and Delivery al Planning and Delivery Design Design Right-of-Way CRM	M.B. Kahn Construction Co., Inc. SC Department of Transportation Richland PDT, A Joint Venture C.R. Jackson, Inc. M.B. Kahn Construction Co., Inc. Richland PDT, A Joint Venture Richland PDT, A Joint Venture Richland PDT, A Joint Venture M.B. Kahn Construction Co., Inc. SC Department of Transportation Willoughby & Hoefer, P.A. Richland PDT, A Joint Venture	66666666666666666666666666666666666666	31,489.56 2,309.18 40,500.00 879,200.00 29,125.00 58,500.00 1,195,215.27 404.80 404.80 253,641.49 42,748.71 2,714.70 132,726.90 63,000.00
Total Bull St. and Elmwood Ave. Intersection Total	Design Design CRM Design-Build Design-Build CEI Planning and Delivery Planning and Delivery Design Design Right-of-Way CRM Utilities	M.B. Kahn Construction Co., Inc. SC Department of Transportation Richland PDT, A Joint Venture C.R. Jackson, Inc. M.B. Kahn Construction Co., Inc. Richland PDT, A Joint Venture Richland PDT, A Joint Venture Richland PDT, A Joint Venture M.B. Kahn Construction Co., Inc. SC Department of Transportation Willoughby & Hoefer, P.A.	\$	31,489.56 2,309.18 40,500.00 879,200.00 29,125.00 58,500.00 1,195,215.27 404.80 404.80 253,641.49 42,748.71 2,714.70 132,726.90
Total Bull St. and Elmwood Ave. Intersection Total	Design Design CRM Design-Build Design-Build CEI Planning and Delivery al Planning and Delivery Design Design Right-of-Way CRM	M.B. Kahn Construction Co., Inc. SC Department of Transportation Richland PDT, A Joint Venture C.R. Jackson, Inc. M.B. Kahn Construction Co., Inc. Richland PDT, A Joint Venture Richland PDT, A Joint Venture Richland PDT, A Joint Venture M.B. Kahn Construction Co., Inc. SC Department of Transportation Willoughby & Hoefer, P.A. Richland PDT, A Joint Venture	66666666666666666666666666666666666666	31,489.56 2,309.18 40,500.00 879,200.00 29,125.00 58,500.00 1,195,215.27 404.80 404.80 253,641.49 42,748.71 2,714.70 132,726.90 63,000.00
Total Bull St. and Elmwood Ave. Intersection Total	Design Design CRM Design-Build Design-Build CEI Planning and Delivery Planning and Delivery Design Design Right-of-Way CRM Utilities	M.B. Kahn Construction Co., Inc. SC Department of Transportation Richland PDT, A Joint Venture C.R. Jackson, Inc. M.B. Kahn Construction Co., Inc. Richland PDT, A Joint Venture Richland PDT, A Joint Venture Richland PDT, A Joint Venture M.B. Kahn Construction Co., Inc. SC Department of Transportation Willoughby & Hoefer, P.A. Richland PDT, A Joint Venture SCE&G	\$	31,489.56 2,309.18 40,500.00 879,200.00 29,125.00 58,500.00 1,195,215.27 404.80 404.80 253,641.49 42,748.71 2,714.70 132,726.90 63,000.00 158,421.12
Total Bull St. and Elmwood Ave. Intersection Total	Design Design CRM Design-Build Design-Build CEI Planning and Delivery Planning and Delivery Design Design Right-of-Way CRM Utilities Design-Build	M.B. Kahn Construction Co., Inc. SC Department of Transportation Richland PDT, A Joint Venture C.R. Jackson, Inc. M.B. Kahn Construction Co., Inc. Richland PDT, A Joint Venture Richland PDT, A Joint Venture Richland PDT, A Joint Venture M.B. Kahn Construction Co., Inc. SC Department of Transportation Willoughby & Hoefer, P.A. Richland PDT, A Joint Venture SCE&G C.R. Jackson, Inc.	66666666666666666666666666666666666666	31,489.56 2,309.18 40,500.00 879,200.00 29,125.00 58,500.00 1,195,215.27 404.80 404.80 42,748.71 2,714.70 132,726.90 63,000.00 158,421.12 2,446,787.00
Tota Bull St. and Elmwood Ave. Intersection Tota	Design Design Design CRM Design-Build Design-Build CEI Planning and Delivery Planning and Delivery Design Design Right-of-Way CRM Utilities Design-Build Design-Build CEI	M.B. Kahn Construction Co., Inc. SC Department of Transportation Richland PDT, A Joint Venture C.R. Jackson, Inc. M.B. Kahn Construction Co., Inc. Richland PDT, A Joint Venture Richland PDT, A Joint Venture Richland PDT, A Joint Venture M.B. Kahn Construction Co., Inc. SC Department of Transportation Willoughby & Hoefer, P.A. Richland PDT, A Joint Venture SCE&G C.R. Jackson, Inc. M.B. Kahn Construction Co., Inc.	66666666666666666666666666666666666666	31,489.56 2,309.18 40,500.00 879,200.00 29,125.00 58,500.00 1,195,215.27 404.80 404.80 253,641.49 42,748.71 2,714.70 132,726.90 63,000.00 158,421.12 2,446,787.00 15,037.50
Total Bull St. and Elmwood Ave. Intersection Total Clemson Rd. and Rhame Rd./North Springs Rd. Intersection	Design Design Design CRM Design-Build Design-Build CEI Planning and Delivery Planning and Delivery Design Design Right-of-Way CRM Utilities Design-Build Design-Build Design-Build CEI	M.B. Kahn Construction Co., Inc. SC Department of Transportation Richland PDT, A Joint Venture C.R. Jackson, Inc. M.B. Kahn Construction Co., Inc. Richland PDT, A Joint Venture Richland PDT, A Joint Venture Richland PDT, A Joint Venture M.B. Kahn Construction Co., Inc. SC Department of Transportation Willoughby & Hoefer, P.A. Richland PDT, A Joint Venture SCE&G C.R. Jackson, Inc. M.B. Kahn Construction Co., Inc. Richland PDT, A Joint Venture	00000000000000000000000000000000000000	31,489.56 2,309.18 40,500.00 879,200.00 29,125.00 58,500.00 1,195,215.27 404.80 404.80 253,641.49 42,748.71 2,714.70 132,726.90 63,000.00 158,421.12 2,446,787.00 15,037.50 91,000.00 3,206,077.42
Total Bull St. and Elmwood Ave. Intersection Total Clemson Rd. and Rhame Rd./North Springs Rd. Intersection	Design Design Design CRM Design-Build Design-Build CEI Planning and Delivery Planning and Delivery Design Design Right-of-Way CRM Utilities Design-Build Design-Build Design-Build Design-Build Planning and Delivery	M.B. Kahn Construction Co., Inc. SC Department of Transportation Richland PDT, A Joint Venture C.R. Jackson, Inc. M.B. Kahn Construction Co., Inc. Richland PDT, A Joint Venture Richland PDT, A Joint Venture Richland PDT, A Joint Venture M.B. Kahn Construction Co., Inc. SC Department of Transportation Willoughby & Hoefer, P.A. Richland PDT, A Joint Venture SCE&G C.R. Jackson, Inc. M.B. Kahn Construction Co., Inc. Richland PDT, A Joint Venture	######################################	31,489.56 2,309.18 40,500.00 879,200.00 29,125.00 58,500.00 1,195,215.27 404.80 404.80 253,641.49 42,748.71 2,714.70 132,726.90 63,000.00 158,421.12 2,446,787.00 15,037.50 91,000.00 3,206,077.42
Total Bull St. and Elmwood Ave. Intersection Total Clemson Rd. and Rhame Rd./North Springs Rd. Intersection	Design Design Design CRM Design-Build Design-Build CEI Planning and Delivery al Planning and Delivery Design Design Right-of-Way CRM Utilities Design-Build Des	M.B. Kahn Construction Co., Inc. SC Department of Transportation Richland PDT, A Joint Venture C.R. Jackson, Inc. M.B. Kahn Construction Co., Inc. Richland PDT, A Joint Venture Richland PDT, A Joint Venture Richland PDT, A Joint Venture M.B. Kahn Construction Co., Inc. SC Department of Transportation Willoughby & Hoefer, P.A. Richland PDT, A Joint Venture SCE&G C.R. Jackson, Inc. M.B. Kahn Construction Co., Inc. Richland PDT, A Joint Venture Richland PDT, A Joint Venture	\$	31,489.56 2,309.18 40,500.00 879,200.00 29,125.00 58,500.00 1,195,215.27 404.80 404.80 253,641.49 42,748.71 2,714.70 132,726.90 63,000.00 158,421.12 2,446,787.00 15,037.50 91,000.00 3,206,077.42
Total Bull St. and Elmwood Ave. Intersection Total Clemson Rd. and Rhame Rd./North Springs Rd. Intersection	Design Design Design CRM Design-Build Design-Build CEI Planning and Delivery Design Design Design Right-of-Way CRM Utilities Design-Build	M.B. Kahn Construction Co., Inc. SC Department of Transportation Richland PDT, A Joint Venture C.R. Jackson, Inc. M.B. Kahn Construction Co., Inc. Richland PDT, A Joint Venture Richland PDT, A Joint Venture Richland PDT, A Joint Venture M.B. Kahn Construction Co., Inc. SC Department of Transportation Willoughby & Hoefer, P.A. Richland PDT, A Joint Venture SCE&G C.R. Jackson, Inc. M.B. Kahn Construction Co., Inc. Richland PDT, A Joint Venture Richland PDT, A Joint Venture	\$	31,489.56 2,309.18 40,500.00 879,200.00 29,125.00 58,500.00 1,195,215.27 404.80 404.80 42,748.71 2,714.70 132,726.90 63,000.00 158,421.12 2,446,787.00 15,037.50 91,000.00 3,206,077.42 39,238.17 105,119.50 167,888.85
Total Bull St. and Elmwood Ave. Intersection Total Clemson Rd. and Rhame Rd./North Springs Rd. Intersection	Design Design Design CRM Design-Build Design-Build CEI Planning and Delivery Design Design Right-of-Way CRM Utilities Design-Build Design-Build CEI Planning and Delivery Design Oesign Design Design Design Design-Build Design-Build Design-Build Design-Build Design-Build Design-Build Design-Build Design-Build Design Design Design	M.B. Kahn Construction Co., Inc. SC Department of Transportation Richland PDT, A Joint Venture C.R. Jackson, Inc. M.B. Kahn Construction Co., Inc. Richland PDT, A Joint Venture Richland PDT, A Joint Venture Richland PDT, A Joint Venture M.B. Kahn Construction Co., Inc. SC Department of Transportation Willoughby & Hoefer, P.A. Richland PDT, A Joint Venture SCE&G C.R. Jackson, Inc. M.B. Kahn Construction Co., Inc. Richland PDT, A Joint Venture Richland PDT, A Joint Venture Richland PDT, A Joint Venture Cox & Dinkins, Inc. Richland PDT, A Joint Venture SC Department of Transportation	66666666666666666666666666666666666666	31,489.56 2,309.18 40,500.00 879,200.00 29,125.00 58,500.00 1,195,215.27 404.80 404.80 42,748.71 2,714.70 132,726.90 63,000.00 158,421.12 2,446,787.00 15,037.50 91,000.00 3,206,077.42 39,238.17 105,119.50 167,888.85 535.92
Total Bull St. and Elmwood Ave. Intersection Total Clemson Rd. and Rhame Rd./North Springs Rd. Intersection	Design Design Design CRM Design-Build Design-Build CEI Planning and Delivery Design Design Right-of-Way CRM Utilities Design-Build Right-of-Way Design Design Design Right-of-Way	M.B. Kahn Construction Co., Inc. SC Department of Transportation Richland PDT, A Joint Venture C.R. Jackson, Inc. M.B. Kahn Construction Co., Inc. Richland PDT, A Joint Venture Richland PDT, A Joint Venture Richland PDT, A Joint Venture M.B. Kahn Construction Co., Inc. SC Department of Transportation Willoughby & Hoefer, P.A. Richland PDT, A Joint Venture SCE&G C.R. Jackson, Inc. M.B. Kahn Construction Co., Inc. Richland PDT, A Joint Venture Richland PDT, A Joint Venture Richland PDT, A Joint Venture Cox & Dinkins, Inc. Richland PDT, A Joint Venture SC Department of Transportation Richland PDT, A Joint Venture	66666666666666666666666666666666666666	31,489.56 2,309.18 40,500.00 879,200.00 29,125.00 58,500.00 1,195,215.27 404.80 404.80 253,641.49 42,748.71 2,714.70 132,726.90 63,000.00 158,421.12 2,446,787.00 15,037.50 91,000.00 3,206,077.42 39,238.17 105,119.50 167,888.85 535.92 11,145.00
Total Bull St. and Elmwood Ave. Intersection Total Clemson Rd. and Rhame Rd./North Springs Rd. Intersection	Design Design Design CRM Design-Build Design-Build CEI Planning and Delivery Design Design Right-of-Way CRM Utilities Design-Build Design-Build CEI Planning and Delivery Design Right-of-Way Right-of-Way Right-of-Way Right-of-Way Right-of-Way	M.B. Kahn Construction Co., Inc. SC Department of Transportation Richland PDT, A Joint Venture C.R. Jackson, Inc. M.B. Kahn Construction Co., Inc. Richland PDT, A Joint Venture Richland PDT, A Joint Venture Richland PDT, A Joint Venture M.B. Kahn Construction Co., Inc. SC Department of Transportation Willoughby & Hoefer, P.A. Richland PDT, A Joint Venture SCE&G C.R. Jackson, Inc. M.B. Kahn Construction Co., Inc. Richland PDT, A Joint Venture Richland PDT, A Joint Venture Richland PDT, A Joint Venture SC Department of Transportation Richland PDT, A Joint Venture SC Department of Transportation Richland PDT, A Joint Venture	\$	31,489.56 2,309.18 40,500.00 879,200.00 29,125.00 58,500.00 1,195,215.27 404.80 404.80 253,641.49 42,748.71 2,714.70 132,726.90 63,000.00 158,421.12 2,446,787.00 15,037.50 91,000.00 3,206,077.42 39,238.17 105,119.50 167,888.85 535.92 11,145.00 3,150,000.00
Total Bull St. and Elmwood Ave. Intersection Total Clemson Rd. and Rhame Rd./North Springs Rd. Intersection	Design Design Design CRM Design-Build Design-Build CEI Planning and Delivery Design Design Right-of-Way CRM Utilities Design-Build Design-Build Design-Build Design Planning and Delivery Design Right-of-Way Right-of-Way Right-of-Way Right-of-Way Right-of-Way	M.B. Kahn Construction Co., Inc. SC Department of Transportation Richland PDT, A Joint Venture C.R. Jackson, Inc. M.B. Kahn Construction Co., Inc. Richland PDT, A Joint Venture Richland PDT, A Joint Venture Richland PDT, A Joint Venture M.B. Kahn Construction Co., Inc. SC Department of Transportation Willoughby & Hoefer, P.A. Richland PDT, A Joint Venture SCE&G C.R. Jackson, Inc. M.B. Kahn Construction Co., Inc. Richland PDT, A Joint Venture Richland PDT, A Joint Venture Richland PDT, A Joint Venture Cox & Dinkins, Inc. Richland PDT, A Joint Venture SC Department of Transportation Richland PDT, A Joint Venture	66666666666666666666666666666666666666	31,489.56 2,309.18 40,500.00 879,200.00 29,125.00 58,500.00 1,195,215.27 404.80 404.80 253,641.49 42,748.71 2,714.70 132,726.90 63,000.00 158,421.12 2,446,787.00 15,037.50 91,000.00 3,206,077.42 39,238.17 105,119.50 167,888.85 535.92 11,145.00



CATEGORY / PROJECT	PHASE	VENDOR NAME / DESCRIPTION		AMOUNT
Farrow Rd. and Pisgah Church Rd. Intersection	Planning and Delivery	Richland PDT, A Joint Venture	\$	144,771.01
	Design	M.B. Kahn Construction Co., Inc.	\$	53,345.56
	Design	SC Department of Transportation	\$	3,808.33
	Right-of-Way	Willoughby & Hoefer, P.A.	\$	30,646.36
	CRM	Richland PDT, A Joint Venture	\$	108,000.00
	Utilities	SCE&G	\$	7,883.56
	Design-Build	C.R. Jackson, Inc.	\$	560,500.00
	Design-Build	M.B. Kahn Construction Co., Inc.	\$	29,125.00
	Total		\$	938,079.82
Garners Ferry Rd. and Harmon Rd. Intersection	Planning and Delivery	Richland PDT, A Joint Venture	\$	5,931.50
damore reny ria. and riamon ria. intercedien	Design	Cox & Dinkins, Inc.	\$	98,980.43
	Design	Richland PDT, A Joint Venture	\$	5,000.00
	Total	Thomasa T D 1, A doing venture	\$	109,911.93
Hardscrabble Rd./Kelly Mill Rd./Rimer Pond Rd. Intersect	ion Planning and Delivery	Richland PDT, A Joint Venture	\$	404.80
•	Total		\$	404.80
Kennerly Rd. and Coogler Rd./Steeple Ridge Rd. Intersec	ction Planning and Delivery	Richland PDT, A Joint Venture	\$	261,246.09
	Design	M.B. Kahn Construction Co., Inc.	\$	47,920.51
	Design	SC Department of Transportation	\$	3,273.55
	Right-of-Way	Willoughby & Hoefer, P.A.	\$	58,871.08
	CRM	Richland PDT, A Joint Venture	\$	63,000.00
	Design-Build	C.R. Jackson, Inc.	\$	1,893,218.50
	Design-Build	M.B. Kahn Construction Co., Inc.	\$	29,125.00
	CEI	Richland PDT, A Joint Venture	\$	91,000.00
	Total		\$	2,447,654.73
North Main St. and Monticello Rd. Intersection	Planning and Delivery	Richland PDT, A Joint Venture	\$	404.80
	Total		\$	404.80
North Springs Rd. and Harrington Rd. Intersection	Planning and Delivery	Richland PDT, A Joint Venture	\$	13,464.33
	Design	Cox & Dinkins, Inc.	\$	91,537.57
	Design	M.B. Kahn Construction Co., Inc.	\$	2,385.58
	Design	Richland PDT, A Joint Venture	\$	5,000.00
	Construction	M.B. Kahn Construction Co., Inc.	\$	14,087.50
	Total		\$	126,474.98
North Springs Rd. and Risdon Way Intersection	Planning and Delivery	Richland PDT, A Joint Venture	\$	199,490.58
	Design	M.B. Kahn Construction Co., Inc.	\$	32,072.06
	Design	SC Department of Transportation	\$	4,235.53
	CRM	Richland PDT, A Joint Venture	\$	40,500.00
	Design-Build	C.R. Jackson, Inc.	\$	1,377,240.00
	Design-Build	M.B. Kahn Construction Co., Inc.	\$	29,125.00
	CEI	Richland PDT, A Joint Venture	\$	58,500.00
	Total	,	\$	1,741,163.17
Screaming Eagle Rd. and Percival Rd. Intersection	Planning and Delivery	Richland PDT, A Joint Venture	\$	8,900.78
5 5	Design	Cox & Dinkins, Inc.	\$	119,550.33
	Design	Richland PDT, A Joint Venture	\$	5,000.00
	Total		\$	133,451.11
Summit Pkwy and Summit Ridge Rd. Intersection	Planning and Delivery	Richland PDT, A Joint Venture	\$	189,779.21
	Design	M.B. Kahn Construction Co., Inc.	\$	25,288.02
	CRM	Richland PDT, A Joint Venture	\$	31,500.00
	Design-Build	C.R. Jackson, Inc.	\$	1,049,104.94
	Design-Build	M.B. Kahn Construction Co., Inc.	\$	29,125.00
	CEI	Richland PDT, A Joint Venture	\$	45,500.00
	Total		\$	1,370,297.17
Wilson Blvd. and Killian Rd. Intersection	Planning and Delivery	Richland PDT, A Joint Venture	\$	404.80
	Total		\$	404.80
Wilson Blvd. and Pisgah Church Rd. Intersection	Planning and Delivery	Richland PDT, A Joint Venture	\$	404.81
	Total		\$	404.81
INTERSECTION IMPROVEMENTS TOTAL RESURFACING	L		:	\$ 14,753,289.90
Resurfacing Projects Program	Planning and Delivery	Richland PDT, A Joint Venture	\$	262,080.67
	Design	M.B. Kahn Construction Co., Inc.	\$	18,400.00
	Decima	Richland PDT, A Joint Venture	\$	847,230.00
	Design	riichiana i Di, A soint venture		
2014 Resurfacing Package "A"	Total Planning and Delivery	Richland PDT, A Joint Venture	\$ \$	1,127,710.67 354,688.15



CATEGORY / PROJECT		PHASE	VENDOR NAME / DESCRIPTION		AMOUNT
		Design	Richland PDT, A Joint Venture	\$	(12,406.42)
		Construction	Sloan Construction Company	\$	966,171.65
		CEI	Richland PDT, A Joint Venture	\$	67,269.58
	Tota	I		\$	1,375,722.96
2014 Resurfacing Package "B"		Planning and Delivery	Richland PDT, A Joint Venture	\$	399,654.09
		Design	Richland PDT, A Joint Venture	\$	(14,680.96)
		Construction	Sloan Construction Company	\$	1,204,393.90
		CEI	Richland PDT, A Joint Venture	\$	83,044.35
	Tota	I		\$	1,672,411.38
2014 Resurfacing Package "C"		Planning and Delivery	Richland PDT, A Joint Venture	\$	237,793.19
		Design	Richland PDT, A Joint Venture	\$	(15,880.88)
		Construction	Carolina Bridge Company, Inc.	\$	1,182,876.63
		CEI	Richland PDT, A Joint Venture	\$	82,072.38
	Tota			\$	1,486,861.32
2016 Resurfacing Package "H"		Planning and Delivery	Richland PDT, A Joint Venture	\$	408,771.43
		Construction	The Lane Construction Corporation	\$	4,433,827.01
		. CEI	Richland PDT, A Joint Venture	\$	485,271.11
	Tota	ı		\$	5,327,869.55
2016 Resurfacing Package "I"		Planning and Delivery	Richland PDT, A Joint Venture	\$	8,419.38
		Construction	LCI Lineberger Construction	\$	822,926.01
	_	CEI	Richland PDT, A Joint Venture	\$	65,666.09
	Tota	ı		\$	897,011.48
2016 Resurfacing Package "J"		Planning and Delivery	Richland PDT, A Joint Venture	\$	5,329.32
		Construction	LCI Lineberger Construction	\$	434,672.83
		CEI	Richland PDT, A Joint Venture	\$	41,565.43
	Tota	I		\$	481,567.58
2016 Resurfacing Package "K"		Planning and Delivery	Richland PDT, A Joint Venture	\$	4,816.89
		Construction	LCI Lineberger Construction	\$	460,472.72
		CEI	Richland PDT, A Joint Venture	\$	37,568.78
	Tota	I		\$	502,858.39
2016 Resurfacing Package "M"		Planning and Delivery	Richland PDT, A Joint Venture	\$	30,465.78
2010110001100111g 00100g0 111		CEI	Richland PDT, A Joint Venture	\$	59,403.64
	Tota		,	\$	89,869.42
Transportation Improvement Contract - Resurfacing		Planning and Delivery	Richland PDT, A Joint Venture	\$	21,447.54
Transportation improvement Contract - Hesunacing		CEI	Richland PDT, A Joint Venture	\$	43,595.06
		Construction	Palmetto Corp. of Conway	\$	242,494.16
	Tota		· amone corp. or commay	\$	307,536.76
Pavement Management System		Planning and Delivery	Richland PDT, A Joint Venture	\$	123,079.92
ravement Management System		Design	Richland PDT, A Joint Venture	\$	343,000.00
	Tota	•	Thomand 1 51, A don't venture	\$	466,079.92
RESURFACING TO	TAI			¢	13,735,499.43
DIRT ROAD PAVING	IAL			Ψ	13,733,439.43
Dirt Road Paving Program Management		Program Management	Dennis Corp	\$	301,731.22
		Program Management	Dennis Corp	\$	3,210,509.24
		Planning and Delivery	Richland PDT, A Joint Venture	\$	618,556.52
		Design	Mead & Hunt	\$	435,536.62
		Design	Richland PDT, A Joint Venture Mead & Hunt	\$ \$	21,734.92 81,231.00
		Right-of-Way Construction	3M Traffic Safety Systems	\$ \$	14,300.00
	Tota		SWI Traffic Safety Systems	\$	4,683,599.52
2014 Dist Dood Doving Destroy #2"		Diagning and D. F.	Dishland DDT A laint Van L	•	100 100 10
2014 Dirt Road Paving Package "B"		Planning and Delivery	Richland PDT, A Joint Venture	\$	126,180.40
	Tota	Construction	Lane Construction	\$ \$	1,066,720.61
	Tota			Þ	1,192,901.01
2014 Dirt Road Paving Package "C"		Planning and Delivery	Richland PDT, A Joint Venture	\$	267,014.05
		Right-of-Way	Willoughby & Hoefer, P.A.	\$	23,012.45
		Utilities	Mid-Carolina Electric Cooperative, Inc.	\$	8,852.38
	Tota	Construction	Eagle Construction	\$ \$	1,079,265.46
	rota			Þ	1,378,144.34
2014 Dirt Road Paving Package "D"		Planning and Delivery	Richland PDT, A Joint Venture	\$	262,954.31
		Construction	Lane Construction	\$	736,682.74



CATEGORY / PROJECT		PHASE	VENDOR NAME / DESCRIPTION		AMOUNT
		Construction	M.B. Kahn Construction Co., Inc.	\$	45,380.00
	Tota	I		\$	1,045,017.05
2014 Dirt Road Paving Package "E"		Planning and Delivery	Richland PDT, A Joint Venture	\$	132,387.51
		Design	M.B. Kahn Construction Co., Inc.	\$	5,000.00
		Construction	C.R. Jackson	\$	494,521.47
		Construction	M.B. Kahn Construction Co., Inc.	\$	44,170.00
	Tota		,	\$	676,078.98
Dist Deed Deels as IIII Javatas Otseet		Diamaian and Dalinan	Dishland DDT A Jaint Vantuus	•	00.004.44
Dirt Road Package "F" Jouster Street		Planning and Delivery	Richland PDT, A Joint Venture	\$	22,264.41
		CRM	Richland PDT, A Joint Venture	\$	9,610.00
		CEI	Richland PDT, A Joint Venture	\$	8,329.84
	Tota	Construction	Armstrong Contractors, LLC	\$ \$	127,504.16 167,708.41
				,	,
Transportation Improvement Contract - Dirt Road		Planning and Delivery	Richland PDT, A Joint Venture	\$	14,166.56
		CRM	Richland PDT, A Joint Venture	\$	90,242.88
		Construction CEI	Palmetto Corp. of Conway Richland PDT, A Joint Venture	\$ \$	368,591.07 86,900.58
	Tota		nicilialia PDT, A Joint Venture	φ \$	559,901.09
					•
DIRT ROAD PAVING TO MITIGATION BANK	TAL			\$	9,703,350.40
Mitigation Bank Mitigation Bank		Mitigation Bank	Richland PDT, A Joint Venture	\$	169,040.50
magaton bank		Mitigation Bank	First American	\$	6,673,654.42
		Mitigation Bank	Mill Creek Mitigation Holdings	\$	2,702,541.00
	Tota	•	g	\$	9,545,235.92
MITICATION DANK TO	T A I			•	0 545 005 00
MITIGATION BANK TO GREENWAYS	IAL			\$	9,545,235.92
Gills Creek A Greenway (Lake Katherine to Bluff Road))	Planning and Delivery	Richland PDT, A Joint Venture	\$	16,144.10
• `		Design	Holt Consulting Company, LLC	\$	138,174.25
		Design	Richland PDT, A Joint Venture	\$	728.83
	Tota	l		\$	155,047.18
Lincoln Tunnel Greenway		Planning and Delivery	Richland PDT, A Joint Venture	\$	199,927.07
Emoon runner aroonway		Design	Richland PDT, A Joint Venture	\$	(41,467.48)
		CRM	Richland PDT, A Joint Venture	\$	40,185.00
		Construction	AOS Specialty Contractors, Inc.	\$	1,163,380.96
		CEI	Richland PDT, A Joint Venture	\$	107,024.23
	Tota		,	\$	1,469,049.78
Smith/Rocky Branch Greenway C (Downtown to Granb	v Dark)	Planning and Dolivon	Richland PDT, A Joint Venture	¢	1 705 02
Smilli/Nocky Branch Greenway C (Downtown to Grand	y Faik) Tota	•	nicilialia FD1, A Joint Venture	\$ \$	1,795.02 1,795.02
				,	,
Three Rivers Greenway Extension		Planning and Delivery	Richland PDT, A Joint Venture	\$	110,253.72
		Design	Kenneth B. Simmons Associates, LLC	\$	99,194.00
		Design	Richland PDT, A Joint Venture	\$	(9,494.34)
		Right-of-Way	Richland PDT, A Joint Venture	\$	10,340.00
		Right-of-Way	Right of Way Property Owners	\$	40,000.00
		CRM	Richland PDT, A Joint Venture	\$	337,742.43
		Construction Construction	AOS Specialty Contractors, Inc. Kenneth B. Simmons Associates, LLC	\$ \$	1,319,114.60 22,145.16
		CEI	Richland PDT, A Joint Venture	\$	162,616.72
	Tota		Thomasof B1, A doing venture	\$	2,091,912.29
ODEENWAYO TO	TA1			•	0 717 004 07
GREENWAYS TO SIDEWALKS	IAL			\$	3,717,804.27
Alpine Rd Sidewalk (Two Notch Rd to Percival Rd)		Planning and Delivery	Richland PDT, A Joint Venture	\$	6,608.26
,	Tota			\$	6,608.26
Harrison Boad Sidowalk /Two Notch Bd to Forget Day		Planning and Daliver	Dichland DDT A Joint Venture	¢	12 206 62
Harrison Road Sidewalk (Two Notch Rd to Forest Dr)		Planning and Delivery Right-of-Way	Richland PDT, A Joint Venture Richland PDT, A Joint Venture	\$ \$	12,296.62 63,655.00
		Right-of-Way	Right of Way Property Owners	\$ \$	12,400.00
		CRM	Richland PDT, A Joint Venture	\$	50,713.11
	Tota			\$	139,064.73
Paraival Bond Sidewalls (Forest Data Basica Blot)		Dianning and Dalling	Bighland DDT A laint Vanture	¢.	20 005 04
Percival Road Sidewalk (Forest Dr to Decker Blvd)		Planning and Delivery	Richland PDT, A Joint Venture	\$	22,225.31
		Design	Holt Consulting Company, LLC	\$	120,289.00 87,978.30
	Tota	Design I	Holt Consulting Company, LLC	\$ \$	230,492.61
Polo Rd Sidewalk (Mallet Hill Rd to Alpine Rd)	เบเส	Planning and Delivery	Richland PDT, A Joint Venture	\$ \$	8,784.09
c.asa (Mailot Fill Fia to Alpino Fia)		Right-of-Way	Richland PDT, A Joint Venture	\$	15,920.00
		- •			•

Page 6 of 8 Data Date: 12/31/2017



Surease Sidewalk (Einhurst Road to River Drive) Total Planning and Delivery Richard PDT, A. Jon't Venture \$ 24,004,009	CATEGORY / PROJECT	PHASE	VENDOR NAME / DESCRIPTION		AMOUNT
Design Potal	OATEGORY / HOUEST		VENDOR NAME/ BESSIII FISH	\$	
Design Potal					
Total	Sunset Sidewalk (Elmhurst Road to River Drive)				
Design Right-or-Way Richland PDT, A Joint Venture \$ 0.300.05 Right-or-Way Richland PDT, A Joint Venture \$ 0.2580.05 \$ 124,805.7 \$ 124,805.		•	wead & Hunt, Inc.		
Design Right-In-Way Richland PDT, A Joint Venture \$ 0,200.056 Right-In-Way Richland PDT, A Joint Venture \$ 0,258.00.056 \$ 124,805.75 \$ 124,805.75 \$ 125,800.056 \$ 125,80					
Right-low-Way Richland PDT, A Joint Venture \$ 2,506.00 114.429.57 126.00.58 12	2015 PDT Sidewalk Projects	•	·		
CHM Total Sich Total Sich Total Sich		•			
Total					
Construction					
Construction	2015 Sidawalk Packaga "S1"	Planning and Deliver	v Richland PDT A Joint Venture	¢	14 577 10
Total	2013 Sidewalk Fackage 31	•	•		
CHM			, amounting contactions, ELEC		
CRM	2015 Cidewalk Deckers #20#	Diagning and Daliyer	a. Diabland DDT A laint Venture	Φ.	16 510 77
Construction Total Construction Constructio	2015 Sidewalk Package 52				
Total					
Construction Construction Company S 224,528.21 or CEI Total Total S 2,428.89 s.43			S.B.B., IIIO.		
Construction Construction Company S 224,528.21 or CEI Total Total S 2,428.89 s.43	COAF Cidewalls Declares #CO#	Diamaina and Dalina	Dishlard DDT A Jaint Vantura	Φ.	00 117 11
CEI Richland PDT, A Joint Venture \$ 2,428,88	2015 Sidewalk Package "S3"				
Planning and Delivery Design Planning and Delivery Design De			Hichiana PDT, A 30int Venture		
Design Design Nead & Hunt, Inc. \$ \$ \$ \$ \$ \$ \$ \$ \$		Total		Ψ	243,030.40
Total	2015 OET Sidewalk Projects	Planning and Deliver	ry Richland PDT, A Joint Venture	\$	88,870.92
Total		Design	Mead & Hunt, Inc.		790,095.77
Planning and Delivery Construction Company S 7,730.43 S 77,528.13		•	SC Department of Transportation		
Construction Cons		Total		\$	883,490.11
Total Flanning and Delivery Construction CEI Floridard PDT, A Joint Venture Ammstrong Contractors S 103,733.60	2015 Sidewalk Package "S4"	Planning and Deliver	y Richland PDT, A Joint Venture	\$	7,730.44
Planning and Delivery Construction CEI Total Planning and Delivery Construction CEI Total Planning and Delivery Richland PDT, A Joint Venture \$103,733.60		Construction	Orion Construction Company	\$	69,797.69
Construction CEI Richland PDT, A Joint Venture \$ 10,37,33,60 \$ 10,364.55 \$ 10,364.55 \$ 10,364.55 \$ 10,364.55 \$ 10,364.55 \$ 10,364.55 \$ 10,364.55 \$ 10,364.55 \$ 10,364.55 \$ 10,364.55 \$ 10,364.55 \$ 10,364.55 \$ 10,364.55 \$ 124,250.52 \$ 124,250.		Total		\$	77,528.13
CEI	2015 Sidewalk Package "S5"	Planning and Deliver	y Richland PDT, A Joint Venture	\$	9,652.42
Total		Construction	Armstrong Contractors	\$	103,733.60
Sidewalk Package "S6"		CEI	Richland PDT, A Joint Venture	\$	10,864.50
Right-of-Way CRM Richland PDT, A Joint Venture		Total		\$	124,250.52
CFM Utilities SCE&G \$ 3,382.83 \$ 3,382.83 \$ 56,553.55 \$ \$ 56,853.55 \$ \$ 56,853.55 \$ \$ 56,853.55 \$ \$ 68,46.76 \$ \$ 68,46.76 \$ \$ 68,46.76 \$ \$ 68,46.76 \$ \$ 73,814.34 \$ 73,814.34 \$ 73,8	Sidewalk Package "S6"	Planning and Deliver	ry Richland PDT, A Joint Venture	\$	4,918.62
Vilitities SCE&G \$ 3,382.83 \$ 56,553.55 \$ \$ 56,553.55 \$ \$ \$ 56,553.55 \$ \$ \$ \$ \$ \$ \$ \$ \$ \$ \$ \$ \$ \$ \$ \$ \$ \$					
Planning and Delivery Design Richland PDT, A Joint Venture \$ 4,418.93 \$ 1,418					
Planning and Delivery Design Planning and Delivery CRM Planning and Delivery Planning and Delivery Planning and Delivery Planning and PDT, A Joint Venture \$ 4,418.93			SCE&G		
Design Right-of-Way Richland PDT, A Joint Venture \$ 58,480.78 A,050.00		lotai		\$	56,553.55
Right-of-Way Richland PDT, A Joint Venture \$ 4,050.00 CRM Richland PDT, A Joint Venture \$ 6,864.63	2016 PDT Sidewalks	Planning and Deliver			4,418.93
CRM Richland PDT, A Joint Venture \$ 6,864.63 \$ 73,814.34					
Total Planning and Delivery CRM Planning and Delivery CRM Richland PDT, A Joint Venture \$ 400.87		9			
CRM Construction Palmetto Corp. of Conway \$ 56,828.92 CEI Richland PDT, A Joint Venture \$ 2,553.60 CEI Richland PDT, A Joint Venture \$ 4,918.05 GEI CEI Richland PDT, A Joint Venture \$ 4,918.05 GEI GEI CEI CEI CEI CEI CEI CEI CEI CEI CEI C			Richland PDT, A Joint Venture		
CRM Construction Palmetto Corp. of Conway \$ 56,828.92 CEI Richland PDT, A Joint Venture \$ 4,918.05 CEI Richland PDT, A Joint Venture \$ 4,918.05 CEI SIDEWALKS TOTAL \$ 2,614,367.85 CEI SIDEWALKS TOTAL \$ 2,614,367.85 CEI SIDEWALKS TOTAL \$ 2,614,367.85 CEI SIDEWALKS TOTAL \$ 1,918.05		D.	D. I		.=.
Construction CEI Richland PDT, A Joint Venture \$ 56,828.92 Richland PDT, A Joint Venture \$ 4,918.05 \$ 64,701.44 \$	Transportation Improvement Contract - Sidewalk				
CEI Total SIDEWALKS TOTAL SIDEWALKS TOTAL BIKEWAYS Fort Jackson Blvd Bikeways (Devine St to Newell Rd) Design Float Float Sign CRM Richland PDT, A Joint Venture Holt Consulting Company, LLC \$ 39,854.50 \$ 43,217.67 \$ 2015 Bikeway Projects Planning and Delivery Design Richland PDT, A Joint Venture \$ 28,497.28 Richland PDT, A Joint Venture \$ 9,978.80 CRM Richland PDT, A Joint Venture \$ 31,561.25 Total SIKEWAYS TOTAL \$ 70,037.33 BIKEWAYS TOTAL \$ 1113,255.00					
SIDEWALKS TOTAL SIDEWALKS TOTAL Fort Jackson Blvd Bikeways (Devine St to Newell Rd) Total Planning and Delivery Design Total Planning and Delivery Design CRM Richland PDT, A Joint Venture S 1,561.25 Total SIKEWAYS TOTAL PEDESTRIAN IMPROVEMENT PROJECTS			, ,		
Fort Jackson Blvd Bikeways (Devine St to Newell Rd) Planning and Delivery Design Total Planning and Delivery Design CRM Richland PDT, A Joint Venture R			Thornaid 1 B1, A doing venture		
Fort Jackson Blvd Bikeways (Devine St to Newell Rd) Planning and Delivery Design Total Planning and Delivery Design CRM Richland PDT, A Joint Venture R	SIDEWAI VS TOT	ΔΙ		¢	2 61/1 367 95
Design Holt Consulting Company, LLC \$ 39,854.50 \$ 43,217.67 2015 Bikeway Projects Planning and Delivery Design Richland PDT, A Joint Venture \$ 28,497.28 Richland PDT, A Joint Venture \$ 9,978.80 CRM Richland PDT, A Joint Venture \$ 31,561.25 Total \$ 70,037.33 BIKEWAYS TOTAL \$ 113,255.00 PEDESTRIAN IMPROVEMENT PROJECTS		AL.		Þ	2,014,307.00
Total 2015 Bikeway Projects Planning and Delivery Design Richland PDT, A Joint Venture Richland PDT, A Joint Venture Richland PDT, A Joint Venture S9,978.80 CRM Richland PDT, A Joint Venture S9,978.80 Richland PDT, A Joint Venture S11,561.25 Total Richland PDT, A Joint Venture S11,561.25 Total SIKEWAYS TOTAL S1113,255.00 PEDESTRIAN IMPROVEMENT PROJECTS	Fort Jackson Blvd Bikeways (Devine St to Newell Rd)	_			
2015 Bikeway Projects Planning and Delivery Design Richland PDT, A Joint Venture \$ 28,497.28 Richland PDT, A Joint Venture \$ 9,978.80 Richland PDT, A Joint Venture \$ 31,561.25 Richland PDT, A Joint Venture \$ 31,561.25 Richland PDT, A Joint Venture \$ 70,037.33 RICHLAND REPORT PROJECTS		•	Holt Consulting Company, LLC		
Design Richland PDT, A Joint Venture \$ 9,978.80 CRM Richland PDT, A Joint Venture \$ 31,561.25 Total \$ 70,037.33 BIKEWAYS TOTAL \$ 113,255.00 PEDESTRIAN IMPROVEMENT PROJECTS		าบเสา		Þ	43,217.07
CRM Richland PDT, A Joint Venture \$ 31,561.25 Total \$ 70,037.33 BIKEWAYS TOTAL \$ 113,255.00 PEDESTRIAN IMPROVEMENT PROJECTS	2015 Bikeway Projects	•	·		
Total \$ 70,037.33 BIKEWAYS TOTAL \$ 113,255.00 PEDESTRIAN IMPROVEMENT PROJECTS		•			
BIKEWAYS TOTAL \$ 113,255.00 PEDESTRIAN IMPROVEMENT PROJECTS			nicilialiu PDT, A JOINT VENTURE		
PEDESTRIAN IMPROVEMENT PROJECTS	RIKEWAYS TOTA				
				Ψ	0,200.00
		Planning and Deliver	y Richland PDT, A Joint Venture	\$	25,444.28



CATEGORY / PROJECT	PHASE	VENDOR NAME / DESCRIPTION		AMOUNT
	CRM	Richland PDT, A Joint Venture	\$	36,938.67
	Total		\$	62,382.95
PEDESTRIAN IMPROVEMENT PROJ	ECTS TOTAL		\$	62,382.95
GRAND TOTAL			\$ 28	34,271,174.20



From: Samuel L. Scheib, Director of Planning and Development

To: Transportation Penny Advisory Committee

Re: The COMET updates for February 2018 TPAC Meeting

Date: February 20, 2018

The COMET provides the following updates for the TPAC's review:

Service Hours and Proposal Update: In order to budget for the future, the COMET Board of Directors has adopted an approved a funding policy based on the number of transit service hours provided each year in the amount of **187,650.** The COMET is currently operating approximately **192,000 service hours**. The board of directors will be reviewing a proposal for service changes at the February 28th Board Meeting.

These proposed changes would bring the number of hours within its intended goal; all while realigning some transit services by adding to the northwest part of the Richland County service areas. In addition, it would add transit service within the northeast part of the county; which will include an express route to the Killian Road Walmart, and a local bus service on Killian Road, Clemson Road, Hardscrabble Road, and Summit Parkway.

If the board approves this proposal on February 28th, to go to public hearing, it would still have to return to the board with all comments and any possible changes, to receive a final vote for approval at the March 28th board meeting.

Fareboxes: An upgrade to an advanced farebox system will begin being installed on February 28th through March 3rd. The new system will use proximity cards that allow passengers to "touch" a device on the farebox, instead of swiping or feeding the magnetic stripe card into the farebox. The FastFare system which it is called will also allow The COMET to use ID cards that most of our Pass Partners already have to board the bus.

Ridership: Ridership reports for January 2018 is attached. The COMET continues to see steady ridership growth since putting the new vehicles into service last year; including getting to record levels in October 2017 of 246,077 boardings. As previously stated in the last report, the December 2017 Report, shows the ridership as being almost 100,000 more boardings than in December 2016 Report. For January that ridership figure is still nearly 82,000 more over the January 2017 numbers.

January 2018

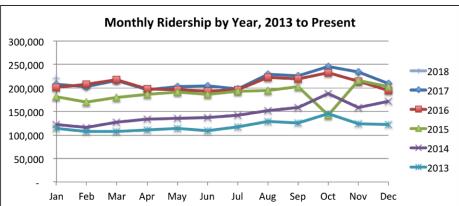
Ridershi	p	20	17	20	18		Diffe	rence
	Total Ridership		207,666		220,849		_	13,183
	Fixed Route		201,648		215,747		_	14,099
	DART		6,018		5,102		~	- 916
	Other Ridership		-		-		_	-
	Service weekdays		22		23		_	
	Service weekend days		9		8		~	-
	Average weekday riders		7,859		8,055		<u> </u>	19
	Average weekend riders		3,193		3,810		^	61
	Events and occurances	New Years Day, N		New Year Day, Nervice Change on Route 6 (01/ (01/16 - 01/17). area/time enfor	MLK Holiday, (01/15), Detour 10), Snow DART			VI
Orange cells show routes that did not meet the 15 boardings per hour standard.	Weather	Ave high 64°; Ave temp 54°. 6 (6.16 inches)		Ave high 55°, Ave temp 43°. (2.42 inches)				
		20	17	20	18		Diffe	rence
Route	Description	Boardings	Efficiency	Boardings	Efficiency	Во	ardings	Efficiency
		We	eekdays					
1	Vista to Five Points*	-	-	1,592	4.5			
2	Vista to Taylor St*	-	-	841	2.4			
101	North Main	18,671	23.7	18,787	22.8		116	
11	Fairfield Road	5,119	13.5	6,076	15.4	_	957	
12	Edgewood	9,712	30.4	6,983	20.9	~	-2,729	
6	Eau Clair	4,362	13.0	4,710	13.5		348	
31	Denny Heights	1,813	9.0	2,555	12.1		742	
201	Rosewood	7,693	9.6	7,345	8.8		-348	
22	In town	1,177	3.6		3.6		48	
301	Farrow Road	10,486	13.6	10,800	13.4		314	
32	North Main to Hard Scrabble	4,033	11.7	4,063	11.3		30	
401	Devine St	15,056	18.8		18.6		502	
42	Millwood Ave	4,813	14.4	5,224	14.9		411	
45	Leesburg - Hazelwood	8,229	19.9	8,959	20.7		730	
46	Lower Richland Blvd	1,795	5.7	1,891	5.8		96	
47	Lower Richland	2,146	5.7		6.2		288	
16	Two Notch Road	15,142	19.3		21.3		2,267	_
52X	Blythewood Express	-	-	357	2.5			
55	Sandhills	2,757	8.2	3,344	8.7		587	
601	Shop Road	9,457	11.8		11.6		284	
62	ReFlex	336	1.1	347	1.1		11	
63	Garnet	1,076	1.9		3.9		1,206	_
701	Forest Drive	-	-	8,351	19.8			
75	Decker / Parklane	-	-	2,921	9.4			
76	Fort Jackson	-	-	353	3.4			
77	Polo Road	-	-	486	4.6			
15	Forest Drive	21,607	18.3		15.8		-13,089	
5	Fort Jackson	721	4.4		4.3		-401	
17	Harrison Road	1,329	9.6		13.5		633	
34	Broad River	14,284	17.7		18.3		1,201	
34b	St Andrews	4,609	11.8		19.4		3,286	
88	Crosstown	2,280	7.9		7.9		108	
26	West Columbia	2,545	31.3		27.3	~	-219	
28	Midlands Tech Airport Cmp.	1,660	24.3		12.4	_	83	▼ -1
TOTALS		172,908		185,271		A	12,363	

Route	Description	Boardings	Efficiency	Boardings	Efficiency	Boardings	E	ficiency			
Weekends											
101	North Main	3,218	22.5	3,204	25.2	▼ -1	4 📤	3			
11	Fairfield Road	1,164	8.5	988	8.1	-17	6 🔻	0			
12	Edgewood	1,300	11.1	1,480	14.2	<u></u> 18	0 📤	3			
6	Eau Clair	549	5.9	428	5.1	▽ -12	1 🔻	-1			
31	Denny Heights	541	6.5	505	6.9	→ -3	6 💳	0			
201	Rosewood	1,041	7.6	950	7.8	→ -9:	1 —	0			
22	In town	215	1.6	331	2.8	<u> 11</u>	6 📤	1			
301	Farrow Road	1,194	9.3	1,282	11.2	<u>~</u> 8	8 📤	2			
32	North Main to Hard Scrabble	871	6.2	1,153	9.2	<u>~</u> 28:	2 📤	3			
401	Devine St	1,986	14.5	2 ,248	18.5	<u> 26</u>	2 📤	4			
42	Millwood Ave	1,033	8.7	1,215	11.5	1 8	2 📤	3			
45	Leesburg - Hazelwood	1,481	11.1	1,848	15.6	4 36	7 📤	4			
16	Two Notch Road	2,117	15.5	2,638	21.7						
55	Sandhills	964	7.9	1,123	10.3	<u></u> 15	9 📤	2			
601	Shop Road	1,200	5.2	1,582	7.8	4 38	2 📤	3			
701	Forest Drive			1,642	27.0						
75	Decker / Parklane			84	1.4	l					
76	Fort Jackson			135	4.8						
77	Polo Road			41	1.4						
15	Forest Drive	3,786	17.7	1,790	18.9	→ -1,99	6 📤	1			
5	Fort Jackson	341	5.1	386	13.0	<u></u> 4!	5 📤	8			
34	Broad River	3,131	11.4	3,282	13.4	<u>△</u> 15	1 📤	2			
34b	St Andrews	2,169	17.5	1,673	15.2	→ -49	6 🔻	-2			
88	Crosstown	439	3.6	468	4.3	<u> 2</u>	9 🕳	1			
TOTALS		28,740		30,476		1,73	6				

Performance Measures

	Previous 12 months Ridership	2,502,513	2,584,464	△ 81,951
•	Weekday hours of service	12,399	13,357	△ 958
(Weekend hours of service	2,793	2,793	- 0
=	Peak vehicles in operation	39	45	△ 6
	Fixed route cost per trip	\$5.40	\$5.33	-\$0.1
8	Paratransit cost per trip	\$35.78	\$39.92	
গু	Ratio of direct cost to service*	81%	77%	-4%





^{*}Direct service expenses: contractors, diesel, propane, tickets and transfers, fare collection, preventive maintenance

Central Midlands Regional Transit Authority Balance Sheet As of January 31, 2018

Assets

Total Assets:		\$	52,432,635.48
Total Deferred Outflows of Resources:		\$	374,990.00
Deferred Outflows on Pensions	374,990.00		
Deferred Outflows of Resources			
I Oldi Piacu Assets.		Ψ	40,00 4 ,303.31
Accumulated Depr Vehicles Total Fixed Assets:	(11,845,691.25)	\$	28,664,503.51
Accumulated Depr Buildings	(5,480,802.07)		
Accumulated Depr Equipment	(2,744,073.89)		
Accumulated Depr Furniture & Fixtures	(135,085.85)		
Furniture & Fixtures	222,902.50		
Equipment	4,578,104.94		
Automobiles	111,114.82		
Buses	25,444,320.34		
DART Vehicles	2,776,924.20		
Building	13,994,267.99		
Land	1,742,521.78		
Fixed Assets	1 510 551 55		
		•	- ,- : - ,
Total Current Assets:	120,007.27	\$	23,393,141.97
Prepaid Expenses	128,689.27		
Prepaid Insurance	88,425.92		
Inventory	32,270.80		
Accts Receivable - 176 Sales Tax Est. Revenue Accts Receivable - Interest Revenue Earned	19,566.74		
Accts Receivable - 1% Sales Tax Est. Revenue	7,673,255.45		
Accts Receivable - SMTF	54,522.00		
Accts Receivable - OPT Rural 5311	54,522.00		
Accts Receivable - Deferred 1% Sales Tax	5,151,603.92		
Accts Receivable - Pariotox Revenue Accts Receivable - Due from other gov't	2,533,064.19		
Accts Receivable - Fairbox Revenue	26,147.84		
Accts Receivable- Local Gov t Accts Receivable-Ticket Sales	14,088.76 171,763.50		
Capital Reserve Funding (SCCB) Accts Receivable- Local Gov't	2,639,983.48		
Cash (SC Community Bank)	2,171,857.58		
Cash-Operating (WELLS FARGO)	2,687,602.52		
Petty Cash	300.00		
	200.00		
Current Assets			

Central Midlands Regional Transit Authority Balance Sheet As of January 31, 2018

Liabilities

Total Liabilities & Fund Balance:		\$ 52,432,635.48
Total Fund Balance:		49,174,732.29
Prior Period Adjustment Restricted Cash	(618,615.00)	40 154 533 30
Prior Period Adjustment Grant #210	1,400,156.00	
Prior Period Adjustment	77,858.75	
Fund Balance: Restricted for Vehicle	224,808.00	
Net Assets-Current Year	3,241,181.72	
Fund Balance	44,849,342.82	
Fund Balance		
Total Liabilities:		\$ 3,257,903.19
Total Net Position Liability:		\$ 1,610,533.00
Net Position Liability	1,610,533.00	
Net Position Liability		
Total Deferred Inflows of Resources:		\$ 2,263.00
Deferred Inflows on Pensions	2,263.00	
Deferred Inflows of Resources		
Total Long-Term Liabilities:		\$ 147,514.00
OPT-SMTF Deferred Revenue	147,514.00	
Long Term Liabilities		
Total Current Liabilities		\$ 1,497,593.19
Accrued Annual Leave	18,138.96	
Colonial Life Supplemental	(88.39)	
MoneyPlus Admin-Employee	5.94	
State Vision Plan	(82.53)	
Supplemental LTD	(1.42)	
Dependent Life-Employee	5.22	
Optional Life	(57.54)	
Dental Plus-Employee:	(349.66)	
Dental-Employee:	(20.58)	
State Health-Employee	(1,811.76)	
State Unemployment Tax Payable	1,764.22	
Accounts Payable	1,480,090.73	
Current Liabilities		

Central Midlands Regional Transit Authority Statement of Income vs Budget Period Ended January 31, 2018

	Actual 1 1/31/20		Actual YTD	В	udgeted \$ YTD 1/31/2018		\$ - Var Budget	 PY PTD 1/31/2017	 PTD Actual vs PY	 PY YTD 1/31/2017	A	YTD Actual vs PY
Revenue:												
Passenger Revenue	163,	855.82	1,270,629.20		1,329,284.25		58,655.05	121,052.45	42,803.37	1,248,104.14		22,525.06
Advertising Revenue	1,	305.00	39,571.86		5,833.31		(33,738.55)	663.75	641.25	42,710.49		(3,138.63)
In Kind Revenue		-	60,000.00		60,000.00		-	-	-	-		60,000.00
Contracted Services Revenue		441.84	70,842.88		-		(70,842.88)	-	441.84	-		70,842.88
Local Revenue - Lexington Cty	14,	088.76	107,887.50		105,000.00		(2,887.50)	15,081.57	(992.81)	103,842.82		4,044.68
Interest Income		276.63	1,905.78		17,500.00		15,594.22	268.84	7.79	10,249.72		(8,343.94)
1% Sales Taxes Revenue Earned		-	9,729,995.79		10,583,477.94		853,482.15	1,398,295.00	(1,398,295.00)	11,238,683.10		(1,508,687.31)
OPT/SMTF 5339		-	-		285,119.94		285,119.94	-	-	-		-
OPT Rural Program 5311 Revenue		-	-		49,547.75		49,547.75	-	-	-		-
Federal Revenue - Capital: Non Prev Maint		-	346,010.00		1,445,136.00		1,099,126.00	-	-	-		346,010.00
Federal Revenue - Capital: Prev. Maint		-	87,365.00		583,333.31		495,968.31	-	-	-		87,365.00
Federal Revenue - CapX Fleet Procurement		-	4,185,732.00		-	((4,185,732.00)	-	-	-		4,185,732.00
Federal Revenue - Salaried Positions	6,	916.00	19,125.00		14,373.31		(4,751.69)	-	6,916.00	17,796.00		1,329.00
Miscellaneous Income			542.46		875.00		332.54	 	 	 2,547.50		(2,005.04)
Total Revenue	\$ 186,	884.05	\$ 15,919,607.47	\$	14,479,480.81	\$ ((1,440,126.66)	\$ 1,535,361.61	\$ (1,348,477.56)	\$ 12,663,933.77	\$	3,255,673.70
Gross Revenue	\$ 186,	884.05	\$ 15,919,607.47	\$	14,479,480.81	\$ ((1,440,126.66)	\$ 1,535,361.61	\$ (1,348,477.56)	\$ 12,663,933.77	\$	3,255,673.70
Expenses:												
Salaries	5.6	568.10	362,961.49		502,444.25		139,482.76	60,312.36	(2.744.26)	415,329.70		(52,368.21)
Fringe Benefits		447.63	118,218.63		150,733.31		32,514.68	19,190.36	(3,744.26)	130,621.12		(12,402.49)
Vehicle Allowance	20,	-	118,218.03		2,100.00		2,100.00	300.00	7,257.27 (300.00)	2,400.00		(2,402.49)
Dues/Subscriptions/Memberships		260.00	2,593.50		17,500.00		14,906.50	(200.00)	460.00	21,834.00		(19,240.50)
Employee Training		479.50	43,532.24		29,166.69		(14,365.55)	4,244.58	(2,765.08)	19,385.00		24,147.24
Marketing/Advertising/Promotional Material	· · · · · · · · · · · · · · · · · · ·	317.00	37,137.36		35,000.00		(2,137.36)	14,384.50	(14,067.50)	64,964.93		(27,827.57)
Office Supplies		626.01	7,061.09		5,833.31		(1,227.78)	1,222.00	(595.99)	6,280.02		781.07
Postage & Shipping		503.50	1,675.30		1,750.00		74.70	1,222.00	318.73	1,116.45		558.85
Printing		447.81	19,280.77		5,833.31		(13,447.46)	104.77	8,447.81	6,229.79		13,050.98
Board/Committee	0,	-	3,351.26		5,655.51		(3,351.26)	_	-	-		3,351.26
Admin-Miscellaneous		821.63	7,820.47		8,750.00		929.53	291.78	529.85	2.097.53		5,722.94
Contractor-Fixed Route		287.39	6,946,560.43		6,870,983.00		(75,577.43)	964,698.84	60,588.55	6,637,645.99		308,914.44
Contractor-DART		332.31	1,188,660.50		1,540,278.81		351,618.31	190,601.68	(30,269.37)	1,271,347.51		(82,687.01)
5311 Rural Expenses	100,	-	-		49,547.75		49,547.75	-	(50,207.57)	-		(02,007.01)
Propane	61	458.50	355,931.36		365,614.69		9,683.33	34,862.42	26,596.08	224,791.98		131,139.38
Vehicle Fuel		772.60	516,273.79		471,667.00		(44,606.79)	70,637.53	135.07	500,481.66		15,792.13
Insurance - Vehicle		746.86	38,734.30		26,250.00		(12,484.30)	-	7,746.86	21,533.41		17,200.89
Insurance - Facility		072.66	5,363.30		7,583.31		2,220.01	_	1,072.66	6,345.05		(981.75)
Insurance-Tort Liability		102.90	6,496.34		4,666.69		(1,829.65)	_	1,102.90	3,483.98		3,012.36
Insurance-Officers & Directors		438.00	2,190.00		3,500.00		1,310.00	_	438.00	2,593.50		(403.50)
Professional Contract Services		149.62	393,847.49		329,875.00		(63,972.49)	7,237.67	15,911.95	243,521.48		150,326.01
Fare Collection Service & Supplies		398.58	50,242.93		40,833.31		(9,409.62)	6,973.36	(1,574.78)	45,969.75		4,273.18
Tickets & Transfers		267.12	10,215.92		35,000.00		24,784.08	400.36	(133.24)	21,371.95		(11,156.03)
Natural Gas		552.65	4,735.97		4,666.69		(69.28)	2,412.83	(860.18)	5,279.09		(543.12)
Electric		960.91	72,964.01		70,000.00		(2,964.01)	11,261.19	699.72	68,796.81		4,167.20
Water & Sewer	· · · · · · · · · · · · · · · · · · ·	216.43	9,452.48		10,500.00		1,047.52		1,216.43	8,463.81		988.67
Telecommunications		584.85	45,611.28		Pange830 of 3	31	(5,127.97)	7,730.83	1,854.02	40,416.70		5,194.58

Central Midlands Regional Transit Authority Statement of Income vs Budget Period Ended January 31, 2018

	Actual PTD	Actual	Budgeted \$ YTD	\$ - Var	PY PTD	PTD	PY YTD	YTD
	1/31/2018	YTD	1/31/2018	Budget	1/31/2017	Actual vs PY	1/31/2017	Actual vs PY
Misc Fees: Fines, Taxes, etc.	150.17	2,876.13	2,916.69	40.56	259.40	(109.23)	1,764.68	1,111.45
Banking Fees	1,828.19	11,852.00	11,666.69	(185.31)	1,320.75	507.44	10,604.08	1,247.92
Payroll Processing Fees	181.30	1,058.35	1,458.31	399.96	171.50	9.80	1,141.95	(83.60)
Office Equipment & Furniture > \$1500	-	-	1,458.31	1,458.31	8,679.00	(8,679.00)	8,679.00	(8,679.00)
Office Equipment & Furniture < \$1500	-	10,709.95	2,625.00	(8,084.95)	-	-	2,659.25	8,050.70
Federal Expense (PM)	35,595.80	226,225.47	737,916.69	511,691.22	34,767.61	828.19	197,652.47	28,573.00
Cap Ex (Non PM)	12,376.21	17,697.74	-	(17,697.74)	6,599.75	5,776.46	434,333.21	(416,635.47)
Federal Expense: Capital (Non PM)	23,028.75	783,184.56	1,777,253.94	994,069.38	52,741.95	(29,713.20)	103,950.82	679,233.74
ADP Software & Equipment ACQ	(690,696.25)	(614,391.81)	-	614,391.81	3,940.52	(694,636.77)	41,938.40	(656,330.21)
ADP Hardware ACQ	(566,456.00)	1,286.12	-	(1,286.12)	-	(566,456.00)	-	1,286.12
Office Equipment - Lease & Rental	648.20	5,429.16	6,416.69	987.53	416.23	231.97	6,809.30	(1,380.14)
Facility Rental Expense Realized	-	60,000.00	35,000.00	(25,000.00)	-	-	-	60,000.00
Depreciation Expense	256,681.38	1,921,585.67	909,650.00	(1,011,935.67)	127,866.17	128,815.21	895,063.59	1,026,522.08
Miscellaneous Expense	(1,175.00)					(1,175.00)		
Total Expenses:	\$ 548,975.31	\$ 12,678,425.55	\$ 14,116,922.75	\$ 1,438,497.20	\$ 1,633,509.94	\$ (1,084,534.63)	\$ 11,476,897.96	\$ 1,201,527.59
Net Income From Operations:	\$ (362,091,26)	\$ 3,241,181.92	\$ 362,558.06	\$ (2,878,623.86)	\$ (98,148.33)	\$ (263,942.93)	\$ 1,187,035.81	\$ 2,054,146.11